

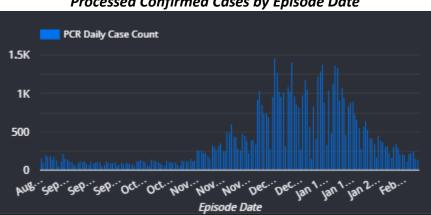
COVID-19 Additional Epidemiology Surveillance Update Fresno County, CA

Page 1 of 4

-All reported numbers are preliminary and subject to change -

Data below represents COVID-19 cases with a confirmed status in CaIREDIE. Confirmed cases only include lab reported PCR positives that have been reviewed by the FCDPH staff. Confirmed cases do not include cases diagnosed using Antigen testing. Please note that due to not all persons with the disease being tested (or tested using PCR) and unavoidable delays in the processing of positive labs, the below counts under-represent the true burden of the disease in our community.

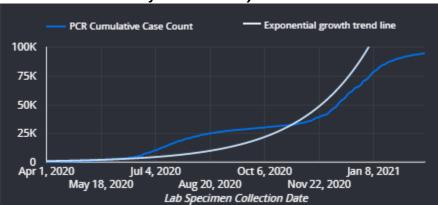
COVID-19 Confirmed Case Trends



Processed Confirmed Cases by Episode Date

Episode Date: Episode date is the earliest of the following dates: symptom onset date, diagnosis date, specimen collection date, test result date, date received, and date of death. It serves as the best approximation of the date of infection. However, due to delays in seeing a doctor from symptom onset, testing turn around time, test reporting, test processing, etc. episode date will always under-estimate the most recent burden of the disease. The decrease in the most recent days is most likely an artificial decrease and not a true representation of disease burden.

COVID-19 PCR Testing



Processed Confirmed Cases by Lab Collection Date

Lab Collection Date: Date the specimen for the PCR test was collected, only includes those cases with a positive result. Due to processing delays recent dates will be under-reported. Exponential Growth Trend: Further information on this at <u>Exponential-growth-what-it-is</u>

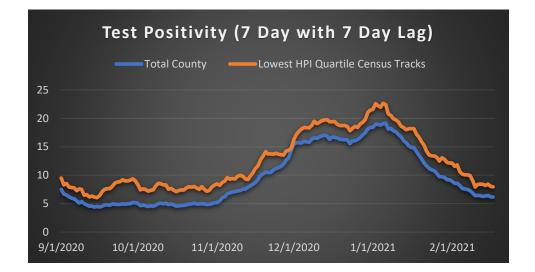




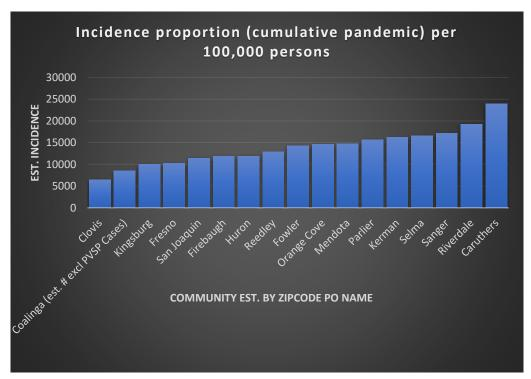
COVID-19

Additional Epidemiology Surveillance Update Fresno County, CA

Page 2 of 4



COVID-19 Spatial Trends



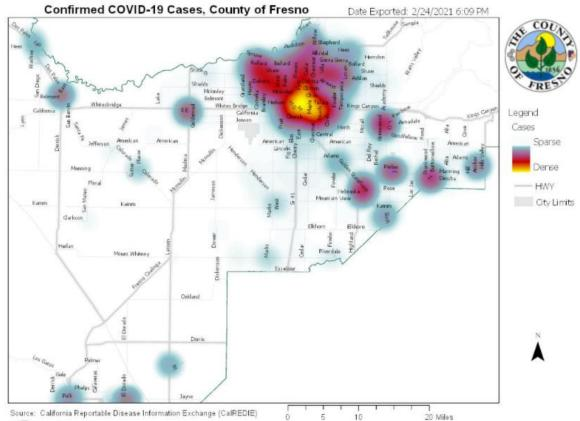





COVID-19 Additional Epidemiology Surveillance Update Fresno County, CA

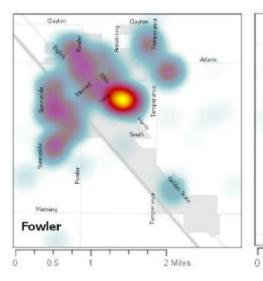
Page 3 of 4

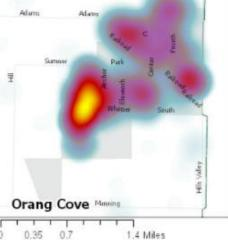
Heat Maps

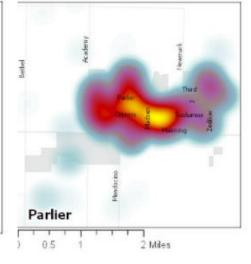


County of Fresno Department of Public Health Community Health Division. Epidemia









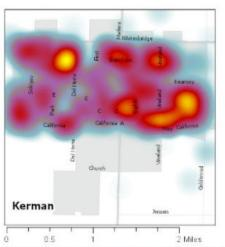




COVID-19

Additional Epidemiology Surveillance Update Fresno County, CA

Page 4 of 4





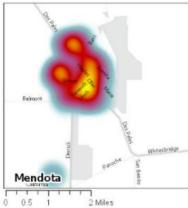
0 0.5 1 2 Miles

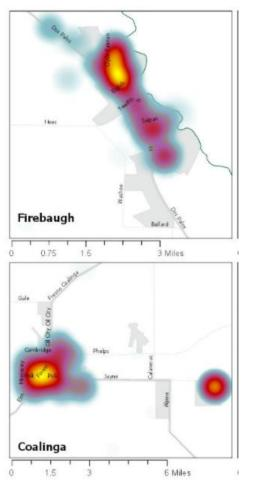


Sparse

Dense — HWY Gty Limits

Date Exported: 2/24/2021 9:32 PM







Department of Public Health | Epidemiology Program