

County of Fresno

DEPARTMENT OF PUBLIC WORKS AND PLANNING STEVEN E. WHITE, DIRECTOR

Planning Commission Staff Report Agenda Item No. 5 October 12, 2023

SUBJECT: Unclassified Conditional Use Permit No. 3766 and Initial Study No. 8405

Allow an unmanned freestanding 80-foot tall monopine style colocatable wireless telecommunications facility on a 10.28-acre parcel within the AE-20 (Exclusive Agricultural, 20-acre minimum parcel size) Zone District.

- LOCATION: The subject parcel is located on the south side of W. Belmont Ave., 700-feet west of N. Brawley Ave., approximately 0.52-miles east from the City of Fresno (APN: 326-110-09) (4141 W. Belmont Ave.) (Sup. Dist. 1).
- OWNER: Edward Morishima
- APPLICANT: Leesa Gendel, SAC Wireless
- STAFF CONTACT: Elliot Racusin, Planner (559) 600-4245

David Randall, Senior Planner (559) 600-4052

RECOMMENDATION:

- Adopt the Mitigated Negative Declaration prepared for the project based on Initial Study (IS) No. 8405; and
- Approve Unclassified Conditional Use Permit (UCUP) No. 3766 with recommended Findings and Conditions; and
- Direct the Secretary to prepare a Resolution documenting the Commission's action.

EXHIBITS:

- 1. Mitigation Monitoring, Conditions of Approval and Project Notes
- 2. Location Map
- 3. Existing Zoning Map
- 4. Existing Land Use Map
- 5. Site Plans/Floor Plans/Elevations
- 6. Applicant's Submitted Operational Statement and Response to Fresno County Wireless Communication Guidelines/Supplemental Information
- 7. Coverage Maps (current and proposed)
- 8. Summary of Initial Study No. 8405
- 9. Draft Mitigated Negative Declaration
- 10. Site Photos and Photo Simulation

SITE DEVELOPMENT AND OPERATIONAL INFORMATION:

Criteria	Existing	Proposed
General Plan Designation	Residential	No change
Zoning	AE-20 (Exclusive Agricultural, 20- acre minimum parcel size) Zone District	No change
Parcel Size	10.28-acres	No change
Project Site	Single-family residence with garage	No change
Structural Improvements	Single-family residence with garage	This proposal entails the establishment of a new wireless communications facility consisting of a 80- foot-tall wireless communication tower (monopine design), and an equipment cabinet within a 2,500 square-foot lease area to be enclosed by a six-foot-tall chain-link fence. The project does not include an on-site emergency back-up generator and will utilize battery backup power in case of emergencies.

Criteria	Existing	Proposed
Nearest Residence	300 feet west of the parcel	No Change
Surrounding Development	The project site is surrounded by single-family residences, light manufacturing facilities, and grazing land.	No Change
Operational Features	N/A	Operation of the project will occur 12 months a year, 7 days a week, 24 hours a day consistent with the continuous schedule of normal telephone company operations.
Employees	N/A	The facility is "unmanned" and will be visited on an "as needed" basis only. No more than two technicians will attend the facility. Their schedule will be on a 24-hour basis. No more than two service vehicles, being either a van or a small pickup truck will visit the facility.
Customers/Supplier	N/A	N/A
Traffic Trips	Residential traffic	One maintenance trip per month.
Lighting	Residential lighting	The only lighting at the site will be a shielded down tilt light with motion sensor & auto shut off timer installed at the door entrance to the shelter.
Hours of Operation	N/A	24 hours a day, seven days a week, year round.

EXISTING VIOLATION (Y/N) AND NATURE OF VIOLATION: N

ENVIRONMENTAL ANALYSIS:

An Initial Study was prepared for the project in accordance with the requirements of the California Environmental Quality Act (CEQA). Based on the Initial Study, staff has determined that a Mitigated Negative is appropriate. A summary of the initial Study is included as Exhibit 8.

PUBLIC NOTICE:

Notices were sent to 65 property owners within 1,320 feet of the subject parcel, exceeding the minimum notification requirements prescribed by the California Government Code and County Zoning Ordinance.

PUBLIC COMMENT:

No public comment was received as of the date of preparation of this report.

PROCEDURAL CONSIDERATIONS:

An Unclassified Conditional Use Permit may be approved only if the five Findings specified in the Fresno County Zoning Ordinance, Section 873-F are made by the Planning Commission. The decision of the Planning Commission on an Unclassified Conditional Use Permit Application is final, unless appealed to the Board of Supervisors within 15 days of the Commission's action.

BACKGROUND INFORMATION:

This proposal entails the establishment of a new wireless communications facility consisting of a 80-foot tall monopine wireless communication tower with related facilities on a 50 foot x 50 foot fenced site leased area of a 10.28-acre parcel. The project does not include an on-site emergency back-up generator and will utilize battery backup power in case of emergencies.

According to the Applicant, the proposed tower will allow for co-location options for future tenants. As such, the lease area reserves a 200 square-foot and 150-foot space for an equipment shelter for future wireless carriers who may co-locate on the tower.

The proposed tower site is located on the south side of W. Belmont Ave., 700-feet west of N. Brawley Ave., approximately 0.52-miles east from the City of Fresno. According to the Applicant's Operational Statement, the project area lacks capacity and new coverage.

Finding 1: That the site of the proposed use is adequate in size and shape to accommodate said use and all yards, spaces, walls and fences, parking, loading, landscaping, and other features required by this Division, to adjust said use with land and uses in the neighborhood.

	Current Standard:	Proposed Operation:	Is Standard Met (y/n)
Setbacks	Front Yard: 35 Feet	No Change	Y
	Side Yard: 20 Feet		
	Rear Yard: 20 Feet		
Parking	No Requirement	No Requirement	Y
Lot Coverage	No Requirement	No Requirement	Y

	Current Standard:	Proposed Operation:	Is Standard Met (y/n)
Space Between Buildings	6-feet	N/A	Y
Wall Requirements	6-feet maximum	Six-foot-tall chain-link fence surrounding the leased area.	Y

Reviewing Agency/Department Comments Regarding Site Adequacy:

Zoning Section of the Public Works and Planning Department: The subject proposal satisfies the building setback requirements of the AE-20 Zone District. Height limits will be controlled by the height of the structure and are not impeded by Fresno County's current zone standards.

Finding 1 Analysis:

The cell tower lies on the northern portion of the subject parcel, of which lies within satisfactory distance away from the front yard setback fronting Belmont Ave. The shape of the parcel does not create any burden or concerns from Staff. All development standards are met.

Recommended Conditions of Approval:

None.

Finding 1 Conclusion:

Finding 1 can be made based on the above analysis, staff finds that the proposed use is adequate in size and shape to accommodate the proposed use.

<u>Finding 2:</u> That the site for the proposed use relates to streets and highways adequate in width and pavement type to carry the quantity and kind of traffic generated by the proposed use.

		Existing Conditions	Proposed Operation	
Private Road	No	N/A	N/A	
Public Road Frontage	Yes	Belmont Avenue is a County maintained road classified as a local road with an existing 60 feet of road right-of-way and an ultimate right-of- way of 106 feet per the Fresno County General Plan.	No change	
Direct Access to Public Road	Yes	Belmont Avenue	No change	
Road ADT (Average Daily Traffic)		ADT is 4,100 VPD, and PCI is 86.6. Roadway is in good condition.	One trip per month by maintenance crew.	

		Existing Conditions	Proposed Operation
Road Classification		Local Road	No change
Road WidthTotal pavement width is 36.3 feet with paved shouldersNo change		No change	
Road Surface		Asphalt concrete paved	No change
Traffic Trips N/A		N/A	One trip per month by maintenance crew.
Traffic Impact Study (TIS) Prepared	No	N/A	Not required by the Design Division of the Fresno County Department of Public Works and Planning.
Road Improvements Required		N/A- Road is in good condition	Not required

Reviewing Agency/Department Comments Regarding Adequacy of Streets and Highways:

<u>Fresno County Roads Division:</u> An additional 23 feet of road right-of-way must be dedicated or irrevocably offered along the subject parcel to meet the ultimate right-of-way for Belmont Ave.

Finding 2 Analysis:

Belmont Ave currently has an existing 60 feet of road right-of-way and an ultimate right-of-way of 106' per the Fresno County General Plan. An additional 23 feet of road right-of-way must be dedicated or irrevocably offered along the subject parcel to meet the ultimate right-of-way for Belmont Ave. Any setbacks for new construction must be made with respect to the ultimate road right-of-way for Belmont Ave.

The project proposes no changes to the current site access.

The Development Engineering Section, Road Maintenance and Operations (RMO) Division, and Design Division of the Fresno County Department of Public Works and Planning expressed no concerns related to adequacy of road width and pavement type to carry the minimal traffic generated by the proposal, which amounts to one trip per month by a maintenance crew.

Recommended Conditions of Approval

- The applicant shall irrevocably offer an additional 23 feet of road right-of-way along the subject parcel to meet the ultimate right-of-way for Belmont Ave.
- Any setbacks for new construction must be made with respect to the ultimate road rightof-way for Belmont Ave.

• The first 100 feet of driveway shall be paved, or an approved surface as determined by Road Maintenance and Operations to prevent pebbles or debris onto the county right-of-way.

Finding 2 Conclusion:

Finding 2 can be made based on the above information and with adherence to the Conditions of Approval there will be negligible traffic created from this proposal. The affected street, W. Belmont Ave., will be adequate to accommodate the proposed use.

<u>Finding 3:</u> <u>That the proposed use will have no adverse effect on abutting property and</u> <u>surrounding neighborhood or the permitted use thereof.</u>

Surrounding Parcels:

	Size (acres):	Use:	Zoning:	Nearest Residence (from nearest property line):
North	0.68 4.17 2.42 2.42	Single Family Residential (et. al.)	RR (et. al.)	500-feet n/a 500-feet 500-feet
East	5.05	Light Manufacturing	M-1	N/A
South	1.84 1.77	Single Family Residential Single Family Residential	AE-20 AE-20	500-feet 500-feet
West	1.05 1.00 19.00	Single Family Residential Single Family Residential Agricultural	AE-20 AE-20 AE-20	455-feet 715-feet N/A

Reviewing Agency/Department Comments:

<u>Fresno County Fire Protection District:</u> Project/Development will be subject to the requirements of the current Fire Code and Building Code when a building permit or certificate of occupancy is sought.

No other comments specific to land use compatibility were expressed by reviewing Agencies or Departments.

Finding 3 Analysis:

The project site is in a mixed-use area consisting of a residential neighborhood, light manufacturing, and agricultural abutting W. Belmont Avenue to the north, single-family residences located adjacent.

Aesthetics is typically the concern associated with this type of use because of the substantial height of towers which are used to support communication antennas. The visibility of a tower is a function of its height, design, and its exposure to neighbors and the public. In the case of this application, the proposed tower will be 80 feet in height and will be a monopine design.

Recommended Conditions of Approval:

- Any proposed landscaping area over 500 square feet requires Landscape & Irrigation Plan review by the Site Plan Review (SPR) unit as mandated by the State, to ensure the Model Water Efficient Landscape Ordinance is met.
- The telecommunication tower in its entirety shall be constructed with muted earth tones to reduce any unsightly appearance.

Finding 3 Conclusion:

Finding 3 can be made based on the above information, and with adherence to Conditions of Approval, and mandatory Project Notes, staff believes that the proposal will not have significant adverse effects upon surrounding properties.

Finding 4: That the proposed development is consistent with the General Plan.

Relevant Policies:	Consistency/Considerations:
General Plan Policy PF-J.4: County shall require compliance with the Wireless Communication Guidelines for siting of communication towers in unincorporated areas of the County.	The Communication Guidelines indicate that the need to accommodate new communication technology must be balanced with the need to minimize the number of new tower structures, thus reducing the impacts towers can have on the surrounding community. The Applicant has provided a written response to the County Wireless Communication Guidelines which describes the basis for the site selection and need for a new tower site. Considering the information provided, the proposal is consistent with this Policy.

Reviewing Agency Comments:

Policy Planning Section of the Department of Public Works and Planning stated: The Policy Planning Unit has reviewed the proposed project and determined that there are no Williamson Act Program or General Plan issues with Unclassified CUP Application No. 3766.

Finding 4 Analysis:

As noted above, the County General Plan allows for the proposed use in areas designated Rural Residential, provided that the use substantially adheres to the wireless Communications Guidelines. The Applicant has provided a written response and related information to the County Wireless Communication Guidelines which describes the basis of site selection and Applicant's inability to co-locate the proposed wireless facilities.

The Wireless Communication Guidelines also state that applicants for new tower sites should include provisions in their land lease agreements that reserve co-location opportunities. According to the Applicant's response to the Fresno County Wireless Communication Guidelines, the proposed tower is designed to accommodate additional carriers with the option to install ground equipment. A Condition of Approval would require that prior to the issuance of building permits, the Applicant shall provide a copy of the lease agreement demonstrating that the co-location requirement can be met. This requirement shall be satisfied prior to the issuance

of Building Permits.

Recommended Conditions of Approval:

None

Finding 4 Conclusion:

Finding 4 can be made based on the applicant complying with General Plan Policy PF-J.4 Wireless Communications Guidelines for siting of communication towers in unincorporated areas of the County.

<u>Finding 5:</u> <u>That the conditions stated in the resolution are deemed necessary to</u> protect the public health, safety, and general welfare.

Finding 5 Analysis:

The proposed conditions of approval were developed based on studies and consultation with specifically qualified staff, consultants, and outside agencies. They were developed to address the specific impacts of the proposed project and were designed to address the public health, safety, and welfare. Additional comments and projects notes have been included to assist in identifying existing non-discretionary regulations that also apply to the project. The Applicant has signed an acknowledgment agreeing to the proposed mitigation measures and has not advised staff of any specific objection to the proposed conditions of approval.

Finding 5 Conclusion:

Finding 5 can be made based on the above information, the proposed mitigation measures and conditions of approval are necessary to protect the public health, safety, and general welfare.

SUMMARY CONCLUSION:

The Findings for granting the Application can be made based on the factors cited in the analysis, in conjunction with the recommended Conditions of Approval and Project Notes regarding mandatory requirements. Staff therefore recommends approval of Classified Conditional Use Permit Application No. 3766, subject to the recommended Conditions of Approval.

PLANNING COMMISSION MOTIONS:

Recommended Motion (Approval Action)

- Move to adopt the Mitigated Negative Declaration prepared for Initial Study No. 8405 ; and
- Move to determine the required Findings can be made and move to approve Unclassified Conditional Use Permit No. 3766, subject to the Conditions of Approval and Project Notes attached as Exhibit 1; and
- Direct the Secretary to prepare a Resolution documenting the Commission's action.

Alternative Motion (Denial Action)

- Move to determine that the required Findings cannot be made (state basis for not making the Findings) and move to deny Unclassified Conditional Use Permit No. 3766; and
- Direct the Secretary to prepare a Resolution documenting the Commission's action.

Mitigation Measures, recommended Conditions of Approval and Project Notes:

All documents presented and operation of the proposed cellular tower shall not cause a negative impact towards surrounding property owners. All ground equipment shall be screened from view with the first 100 feet of driveway paved as approved by Road Maintenance and Operations to prevent excess dust. An irrevocable offer dedication consisting of an additional 23 feet of road right-of-way along the subject parcel to meet the ultimate right-of-way for Belmont Ave shall be required.

ER:jp G:\4360Devs&PIn\PROJSEC\PROJDOCS\CUP\3700-3799\3766\Staff Report\CUP 3766 Staff Report.docx

EXHIBIT 1

Mitigation Monitoring and Reporting Program Initial Study No. 8405 and Unclassified Conditional Use Permit No. 3766 (Including Conditions of Approval and Project Notes)

		Mitigation Measures			
Mitigation Measure Nos.	Impact	Mitigation Measure Language	Implementation Responsibility	Monitoring Responsibility	Time Span
1.	Aesthetics	Ground equipment for the telecommunication tower shall be screened from view behind slatted fencing utilizing a non-reflective or earth-tone color and shall be located, designed, and landscaped to reasonably minimize their visual impact on the surrounding area.	Applicant	Applicant/Fresno County Department of Public Works and Planning (PW&P)	As long as the project lasts
2.	Aesthetics	All outdoor lighting shall be hooded and directed so as not to shine toward adjacent properties and public streets.	Applicant	Applicant/PW&P	As long as the project lasts
3.	Cultural Resources	In the event that cultural resources are unearthed during ground-disturbing activities, all work shall be halted in the area of the find. An Archeologist shall be called to evaluate the findings and make any necessary mitigation recommendations. If human remains are unearthed during ground-disturbing activities, no further disturbance is to occur until the Fresno County Sheriff- Coroner has made the necessary findings as to origin and disposition. All normal evidence procedures should be followed by photos, reports, video, etc. If such remains are determined to be Native American, the Sheriff-Coroner must notify the Native American Commission within 24 hours.	Applicant	Applicant/PW&P	As long as the project lasts
		Conditions of Approval			
1.	Development of the property shall be substantial conformity with the Site Plan, Elevations, and Operational Statement approved by the Planning Commission.				
2.	The approval shall expire in the event the use of the tower ceases for a period in excess of two years. At such time, the tower and related facilities shall be removed, and the lease area shall be restored as nearly as practical to its original				

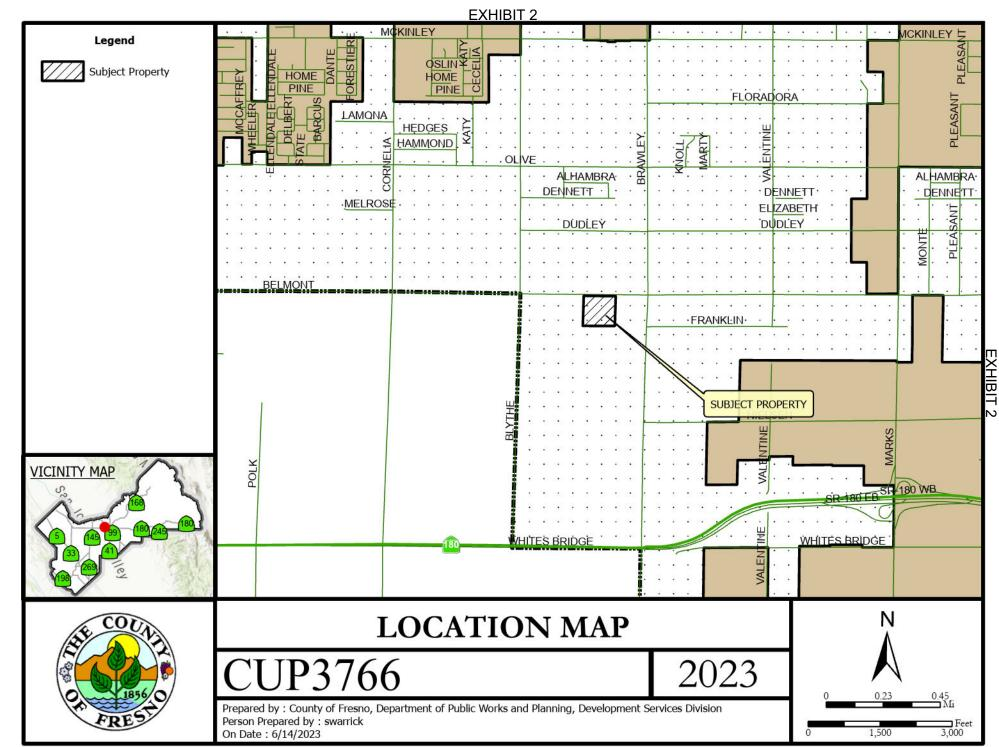
	condition. This stipulation shall be recorded as a Covenant running with the land. Note: This Department will prepare the Covenant upon receipt of the standard processing fee, which is currently \$243.50.
3.	The first 100 feet of driveway shall be paved, or an approved surface as determined by Road Maintenance and Operations to prevent pebbles or debris onto the county right-of-way.
4.	Any proposed landscaping area over 500 square feet requires Landscape & Irrigation Plan review by the Site Plan Review (SPR) unit as mandated by the State, to ensure the Model Water Efficient Landscape Ordinance is met.
5.	The telecommunication tower in its entirety shall be constructed with muted earth tones to reduce any unsightly appearance.
6.	The applicant shall irrevocably offer an additional 23 feet of road right-of-way along the subject parcel to meet the ultimate right-of-way for Belmont Ave.
	Any setbacks for new construction must be made with respect to the ultimate road right-of-way for Belmont Ave.

*MITIGATION MEASURE – Measure specifically applied to the project to mitigate potential adverse environmental effects identified in the environmental document. Conditions of Approval reference recommended Conditions for the project.

	Notes				
The following N	lotes reference mandatory requirements of Fresno County or other Agencies and are provided as information to the project Applicant.				
1.	This Use Permit will become void unless there has been substantial development within two years of the effective date of approval.				
2.	Plans, permits and inspections shall be required for all proposed improvements on the property, including fences/gate entrances exceeding six feet in height. Contact the Building and Safety Section of the Development Services Division at (559) 600-4540 for information.				
3.	Wind load calculations and footing designed by a registered civil engineer shall be submitted to the Building and Safety Section of the Fresno County Department of Public Works and Planning before permits are issued.				
4.	 To address health impacts resulting from the project, the Fresno County Department of Public Health, Environmental Health Division requires the following: Facilities proposing to use and/or store hazardous materials and/or hazardous wastes shall meet the requirements set forth in the California Health and Safety Code (HSC), Division 20, Chapter 6.95, and the California Code of Regulations (CCR), Title 22, Division 4.5. Any business that handles a hazardous material or hazardous waste may be required to submit a Hazardous Materials Business Plan pursuant to the HSC, Division 20, Chapter 6.95. 				

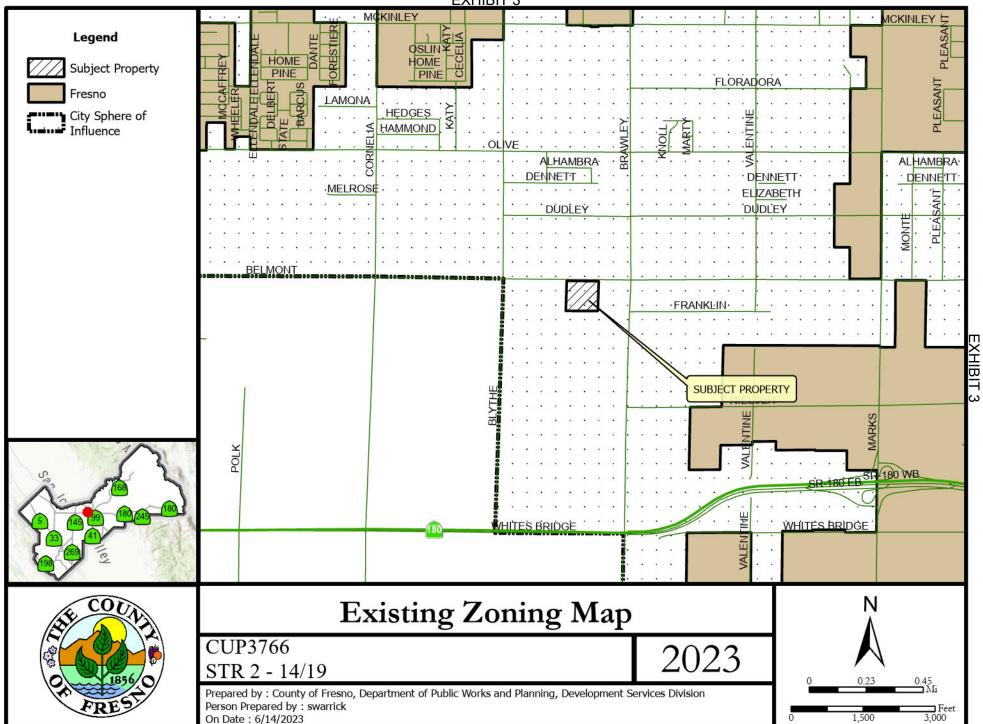
	Notes
	 All hazardous waste shall be handled in accordance with requirements set forth in the California Code of Regulations (CCR), Title 22, Division 4.5.
5.	 Development Engineering Section of the Development Services and Capital Projects Division: Refer to Road Maintenance & Operations Division, Road Operations for comments on Belmont Ave.
	 According to FEMA FIRM panel 2105H, the subject property is found to be under shaded Flood Zone X. The shaded flood zone x refers to areas of 0.2% annual chance flood, areas of 1% annual chance flood with average depths of less than 1 foot or with drainage areas less than 1 square mile, and areas protected by levees from 1% annual chance flood. For property within flood zone shaded x, any future building pad must be elevated above the existing ground to at least a minimum of twelve inches (12") and/or the finish floor elevation must be elevated above the crown of the adjacent street. Furthermore, any proposed associated electrical equipment/electrical system components (e.g., service panels, meters, switches, outlets, electrical wiring, walk-in equipment cabinets, generators, bottom of the lowest edge of the solar array, pool-associated motors and water heater, receptacles, junction boxes, inverter, transformers, etc.) in the shaded Flood Zone X must be elevated above the finish floor elevation. All future electrical wiring below the flood elevation shall be in a watertight conduit or approved direct burial cable. All sides of any future building shall be sloped 2% for a distance of 5 feet to provide positive drainage away from the building.
	 According to the U.S.G.S. Quad Map, Houghton Canal traverses the subject property. Any improvements constructed within or near a canal should be coordinated with the owners of the canal/appropriate agency.
	 According to the Wetlands Mapper of U.S. Fish and Wildlife Service, a nearby wetland may be present. For any future development on wetlands, U.S. Fish and Wildlife Service and other appropriate agencies should be consulted regarding any requirements they may have.
	 The project site is located within the Fresno Metropolitan Flood Control District (FMFCD) Drainage Zone and Boundary. FMFCD should be consulted regarding any requirements they may have.
	 Any existing or proposed access road turnaround should comply with 2019 California Fire Code Appendix D Fire Apparatus Access Roads.
	 The subject property is within the City of Fresno SOI (Sphere of Influence). The City of Fresno should be consulted regarding any requirements they may have.
	 The end of curbed/taper edge of any existing or proposed access driveway approach should be set back a minimum of 5 feet from the property line.
	 Any existing or proposed entrance gate should be set back a minimum of 20 feet from the road right-of-way line or the length of the longest truck entering the site and shall not swing outward.

	Notes
	If not already present, a 10-foot x 10-foot corner cut-off should be improved for sight distance purposes at any existing or proposed driveway accessing Belmont Avenue.
	Any work done within the County Road right-of-way to construct a new driveway or improve an existing driveway will require an Encroachment Permit from the Road Maintenance and Operations Division.
	A grading permit is required for any grading proposed with this application.
6.	The Applicant shall contact the San Joaquin Valley Air Pollution Control District's Small Business Assistance Office to identify District rules or regulations that may apply to this project or to obtain information about District permit requirements.
7.	The Applicant shall submit three sets of project drawings to the Fresno Fire Department for review and approval.
8.	The maximum number of antennas allowed on the tower shall be determined based on wind load calculations as approved by the Fresno County Department of Public Works and Planning.
ER:jp G:\4360Devs	&PIn\PROJSEC\PROJDOCS\CUP\3700-3799\3766\Staff Report\CUP 3766 MMRP (Ex 1).docx



Path: G:\4360Devs&Pln\GIS\Completed GIS Maps\Landuse\cup3766\cup3766.aprx





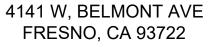
Path: G:\4360Devs&Pln\GIS\Completed GIS Maps\Landuse\cup3766\cup3766.aprx

EXHIBIT 4

	DUDLEY			
LEGEND:	· · · · · · · · · · · · · · · · · · ·	SF1		
RTT	SF1 SF1 SF1 SF1 V 1.4 1.92 1.93 1.67 SF1-	2.35		
Subject Property	AC. AC. AC. AC. 1.42 FC SF1	AC		
		SF2 AC. AC		
Ag Contract Land	FRESNO MET FLD CONT DIST	AC		
		SF2		
	FRESNO MET FLD CONT DIST V SF1 SF1 SF1 SF1 SF1	AC. SF1		
	SF1	CHU .5.19		
	AC. AFT SF1 1.97	1.9		
		AC SF.1 BELMONT		
	SF1 SF1 SF2 AP4 1.19 3.91 1.45 Acc SF1SF1			
	AC AC AC SFISE 1.05 SF1	SF1 SF1SF1		
		V SF1		
AP1 - APARTMENT	AC. AC. 5.05 AC.	5.5 1.16		
C - COMMERCIAL	SF1 SF1	AC: AC: FRANKLIN		
C# - COMMERCIAL	SF1 SF1 I.77 V 184 SF1AC SF2 SF1	1.08		
CHU - CHURCH	AC. 1:6 2.66 SF1	. АС. I I I		
CP# - OFFICE COMM./PROF	V SF2 AC. AC. AC. SF1 SF1 FC 3.9 SF1 SF2SF1 SF1	3.07 CP1 3.98		
FC - FIELD CROP	SF1 FC 3.9 SF1 SF2SF1 SF1 1.12 8.28 AC 1.13 SF3SF1	AC. 5.9%		
I - INDUSTRIAL		· · · · · · · · · · · · · · · · · · ·		
SF#- SINGLE FAMILY RESIDENCE		4 · · · · · · · · · · · · · · · · · · ·		
V - VACANT	• · · · · · · · · · · · · · · · · · · ·	AC.		
		SE1		
or State	63.59			
N 160 7	•••••• AC: •••••• (••••••			
180				
5 145 99 100 245				
33 41				
200 2		NIEL <u>SEN</u>		
V				
K COUN		Ν		
AT A LA	Existing Land Use Map	Ä		
	CUP3766 202			
1856 0		0 0.07 0.15 Mi		
FREST	Prepared by : County of Fresno, Department of Public Works and Planning, Development Services Division Person Prepared by : swarrick	Feet		
	On Date : 6/14/2023	0 500 1,000		
DUL CIARCOD ADI ICICIC				

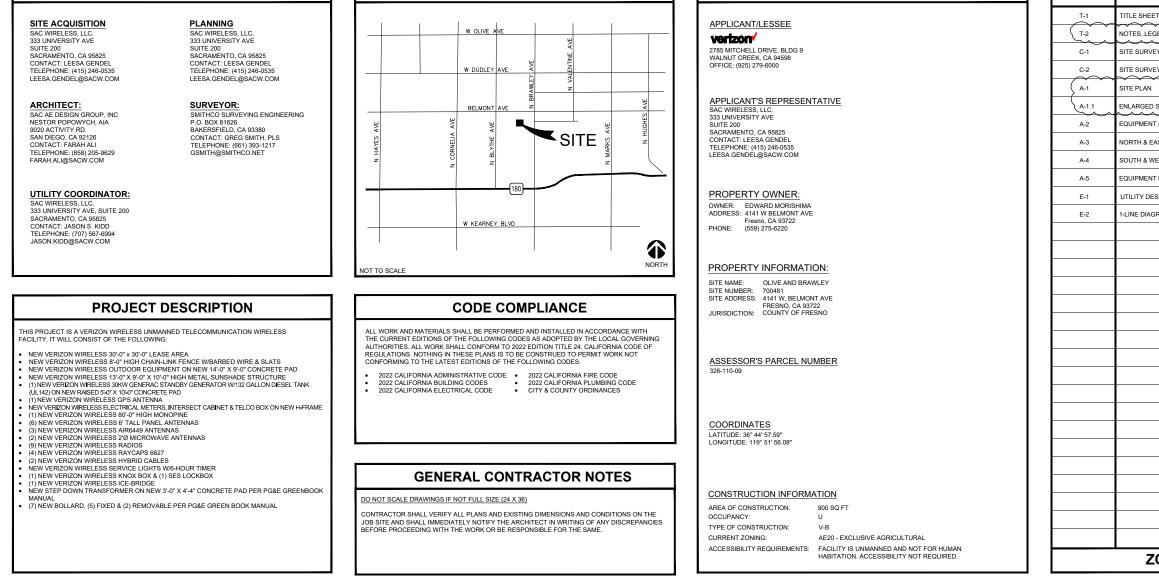
Path: G:\4360Devs&Pln\GIS\Completed GIS Maps\Landuse\cup3766\cup3766.aprx

verizon
OLIVE AND BRAWLEY
PROJECT ID 16673059
PSL # 700481



PROJECT SUMMARY

PROJECT TEAM



VICINITY MAP



SHEET

	II T-1 I
ONING DRAWINGS	
	TITLE SHEET
	SHEET TITLE:
	OLIVE AND BRAWLEY PI 16673059 PSL# 700481 ^{4141 W, BELMONT AVE FRESNO, CA 93722}
	SRA SRA 16(16(16(16(16(16(16(16(16(16(
	$\ \ge 40^{\circ} = 40^{\circ}$
	E ANI VLEY 70048 CANI 70048
	CUP 3766
RAM, PANEL SCHEDULE & UTILITY NOTES	
IGN	
ELEVATIONS	
ST ELEVATIONS	
ST ELEVATIONS	
& ANTENNAS LAYOUTS	
ite plan	2785 WA
~~~~ <u>\</u>	
ABBREVIATIONS & SPECIAL INSPECTIONS	
	<b>COLLACION</b> 2785 MITCHELL DRIVE, BLDG 9 WALNUT CREEK, CA 94598
DESCRIPTION	, A 94
DESCRIPTION	298 DG
	<b>— •</b>
vhat's below. REQUIRES MIN OF 2 Working Bays Nottice BeFore you dig. BeFore you excavate	
www.usanorth811.org CALIFORNIA STATUTE	
CENTRAL, CALIFORNIA (NORTH & CENTRAL), CALI USA NORTH 811 TOLL FREE: 1-800-227-2600 OR	ANY USE OR DISCLOSURE OTHER THAN AS IT RELATES TO VERIZON WIRELESS IS STRICTLY PROHIBITED
TO OBTAIN LOCATION OF PARTICIPANTS UNDERGROUND FACILITIES BEFORE YOU DIG IN CALIFORNIA (NORTH &	DRAWINGS IS PROPRIETARY & CONFIDENTIAL TO VERIZON WIRELESS
	PROPRIETARY INFORMATION THE INFORMATION CONTAINED IN THIS SET OF
	www.sacw.com 619.736.3766
	9020 ACTIVITY RD. SAN DIEGO, CA 92126
	A Nokia company
	50
	4 07/14/2023 CITY COMMENTS LD
	2         02/08/2023         REVISED 100% ZONING         FA           3         05/08/2023         REVISED 100% ZONING         FA
	0 12/06/2022 90% ZONING GB 1 12/14/2022 100% ZONING FA
	ISSUE STATUS

#### GENERAL FIRE NOTES:

- 1. BUILDINGS UNDERGOING CONSTRUCTION, ALTERATION, OR DEMOLITION SHALL BE IN ACCORDANCE WITH 2022 CFC SCHAPTER 33.
- ADDRESS SHALL BE PROVIDED FOR ALL EXISTING & EXISTING BUILDINGS IN A POSITION AS TO BE PLAINLY VISIBLE & LEGIBLE FROM THE STREET OR ROAD FRONTING THE PROPERTY. [2022 CFC SECTION 505.1]
- 3. DECORATIVE MATERIALS SHALL BE MAINTAINED IN A FLAME-RETARDANT CONDITION. [2022 CFC SECTION 807.1]

#### STORM WATER QUALITY NOTES

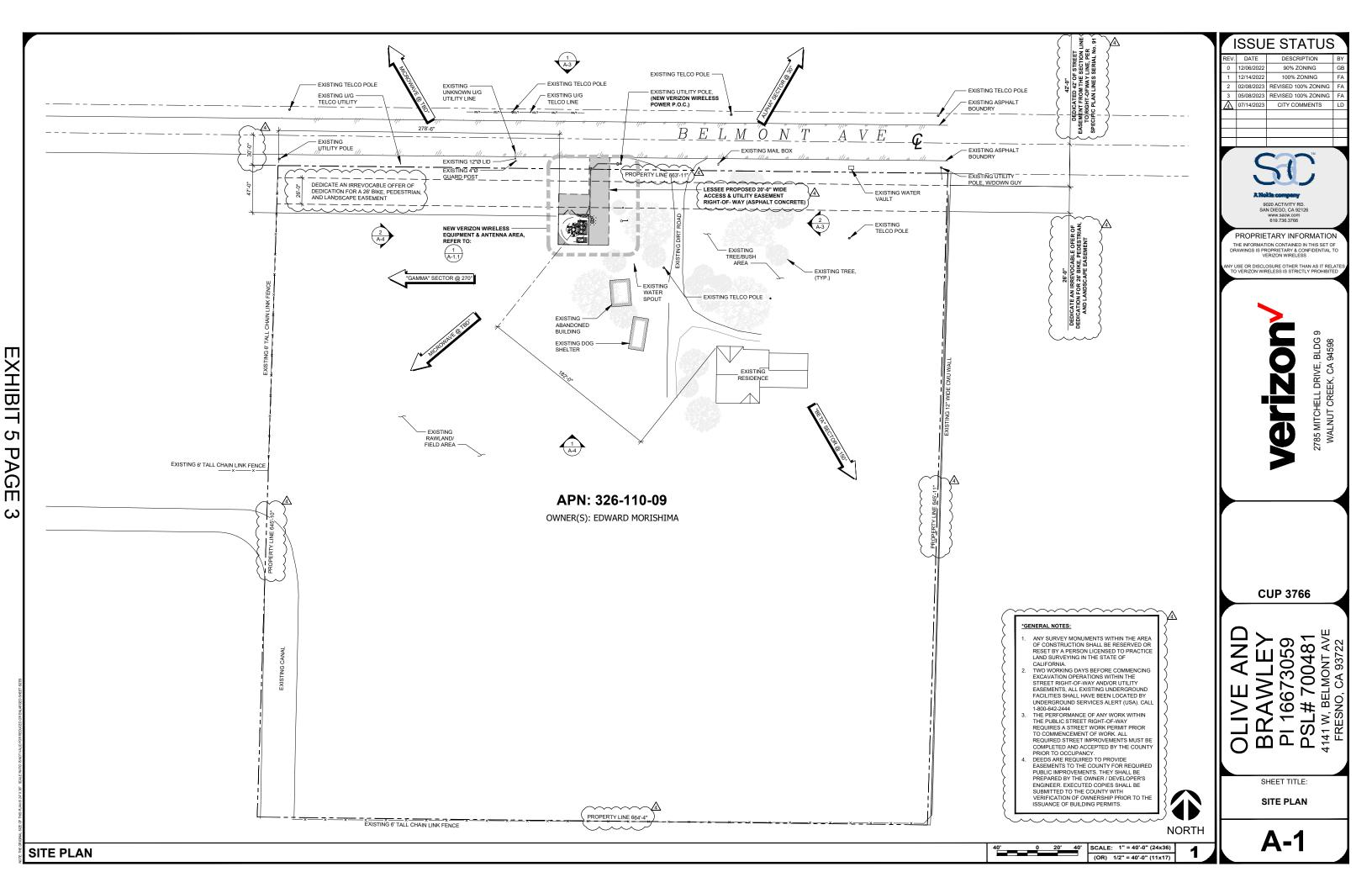
- NOTES 1-5 BELOW REPRESENT KEY MINIMU
- SUFFICIENT BMP'S MUST BE INSTALLED FROM BEING TRACKED INTO THE ADJAC TO CONSTRUCTION VEHICLES OR ANY C RESPONSIBLE FOR CLEANING ANY SUCH WORK DAY OR AFTER A STORM EVENT T BMP'S.
- A CONCRETE WASHOUT SHALL BE PRO OF ANY CONCRETE IMPROVEMENTS THE
- L DEV
- OR DIS SEDIN
- TION

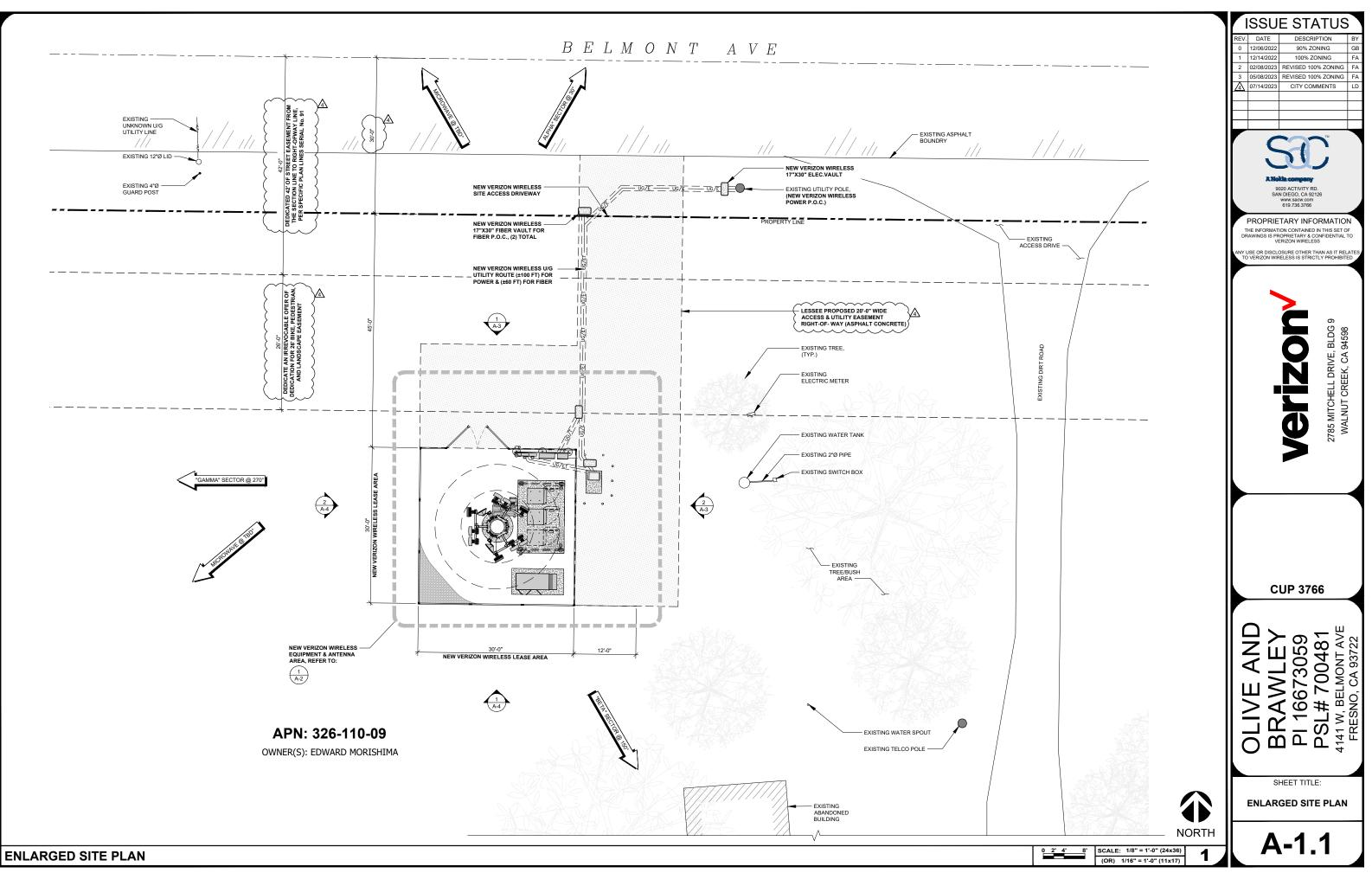
### ASO CRE ΤН VEL OUT OF NOOD TING CING CHA DUGH DD FE

ABBREVIATION	DEFINITION	ABBREVIATION	DEFINITION
A.B.	ANCHOR BOLT	FAB.	FABRICATION(OR)
ABV.	ABOVE	F.F.	FINISH FLOOR
CCA	ANTENNA CABLE COVER ASSEMBLY	F.G.	FINISH GRADE
DD'L	ADDITIONAL	FIN	FINISH(ED)
	ABOVE FINISHED FLOOR	FLR.	FLOOR
.F.G.	ABOVE FINISHED GRADE	FDN.	FOUNDATION
LUM	ALUMINUM	F.O.C.	FACE OF CONCRETE
ALT.	ALTERNATE	F.O.M.	FACE OF MASONRY
NT.	ANTENNA	F.O.S.	FACE OF STUD
PPRX	APPROXIMATE(LY)	F.O.W.	FACE OF WALL
RCH.	ARCHITECT(URAL)	F.S.	FINISH SURFACE
WG.	AMERICAN WIRE GAUGE	FT.(')	FOOT(FEET)
BLDG.	BUILDING	FTG.	FOOTING
SLK.	BLOCK	G.	GROWTH (CABINET)
SLKG.	BLOCKING	GA.	GAUGE
SM.	BEAM	GL	GALVANIZE(D)
3.N.	BOUNDARY NAILING	G.F.I.	GROUND FAULT CIRCUIT INTERRUP
BTCW.	BARE TINNED COPPER WIRE	GLB.(GLU-LAM)	GLUE LAMINATED BEAM
O.F.	BOTTOM OF FOOTING	GPS	GLOBAL POSITIONING SYSTEM
/U	BACK-UP CABINET	GRND.	GROUND
AB	CABINET	HDR.	HEADER
ANT.	CANTILEVER(ED)	HGR.	HANGER
J.P.	CAST IN PLACE	HT.	HEIGHT
21.F. 2LG.	CEILING	ICGB.	ISOLATED COPPER GROUND BUS
LG. LR.	CLEAR	IN.(")	INCH(ES)
OL.	COLUMN	INT.	INTERIOR
ONC.	CONCRETE	LB.(#)	POUND(S)
ONC. ONN.	CONNECTION(OR)	LB.(#) L.B.	LAG BOLTS
ONST.	CONSTRUCTION	L.B. L.F.	LINEAR FEET (FOOT)
ONT.	CONTINUOUS	L.F.	
d	PENNY (NAILS)	MAS.	LONG(ITUDINAL) MASONRY
BL.	DOUBLE	MAS. MAX.	MASUNKY
EPT.	DEPARTMENT	MAA. M.B.	MACHINE BOLT
	DOUGLAS FIR	M.B. MECH.	MECHANICAL
IA.	DIAMETER	MECH. MFR.	
IAG.	DIAGONAL	MFR. MIN	MANUFACTURER
IM.	DIMENSION	MIN. MISC.	MINIMUM MISCELLANEOUS
WG	DRAWING(S)		MISCELLANEOUS
WL.	DOWEL(S)	MTL.	NEW
A.	EACH	(N) NO.(#)	NUMBER
A.	ELEVATION	N.T.S.	
LEC.	ELECTRICAL	0.C.	NOT TO SCALE ON CENTER
ELEC. ELEV.	ELEVATOR	O.C. OPNG.	OPENING
MT.	ELECTRICAL METALLIC TUBING	P/C	PRECAST CONCRETE
I.N.	EDGE NAIL	PCS	PERSONAL COMMUNICATION SERV
ENG.	ENGINEER	PLY.	PLYWOOD
Q.	EQUAL	P.O.C.	POINT OF CONNECTION
XP.	EXPANSION	PPC	POWER PROTECTION CABINET
EXST.(E)	EXISTING	PRC	PRIMARY RADIO CABINET
EXT.	EXTERIOR	P.S.F.	POUNDS PER SQUARE FOOT

		<ol> <li>PORTABLE FIRE EXTINGUISHERS: AT LEAST ONE FIRE EXTINGUISHER WITH A MINIMUM RATING OF 2-A-10B:C SHALL BE PROVIDED WITHIN 75 FEET MAXIMUM TRAVEL DISTANCE FOR EACH 6,000 SQUARE FEET OR PORTION THEREOF ON EACH FLOOR. [2022 CFC SECTION 906.1.1 &amp; SECTION 906.3.1)]</li> </ol>			<ol> <li>A CONCRET LE WASHOUT SHALL BE PROVIDI OF ANY CONCRETE IMPROVEMENTS THAT,</li> <li>ALL EROSION/SEDIMENT CONTROL DEVICE</li> <li>ALL SLOPES THAT ARE CREATED OR DISTU PROTECTED AGAINST EROSION &amp; SEDIMEN</li> <li>THE STORAGE OF ALL CONSTRUCTION MAT POTENTIAL RELEASE OF POLLUTANTS INTO</li> </ol>	
		NOTES				
		Image: Second secon		<ul> <li>PROPERTY/LEASE LINE</li> <li>CENTERLINE</li> <li>MATCH LINE</li> <li>WORK POINT</li> <li>GROUND CONDUCTOR</li> <li>GRID REFERENCE</li> <li>DETAIL REFERENCE</li> <li>ELEVATION REFERENCE</li> <li>SECTION REFERENCE</li> <li>WOOD CONT.</li> <li>WOOD BLOCKING</li> </ul>	(E) MASONR         CONCRETE         EARTH         GRAVEL         GRAVEL         GROUT OR F         PLYWOOD         SAND         STEEL	
		LEGEND				
		ABBREVIATION         DEFINITION           AB         ANCHOR BOLT           ABV,         ABOVE           ACCA         ANCHOR BOLT           ACCA         ADDITIONAL           AFF.         ADOVE FINISHED           AFF.         ABOVE FINISHED           ALUM.         ALUMINUM           ALT.         ALTRINNA           ANT.         ANTERNNA           APPRX.         APPROXIMATE(1)           ARCH.         ACCINIC           BLDG.         BUILINIG           BLK.         BLOCK           BLK.         BLOCK           BLK.         BLOCK           BLN.         BOUNDARY NAILI           BTOW         BARE TINNED CO           B.O.F.         BOTMO OF FOO           B.N.         BOUNDARY NAILI           BCOLG.         COLING           CAST.         CABINET           CAMT.         CANTILEVER(ED)           C.I.P.         CASINET           CONN.         COLUMN           CONC.         CONCRETE           CONT.         CONTINUCOUS           d         PENT.           DEPT.         DEPARTIMENG(S)           DMG.	GRADE () GAUGE NG IPPER WIRE TING T	ABBREVIATION FAB F E F C F C F C F C F C F C F C F C	DEFINITION FABRICATION(OR) FINISH FLOOR FINISH GRADE FINISH GRADE FINISH GRADE FOUNDATION FOUNDATION FOUNDATION FACE OF MASONRY FACE OF MALD FACE OF WALL FINISH SURFACE FOOT(FEET) FOOTINE GAUGE GALVANIZE(D) GROWND FAULT CIRCUIT INTERRUI GLUE LAMINATED BEAM GLOBAL POSITIONING SYSTEM GROUND FAULT CIRCUIT INTERRUI GLUE LAMINATED BEAM GLOBAL POSITIONING SYSTEM GROUND FAULT CIRCUIT INTERRUI GLOBAL POSITIONING SYSTEM GROUND FAULT CIRCUIT INTERIOR POUND(S) LAG BOLTS LINEAR FEET (FOOT) LONG(ITUDINAL) MAZIMUM MAZIMUM MAZIMUM MAZIMUM MAZIMUM MAZIMUM MAZIMUM MAZIMUM MAZIMUM MAZIMUM MAZIMUM MAZIMUM MAZIMUM MAZIMUM MAZIMUM MAZIMUM MAZIMUM MAZIMUM MAZIMUM MAZIMUM MAZIMUM MAZIMUM MAZIMUM MAZIMUM MAZIMUM MAZIMUM MAZIMUM MAZIMUM MAZIMUM MAZIMUM MAZIMUM MAZIMUM MAZIMUM MAZIMUM MAZIMUM MAZIMUM MAZIMUM MAZIMUM MAZIMUM MAZIMUM MAZIMUM MAZIMUM MAZIMUM MAZIMUM MAZIMUM MAZIMUM MAZIMUM MAZIMUM MAZIMUM MAZIMUM MAZIMUM MAZIMUM MAZIMUM MAZIMUM MAZIMUM MAZIMUM MAZIMUM MAZIMUM MAZIMUM MAZIMUM MAZIMUM MAZIMUM MAZIMUM MAZIMUM MAZIMUM MAZIMUM MAZIMUM MAZIMUM MAZIMUM MAZIMUM MAZIMUM MAZIMUM MAZIMUM MAZIMUM MAZIMUM MAZIMUM MAZIMUM MAZIMUM MAZIMUM MAZIMUM MAZIMUM MAZIMUM MAZIMUM MAZIMUM MAZIMUM MAZIMUM MAZIMUM MAZIMUM MAZIMUM MAZIMUM MAZIMUM MAZIMUM MAZIMUM MAZIMUM MAZIMUM MAZIMUM MAZIMUM MAZIMUM MAZIMUM MAZIMUM MAZIMUM MAZIMUM MAZIMUM MAZIMUM MAZIMUM MAZIMUM MAZIMUM MAZIMUM MAZIMUM MAZIMUM MAZIMUM MAZIMUM MAZIMUM MAZIMUM MAZIMUM MAZIMUM MAZIMUM MAZIMUM MAZIMUM MAZIMUM MAZIMUM MAZIMUM MAZIMUM MAZIMUM MAZIMUM MAZIMUM MAZIMUM MAZIMUM MAZIMUM MAZIMUM MAZIMUM MAZIMUM MAZIMUM MAZIMUM MAZIMUM MAZIMUM MAZIMUM MAZIMUM MAZIMUM MAZIMUM MAZIMUM MAZIMUM MAZIMUM MAZIMUM MAZIMUM MAZIMUM MAZIMUM MAZIMUM MAZIMUM MAZIMUM MAZIMUM MAZIMUM MAZIMUM MAZIMUM MAZIMUM MAZIMUM MAZIMUM MAZIMUM MAZIMUM MAZIMUM MAZIMUM MAZIMUM MAZIMUM MAZIMUM MAZIMUM MAZIMUM MAZIMUM MAZIMUM MAZIM	
NOT USED	1	ABBREVIATIONS				

						SSH	F ST	ATUS	
DTES CONSTRUCTION BMP'S:					REV.	DATE			BY
MINIMUM REQUIREMENTS FOR CONSTRUCTION			N BMP'S		0	12/06/2022		ZONING	GB FA
FALLED TO PREVENT SILT, MUD OR OTHER CONS ADJACENT STREET(S) OR STORM WATER CONV				2	02/08/2023		00% ZONING	FA	
R ANY OTHER CONSTRUCTION ACTIVITY. THE CONSTRUCTION ACTIVITY. THE CONSTRUCTION ACTIVITY. THE CONSTRUCT A SUCH THAT CAUSES A BREECH IN THE INSTALLY			CONTRACTOR SHALL BE AT THE END OF EACH		3	05/08/2023		00% ZONING	FA LD
EVENT THAT CAU	JSES A BREE	CH IN THE INSTAL	LED CONSTRUCTION						
		TS WHICH PROP INTO PLACE ON	OSE THE CONSTRUCTION THE SITE.	ло					
OL DEVICES SHA	LL BE MAINTA	AINED IN WORKIN	IG ORDER AT ALL TIMES	S.					
OR DISTURBED		JCTION ACTIVITY	MUST BE		ľ				
			OTECTED AGAINST ANY					)	
ANTS INTO THE	ENVIRONMEN	11.				ANG	ida compan	r	
						9 SA	020 ACTIVITY N DIEGO, CA 9 www.sacw.cor	2126	
				2			619.736.3766	5	
								ORMATIO	
MASONRY					DR	AWINGS IS PR	ROPRIETARY & ERIZON WIREL	CONFIDENTIAL	то
MASONRY		—— E ——	<ul> <li>ELECTRICAL COND (POWER)</li> </ul>	UIT	ANY L TC	JSE OR DISCL VERIZON WIF	OSURE OTHER RELESS IS STR	THAN AS IT REL	ATES ED
NCRETE		—— ОН/Е —	<ul> <li>OVERHEAD ELECTE (POWER)</li> </ul>	RICAL					
RTH		UG/E	- UNDERGROUND EL	ECTRICAL	[				
AVEL			(POWER)						
	-	— T	— TELEPHONE COND	UIT				6	
OUT OR PLASTE	ĸ		— OVERHEAD TELCO					_DG	8
YWOOD		UG∕T	— UNDERGROUND TE	LCO			0	2785 MITCHELL DRIVE, BLDG WAI NITCRFEK CA 94598	5
ND		— Е/Т —	ELECTRICAL / TELC	O CONDUIT			N	NIN VIN	
EEL		—— ОН/ЕТ —	(POWER & FIBER) — OVERHEAD POWEF	R & TELCO		-		LL D RFF	ļ
		UG/ET		OWER & TELCO					5
ISTING CHAIN-LIN NCING	NK							MITO	
W CHAIN-LINK FE	ENCING	cc	- COAXIAL CABLE					785 I WA	
OUGHT IRON FE	INCING	—— F ——	- FIBER / HYBRID					2	
OOD FENCING			- NEW UTILITY EASE	MENT					
					L				
				3					
					ľ				
	ABBREV	IATION	DEFINITION						
	P.S.I. P.T.		POUNDS PER SQ PRESSURE TREA						
	PWR. QTY.		POWER (CABINET QUANTITY	F)					
	RAD.(R) REF. REINF.		RADIUS REFERENCE REINFORCEMENT						
	REQ'D. RGS. SCH.		REQUIRED RIGID GALVANIZE SCHEDULE			C	UP 37	66	
	SHT. SIM. SPEC.		SHEET SIMILAR SPECIFICATION(S	3)					
	SQ. S.S.		SQUARE STAINLESS STEE		1	<b>ר</b>		111	
INTERRUPTER	STD. STL. STRUC.		STANDARD STEEL STRUCTURAL			╡〉	- o	<b>18</b>	22
STEM	TEMP. THK. T.N.		TEMPORARY THICK(NESS) TOE NAIL		∡	Śμ	JS	4 ≓	37.
	T.O.A. T.O.C.		TOP OF ANTENN/ TOP OF CURB		<	۲ <u>-</u>	<u>ч</u> Ж	700481 ELMONT AVI	CA 93722
ND BUS	T.O.F. T.O.P. T.O.S.		TOP OF FOUNDA TOP OF PLATE (P TOP OF STEEL		1	⊔ <	× 6	N M	0 V
	T.O.W. TYP. U.G.		TOP OF WALL TYPICAL UNDER GROUND		5	52	- 00 - 00	# ^E	g
	U.L. U.N.O.		UNDERWRITERS UNLESS NOTED (	LABORATORY	=		<b>→</b> <i>&lt;</i>	`≦ يُ	ESN
	V.I.F. W W/		VERIFY IN FIELD WIDE(WIDTH) WITH					$\delta^{4}$	FRI
	WD. W.P. WT.		WOOD WEATHERPROOF WEIGHT	-		ں ر		<b>H</b> 4	
	€ ₽		CENTERLINE PLATE						
					$\sim$		REEVIN	)	
ION SERVICES					$\geq$		TES, LEO REVIATI		)
					$\langle \cdot \rangle$			ECTION	6
BINET					$\langle$	_	_		)
					{	•	Τ-2	2	j,
				4		<u></u>	<u> </u>		4

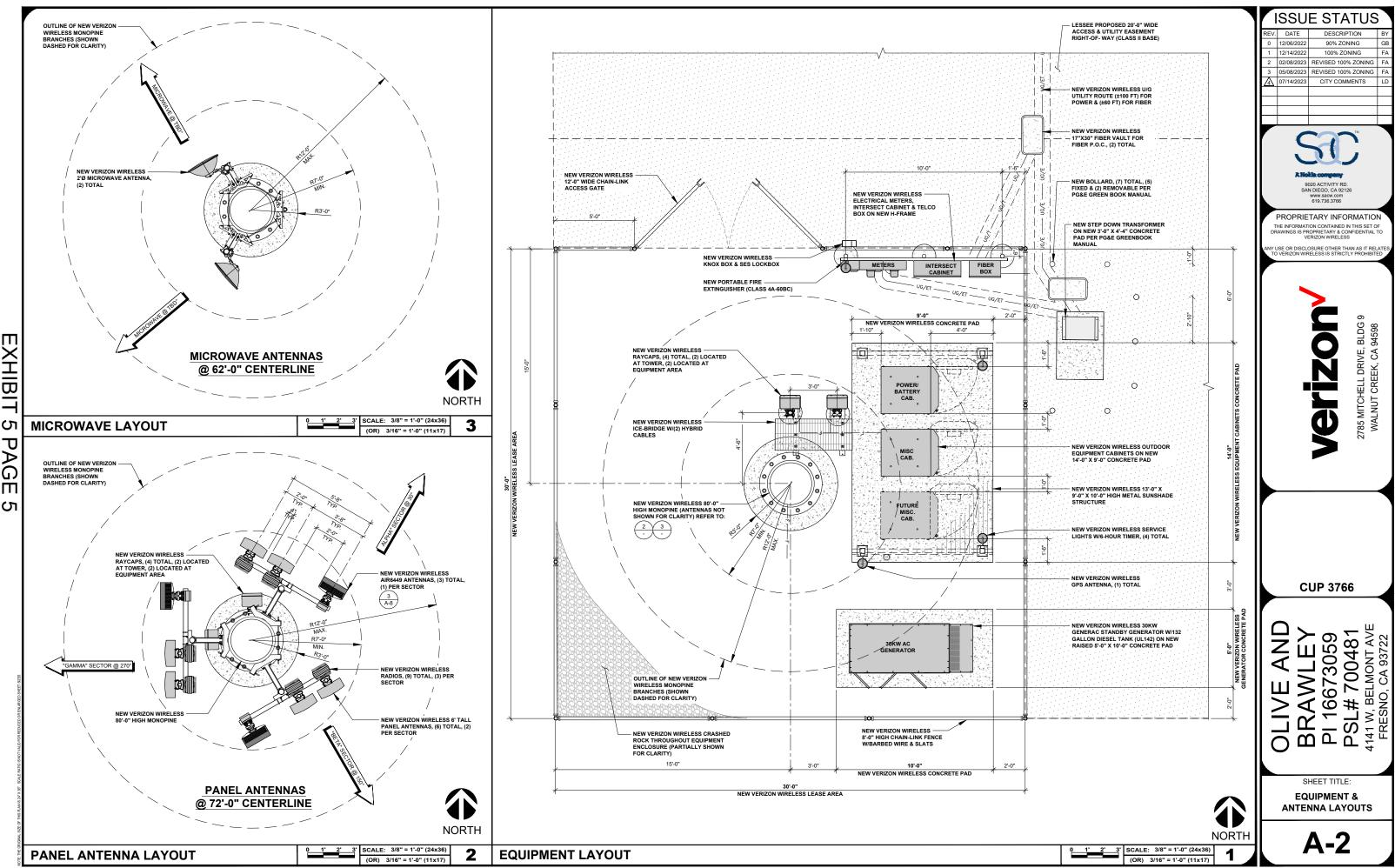




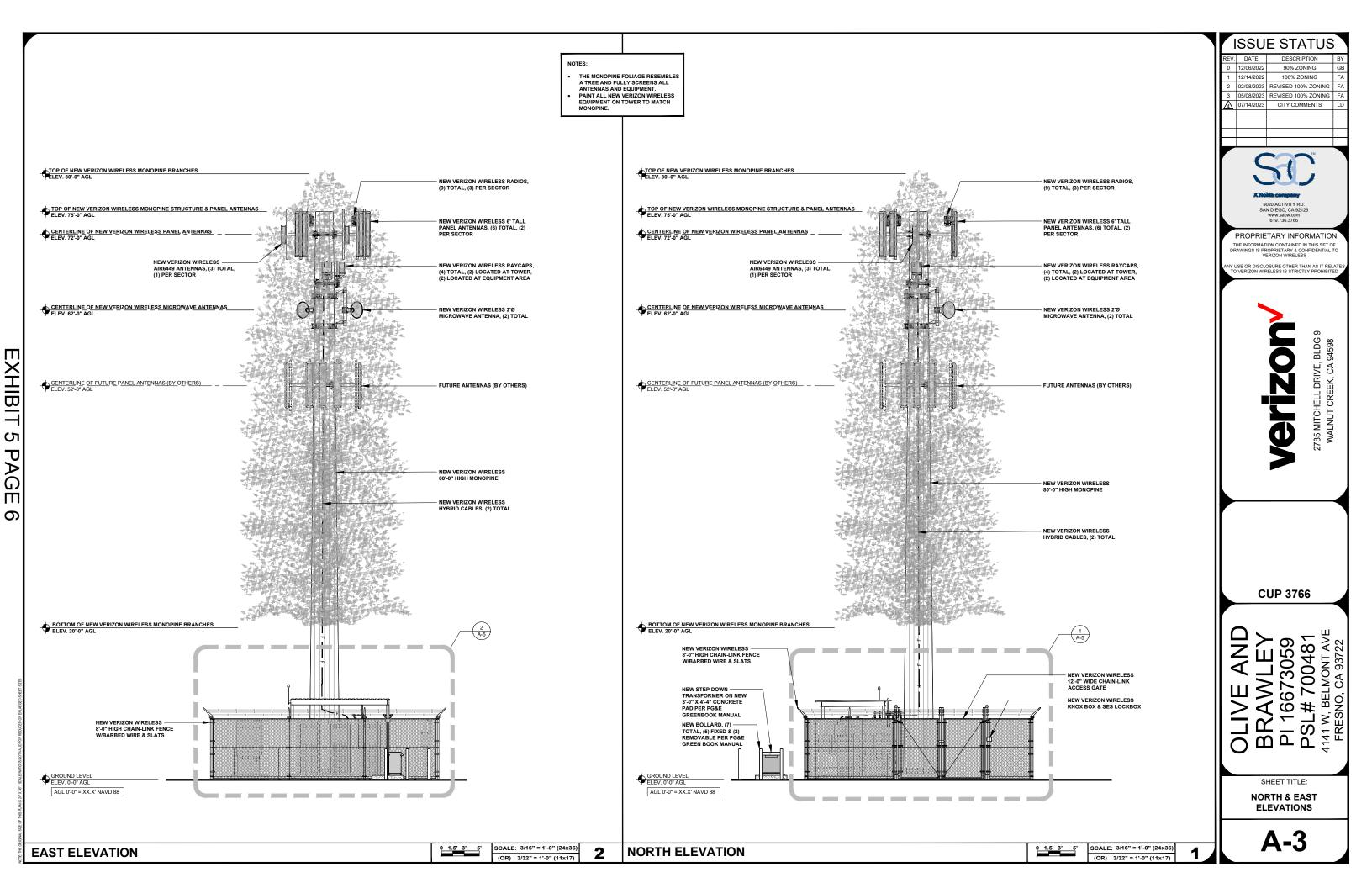
EXHIBIT

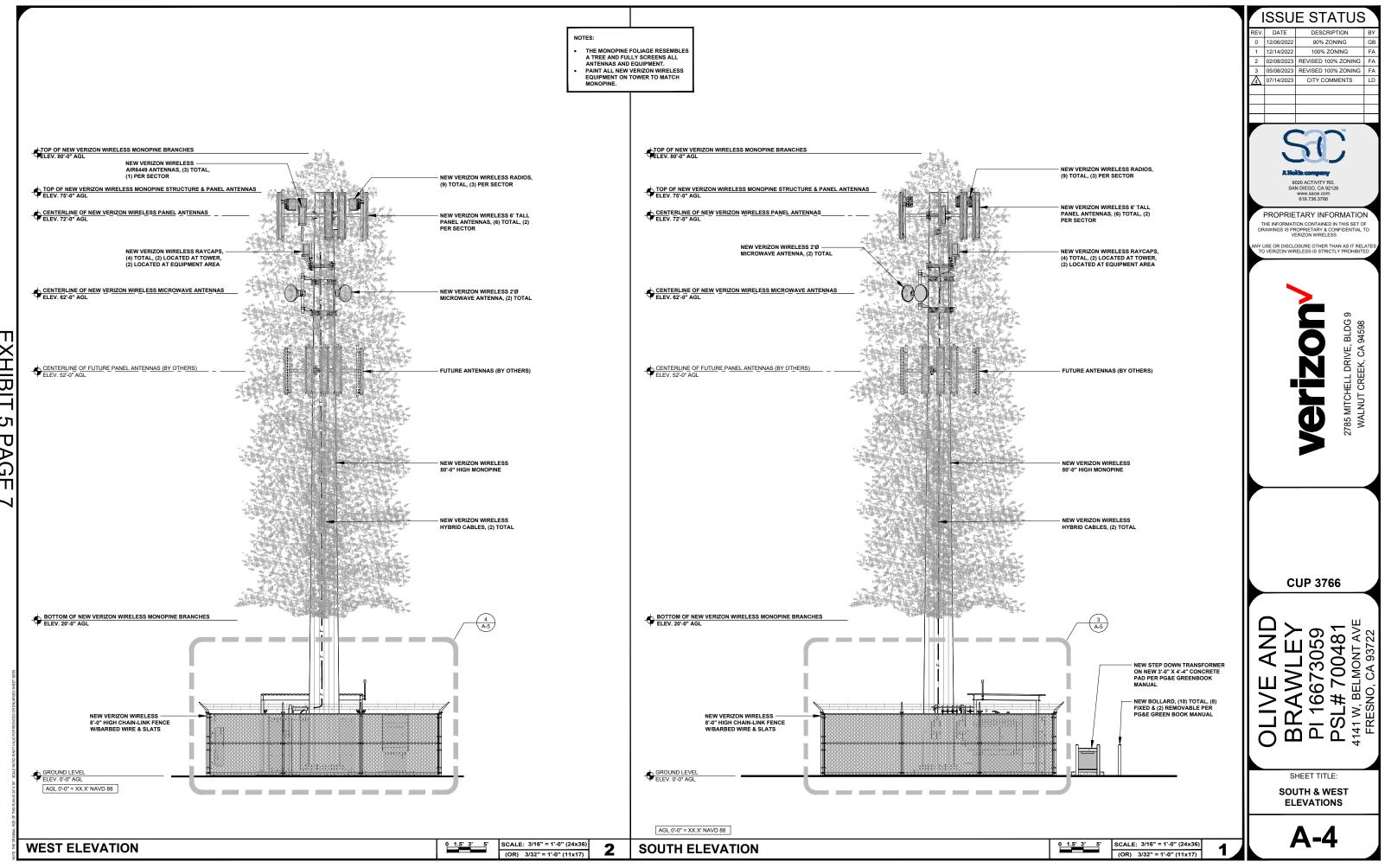
5 PAGE

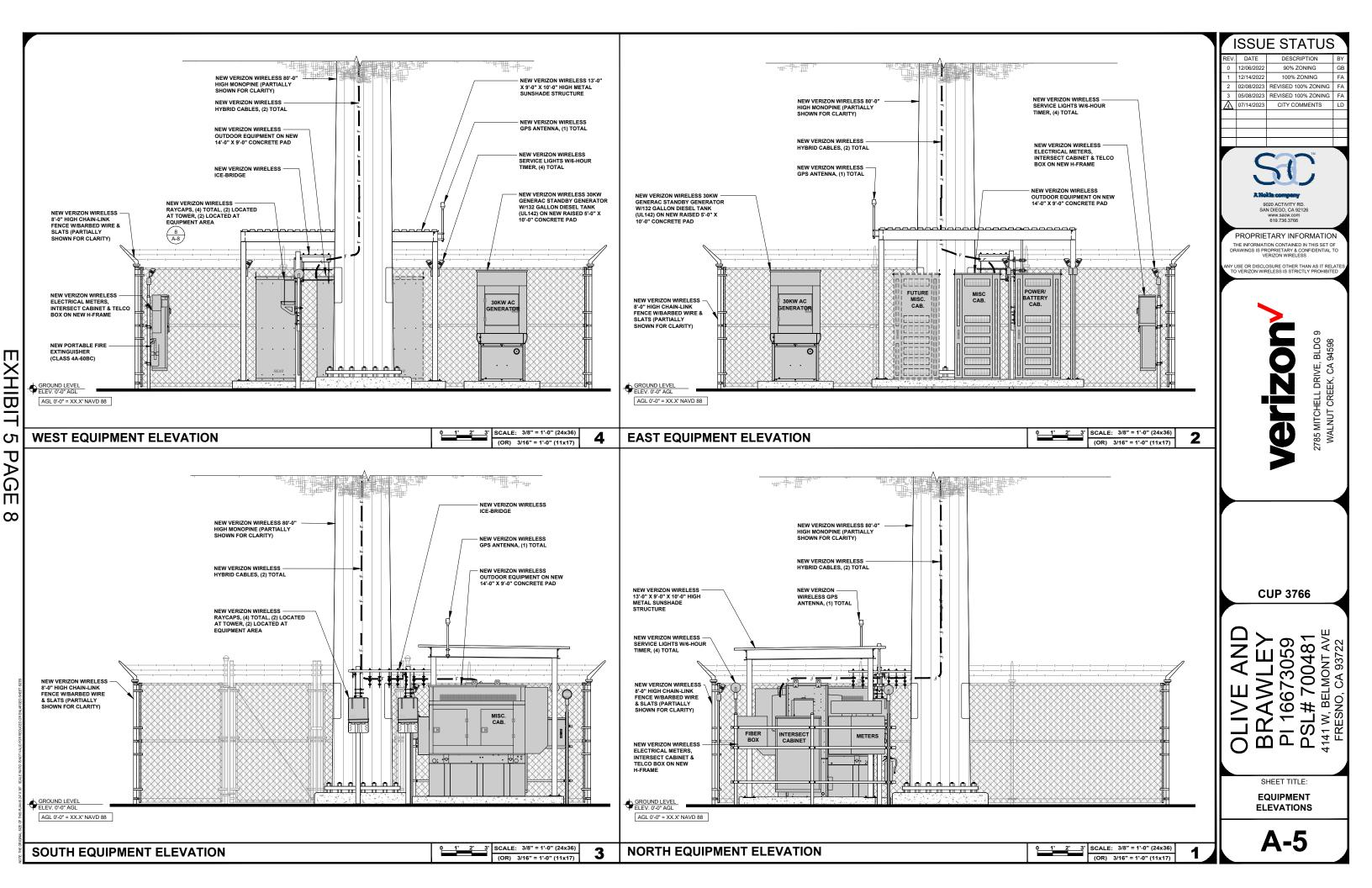
4

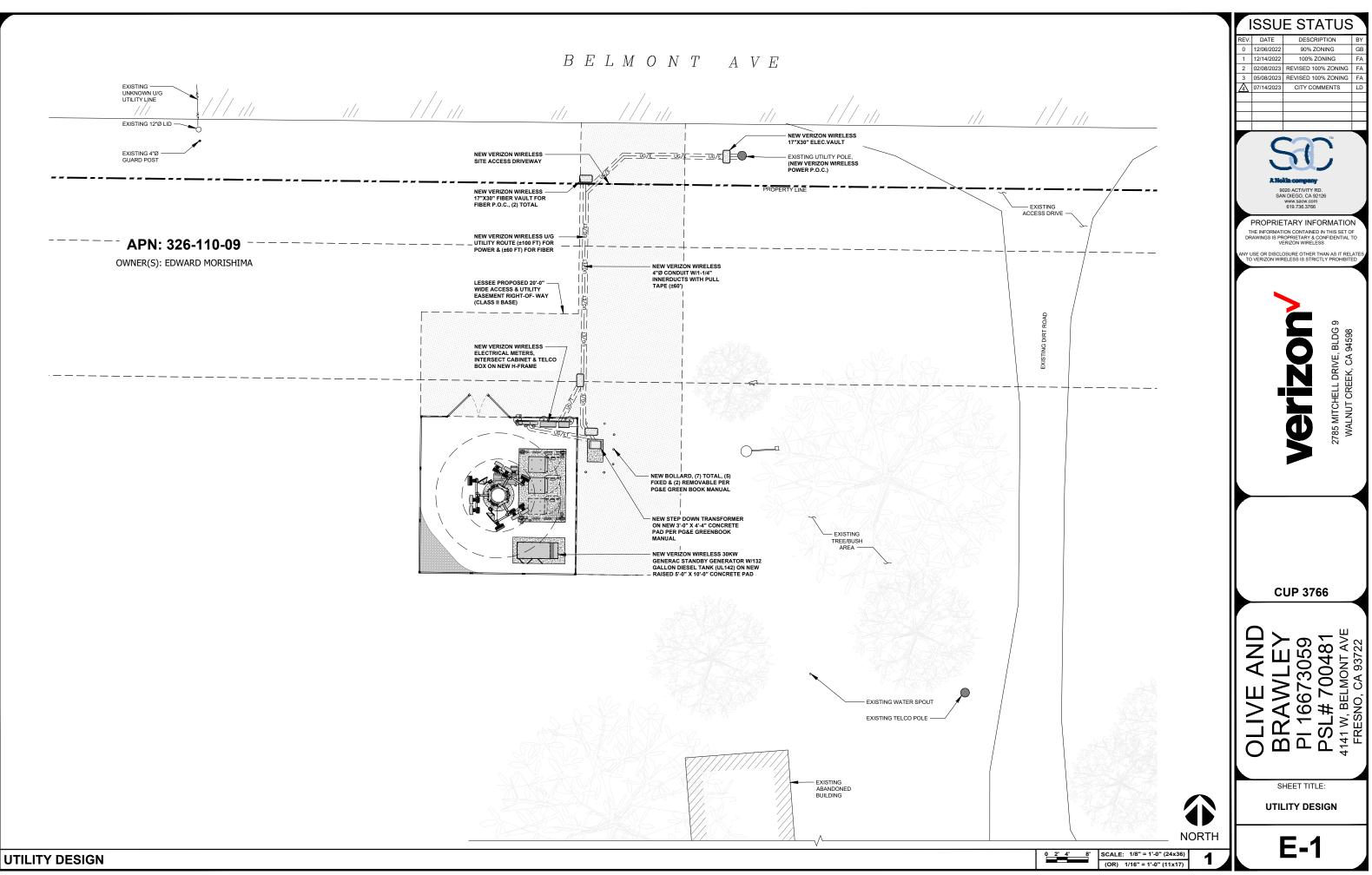


СЛ PAGE СЛ







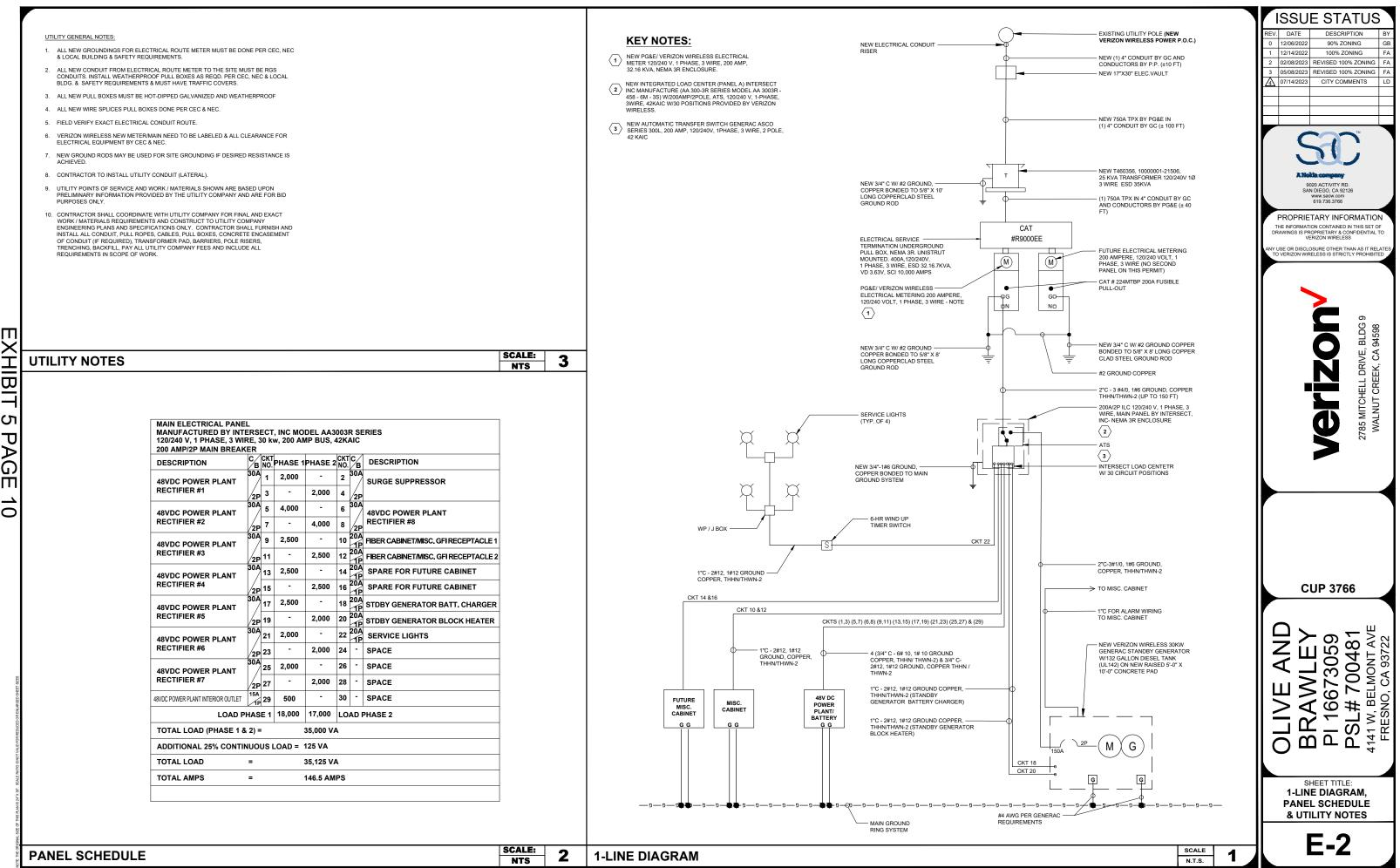


EXHIBIT

СЛ

PAGE

ဖ



HIBIT S PAG Ē

 $\succ$ 

#### EXHIBIT 6 Operational Statement Proposed Verizon Wireless Facility

"Olive & Brawley" 4141 W. Belmont Ave. Fresno, CA APN: 326-110-09

# 

The proposed unmanned facility will provide Verizon Wireless service to the AE-20 Area that will have 24 hours a day, 7 days a week.

#### Introduction

Verizon Wireless proposes a new wireless facility at 4141 W. Belmont Ave. Fresno, Ca. This facility will enhance and expand the Verizon Wireless network in order to improve communications service for its existing customers. The facility is and prospective located in the County of Fresno on a parcel of land that is currently unused by the owner. This project has been designed to provide additional capacity to offload and to fix ROOT issues in the area. This site is in an area that is zoned AE-20 - Exclusive Agriculture. The height of the structure will allow wireless coverage the surrounding area. to

#### Aesthetics

Verizon Wireless is proposing a new 80' Monopine structure with a 72' CL, outdoor equipment cabinets and a utility H-frame to be located on the central part of the given parcel. Verizon's equipment will be located next to the Monopine. There will be 3 sectors, 12 antennas, 4 antennas per sector. The site will be accessed from the public ROW (Belmont Ave). Landlord will allow Verizon 24/7 access. The preferred lease area for Verizon's equipment is directly next to the tower on the central part of the property tucked behind the existing tree line. Power will come from the power pole on the north side of the parcel. There are also 2 meters that may be accessible. There is adequate space for the new site build project. The cabinets will be mounted on a new concrete pad on a 30 x 30 leased area next to the proposed tower.

#### **Public Safety and Community Benefits**

Wireless Communication has become increasingly important way of life and a way of conducting business. With the increased use of "smart phones", data speeds have become increasingly important to Verizon's customers. Verizon's customers rely on smartphones and devices to have immediate access to make phone calls, text, email, and access the Internet wherever they are.

Wireless Devices, such as cell phones, have become a common tool used to contact public safety personnel, and loved ones in the event of a crisis. Having increased wireless service in this area will benefit those in emergency situations to reach out for help.

#### **Coverage Capacity and Alternative Sites**

Verizon Wireless Performance Engineers have determined that there is a significant gap in coverage and capacity in the County of Fresno. The Olive and Brawley site is proposed to be located in Fresno County. The objective of this site is to provide RAN Capacity Metro Root service for the area in and around agricultureal farming. The "SR" (Search Ring) lies entirely within the jurisdiction of the County of Fresno. The terrain in the SR is flat and surrounded by agriculture. Verizon's proposed new site will provide the capacity, coverage, and high-speed data required to support the residents and businesses in the surrounding area. The area contains residential, Agricultural, Commercial, and manufacturing parcels. The search ring runs roughly from Blythe Ave (West) to Valentine Ave. (East) and McKinley Ave (North) to Belmont Ave. (South).The surroundings consists of various properties owned by residential clusters, and multiple private landlords and land developers along with manufacturing areas.

#### **Compliance with FCC Standards**

This project will comply with all FCC rules and regulations and will be in accordance with Verizon Wireless' FCC License to operate radio frequencies.

#### Construction

Verizon Wireless will comply with all applicable regulations regarding the construction of the proposed site.

#### **Property Owner Information**

Edward Morishima - 559.275.6220 - LL has no email.

#### **Applicant Information**

Leesa Gendel for SAC Wireless on behalf of Verizon Wireless P: 415.246.0535| Email:leesa.gendel@sacw.com

Alternative sights below that were not considered due to Reasons.

- 1) Gomez 4057 W Belmont Ave Fresno, CA 93722 APN: 326-110-10 -Landlord did not reply.
- 2) Ruiz 4025 W Belmont Ave Fresno, CA 93722 Fresno County APN: 326-110-44-Landlord did not reply.
- 3) Prime Time APN: 326-120-44. Landlord did not reply.
- 4) Rosenbalm 3738 W Belmont Ave Fresno, CA 93722 Fresno County APN: 449-100-82-Landlord did not reply.
- 5) Purewal 3681 W Belmont Ave Fresno, CA 93722 Fresno County APN: 326-120-07-Landlord did not reply.
- 6) Stephens 3712 W Franklin Ave Fresno, CA 93706 APN 473-020-08-Landlord did not reply.
- 7) Hilliard 640 N Brawley Ave Fresno, CA 93706 Fresno County APN: 326-120-21-Landlord did not reply.
- 8) Dhatt 580 N Brawley Ave Fresno, CA 93706 Fresno County APN: 326-140-20-Landlord did not reply.
- 9) Water APN: 326-140-18-Landlord did not reply.
- 10) Chun 685 N Blythe Ave Fresno, CA 93706 Fresno County APN: 326-050-14-Landlord did not reply.
- 11) SBA CA26728-U 5957 W. Shields Fresno, CA 93722-Too far out of search ring objective.
- 12) Crown 842544 2703 W. Dudley Ave, Fresno CA 93728-Too far out of search ring objective.
- 13) ATC 208359 5197 West Clinton Avenue, Fresno CA 93722-Too far out of search ring objective

## **Alternative Candidate Analysis**



Olive & Brawley 4141 W. Belmont Ave. FRESNO, CA 93727 APN 326-110-09



March 28, 2023

#### **Summary of Site Evaluations**

#### **Conducted by: SAC Wireless**

#### Introduction:

In early 2020, it became necessary for Verizon Wireless to pursue a new wireless facility in the County of Fresno area. Due to increased usage of wireless devices requiring cellular data, Verizon's existing site in the area is approaching overload, which will create disruptions to Verizon users, including personal, commercial, and emergency users. Therefore, Verizon Wireless is proposing a new wireless facility, which is described below, to provide offload capacity relief and improved coverage to the County of Fresno area. Through multiple

conversations with the County of Fresno as well, the pressing needs of the constituents were made known to Verizon that an increase of coverage is needed in this area.

Based on a comprehensive search of available sites over the last couple of years and after careful location analysis, Verizon Wireless has concluded that the site at 4141 W. Belmont Avenue, APN: 326-110-09 constitutes the least intrusive alternative to help fill the identified significant gap in coverage/capacity based on the guidelines set forth by the County of Fresno. Through this process, thirteen (13) site alternatives were reviewed and eliminated based upon engineering analysis, lack of cooperation by potential landlords, or unresponsiveness by potential landlords. With these sites exhausted, Verizon Wireless proposes a New 80' Monopine on the address described above, which is located at 4141 W. Belmont Avenue. Fresno, Ca., this property will be described further in this Alternative Analysis. While it is not the only feasible site which meets the County of Fresno requirements, as well as the coverage and capacity needs of the community as well as emergency service providers, it is the only site candidate which reaches both the Radio Frequency Engineer (RF) coverage requirements while having Landlord interest.

#### I. Coverage/Capacity Gap

This project's primary objective is to provide much needed service in the County of Fresno area. Another objective is to offload other surrounding Verizon tower sites. There is also currently little to no 4G LTE AWS signal in the area. Coverage is limited to the street coverage, but there is no in vehicle or in building coverage in most areas of the proposed cell site location due to an increase of the use of wireless devices, as well as increased rates of streaming. Verizon Wireless recognizes that the need is high, which reduces its ability to provide stable service to Verizon customers in the area.

This also results in a disruption to access to emergency services; since many police, fire, and ambulance services use the Verizon 4G network to track their resources, dispatch assets, and relay data, should an emergency occur during a sector overload, the systems they rely on could be unusable. The site Olive & Brawley, 4141 W. Belmont Ave., APN: 326-110-09 meets the required objectives as well as provides adequate coverage for emergency services.

#### II. Methodology

Once a significant coverage/capacity gap is determined, Verizon Wireless seeks to identify a site that will provide a solution through the "least intrusive means" based upon Verizon Wireless's experience with designing similar facilities and working within local regulations. In addition to seeking the "least intrusive" alternative, sites proposed by Verizon Wireless must be feasible. In this regard, Verizon Wireless reviews the topography, radio frequency propagation, elevation, height, available electrical and telephone utilities, access, and other critical factors such as a willing landlord in completing its site analysis. Wherever feasible, Verizon Wireless seeks to identify collocation opportunities that allow placement of wireless facilities with minimal impacts. There was (1) ATC site, (1) Crown Castle site, (1) SBA Site that were in the Search Ring but too far from the target area to be considered. The next best option was to find a suitable site where Verizon's location could be located against the surrounding areas. Verizon was able to locate land with a willing Landlord, property to build a site with sufficient height needed to meet the coverage need while simultaneously fitting with the character and surroundings of the area.

#### III. Analysis

Verizon Wireless has sought a suitable location for a wireless facility to serve the surrounding area, of the County of Fresno area. As collocation of facilities is generally preferred, Verizon Wireless first searched for collocation sites which could meet the needs of the coverage and capacity gap. With no feasible existing wireless towers available to co-locate, Verizon surveyed the coverage/capacity gap area for available building and ground sites for a new wireless facility. The property located at 4141 W. Belmont Ave. site was chosen as the preferred location because it had the best location for wireless reach, appropriate height for coverage, and the least construction concerns.

The following is a summary of prior sites reviewed within the search area. Each of these sites were subsequently eliminated as candidates due to a variety of reasons, including but not limited to technical deficiencies identified by the Radio Frequency Engineer (RF), lack of landlord response or unwillingness to have towers on their property, or better options for a given Landlord.

- 1. SBA CA2672-U 5957 W. Shields Rd. Fresno, Ca. RF Rejected Outside of SR.
- 2. Crown Castle Site #842544 2703 W. Dudley Ave. Fresno, Ca. RF Rejected Outside of SR.
- 3. ATC #208359 5197 W. Clinton Ave. Fresno, Ca. RF Rejected Outside of SR.
- 4. Chun 685 N. Blythe Ave. Fresno, Ca. To far south for best RF coverage.
- 5. Water APN: 326-140-18 To far south for best RF coverage.
- 6. Dhatt 580 N. Brawley Ave. Fresno, Ca. To far south for best RF coverage.
- 7. Gomez 4057 W. Belmont Ave. Fresno, Ca. Landlord did not respond.
- 8. Ruiz 4025 W. Belmont Ave. Fresno, Ca. Landlord did not respond.
- 9. Prime Time APN: 326-120-44 Landlord did not respond.
- 10. Rosenbalm 3738 W. Belmont Ave. Fresno, Ca. Landlord did not respond.
- 11. Purewal 3681 W. Belmont Ave. Fresno, Ca. Landlord did not respond.
- 12. Hilliard 640 N. Brawley Ave. Fresno, Ca. Landlord did not respond.
- 13. Stephens 3712 W. Franklin Ave. Fresno, Ca. Landlord did not respond.

#### Existing Collocation Candidates requested by County of Fresno to Consider - Responses

- CUP-2903-APN:32617007 287 S. Brawley Ave. Fresno, Location is too far South from proposed Verizon location. The proposed Verizon location, 4141 W. Belmont Ave. as it presented the best option to offload Verizon's current Belmont site, which is 2.2 miles east, and our Hayes & Belmont site, 1.9 miles west. The target area has a significant gap in coverage and capacity which 4141 W. Belmont Ave. location will remedy.
- 2. CUP-3129-APN:44912102 821 N. Monte Ave. Fresno This location is too close to Verizon's existing Belmont site and would fail to cover the target area.
- 3. CUP-3127-APN:44912102-N. Brawley Ave. & W. Weldon Ave. Location is too far North to mitigate the target area.
- 4. CUP-3407-APN:31236004-1422 N. Hayes Ave. Fresno Verizon is already present at this location. The new site is to help mitigate the data traffic congestion at this location.

#### **Summary of Candidates Reviewed**

**Proposed Candidate:** Edward Morishima

> 4141 W. Belmont Ave. Fresno, Ca. APN:326-110-09 Height:80' Zoning: CUP Site Type: 80' Monopine

Overhead View



#### **Disqualified Candidates**

1. SBA

5957 W. Shields Ave. Fresno, Ca.

Site Type: Colocation



Reason for Elimination: RF rejected as it was outside of the search ring objective.

#### 2. Crown Castle Site #842544

2703 West Dudley Ave. Fresno Site Type: Colocation



Reason for Elimination: RF rejected as it was outside of the Search Ring objective.

3. ATC Site #208359 - 5197 West Clinton Ave. Fresno Site Type: Colocation



**EXHIBIT 6 PAGE 8** 

Reason for Elimination - Too far south for best RF coverage.

4. Chun - 685 N. Blythe Ave. Fresno Site Type: New Site Build



5. Water Residence - APN:326-140-18 Site Type: New Site Build



Reason for Elimination: To far south for best RF Coverage

6. Dhatt Residence 580 N. Brawley Ave. Fresno Site Type: New Site Build

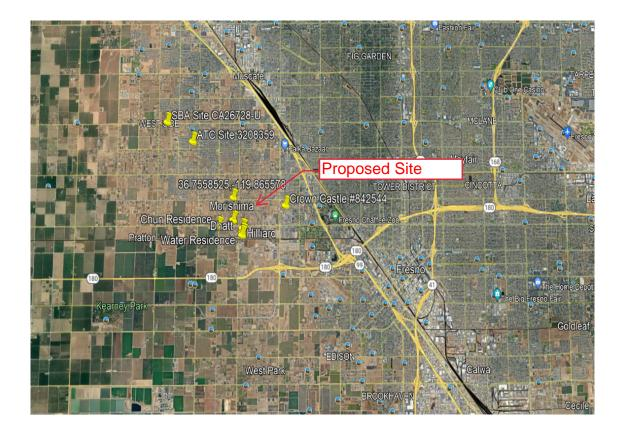




Reason for Elimination: To far south for best RF Coverage.



#### LOCATION MAP OF PROPOSED SITE AND ALTERNATIVES



#### Conclusion-

Verizon Wireless has pursued these Thirteen (13) potential site alternatives within the identified significant coverage/capacity gap over the last couple of years, with each being subsequently eliminated due to issues such proximity to other towers. Based on this thorough analysis and evaluation, Verizon Wireless concludes that the proposed installation at 4141 W. Belmont Ave., Fresno, Ca. APN: 326-110-09, is the most effective, least intrusive, and most easily constructible site available to address the significant gap in coverage/capacity and the community's wireless needs. This site also represents the best possible candidate based on its limited visual impact, ease of access, and proximity to utilities.



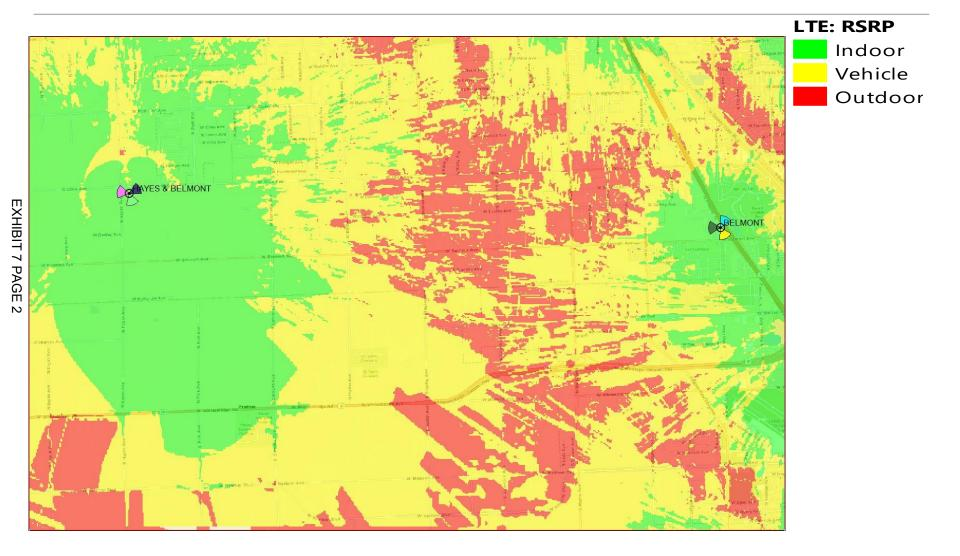
EXHIBIT 7

# Olive & Brawley Propagation Maps

Prepared by Verizon Wireless RF Engineering



# **Olive & Brawley – Existing Coverage**



2

Confidential and proprietary materials for authorized Verizon personnel and outside agencies only. Use, disclosure or distribution of this material is not permitted to any unauthorized persons or third parties except by written agreement.



# **Olive & Brawley – Proposed Coverage**

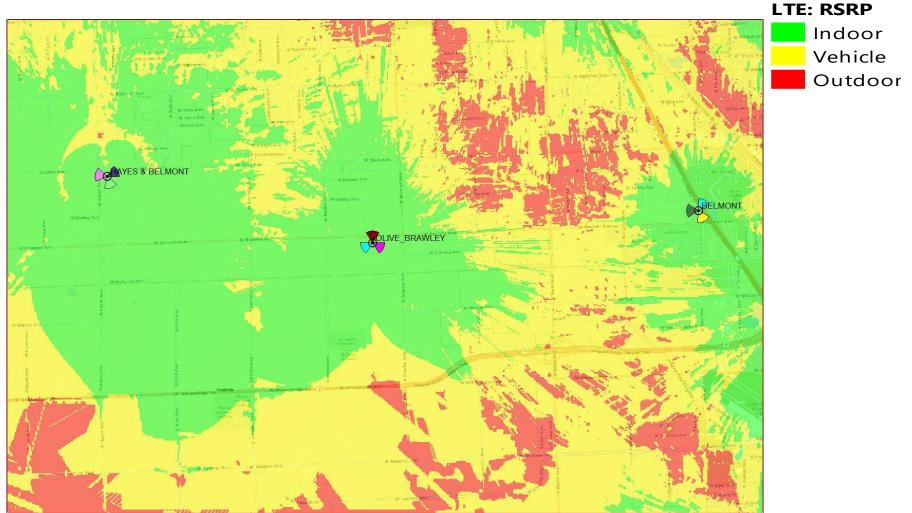


EXHIBIT 8



# County of Fresno

DEPARTMENT OF PUBLIC WORKS AND PLANNING STEVEN E. WHITE, DIRECTOR

### **EVALUATION OF ENVIRONMENTAL IMPACTS**

CONSULTANT: Leesa Gendel

APPLICATION NOS.: Initial Study No. 8405 and Unclassified Conditional Use Permit No. 3766

- DESCRIPTION: Allow the installation of a new freestanding 80-foot-tall monopole style co-locatable wireless telecommunications facility on a 10.28-acre parcel within the AE-20 (Exclusive Agricultural, 20-acre minimum parcel size) Zone District.
- LOCATION: The subject parcel is located on the south side of W. Belmont Ave., 700-feet west of N. Brawley Ave., approximately 0.52-miles east from the City of Fresno.(APN: 326-110-09), (4141 W. Belmont Ave.) (Sup. Dist. 1).

#### AESTHETICS

Except as provided in Public Resources Code Section 21099, would the project:

- A. Have a substantial adverse effect on a scenic vista; or
- B. Substantially damage scenic resources, including, but not limited to, trees, rock outcroppings, and historic buildings within a state scenic highway?

FINDING: NO IMPACT:

The project anticipates the placement of new unmanned telecommunications facility consisting of an 80' foot-tall monopole wireless communication tower (monopine design) with related facilities on a 50' x 50' fenced site leased area of a 10.28-acre parcel in the AE-20 (Exclusive Agricultural, 20-acre minimum parcel size) Zone District. Per Figure OS-2 of the Fresno County General Plan, there are no scenic roadways fronting the project site. The development of the permanent tower will be placed within an already disturbed area and would not be impacted by the project. Therefore, the project will not have a substantial adverse effect on a scenic vista or scenic resource.

C. In non-urbanized areas, substantially degrade the existing visual character or quality of public views of the site and its surroundings? (Public views are those that are experienced from publicly accessible vantage point). If the project is in an urbanized

area, would the project conflict with applicable zoning and other regulations governing scenic quality?

FINDING: LESS THAN SIGNIFICANT IMPACT:

The project site is located westerly adjacent to the City of Fresno of which consists of rural residences and tentative tract homes within the immediate vicinity. The placement and construction of the project would create a new communications tower on the project site that would change the existing visual character, however, this change is not expected to result in a significant impact as the designed incorporated will adhere to the surrounding landscape (monopine designed tower) intended on reducing any unsightly visual character which would degrade the surroundings.

D. Create a new source of substantial light or glare which would adversely affect day or nighttime views in the area?

#### FINDING: LESS THAN SIGNIFICANT IMPACT WITH MITIGATION INCORPORATED:

Per the Applicant's Operational Statement, the project would utilize a Federal Aviation Administration (FAA) approved lighting system for safety purposes where a red strobe light would operate during nighttime hours and a white strobe light would operate during daytime hours. The project does not anticipate the use of outdoor lighting, however in the event that outdoor lighting is installed, mitigation measures related to the design and orientation of the lighting shall be implemented to ensure that no new source of substantial light would adversely affect day or nighttime views of the area.

#### * <u>Mitigation Measure(s)</u>

- 1. Ground equipment for the telecommunication tower shall be screened from view behind slatted fencing utilizing a non-reflective or earth-tone color and shall be located, designed, and landscaped to reasonably minimize their visual impact on the surrounding area.
- 2. All outdoor lighting shall be hooded and directed downwards so as not to shine on adjacent properties or public right-of-way.

#### II. AGRICULTURAL AND FORESTRY RESOURCES

In determining whether impacts to agricultural resources are significant environmental effects, lead agencies may refer to the California Agricultural Land Evaluation and Site Assessment Model (1997) prepared by the California Dept. of Conservation as an optional model to use in assessing impacts on agriculture and farmland. In determining whether impacts to forest resources, including timberland, are significant environmental effects, lead agencies may refer to information compiled by the California Department of Forestry and Fire Protection regarding the state's inventory of forest land, including the Forest and Range Assessment Project and the Forest Legacy Assessment project; and forest carbon measurement methodology in Forest Protocols adopted by the California Air Resources Board. Would the project:

A. Convert Prime Farmland, Unique Farmland, or Farmland of Statewide Importance, as shown on the maps prepared pursuant to the Farmland Mapping and Monitoring Program of the California Resources Agency, to non-agricultural use?

FINDING: NO IMPACT:

Per the 2016 Fresno County Important Farmland Map, the subject parcel is designated as grazing land. Therefore, the project would not convert Prime Farmland, Unique Farmland, or Farmland of Statewide Importance.

B. Conflict with existing zoning for agricultural use, or a Williamson Act Contract?

FINDING: NO IMPACT:

The subject parcel is zoned AE-20 (Exclusive Agricultural, 20-acre minimum parcel size) Zone District and is not subject to a Williamson Act Contract. The project will not conflict with the existing zoning for agricultural use and would not conflict with the Williamson Act Contract.

- C. Conflict with existing zoning for forest land, timberland, or timberland zoned Timberland Production; or
- D. Result in the loss of forest land or conversion of forest land to non-forest use?

FINDING: NO IMPACT:

The project site is not located on land zoned for forest land, timberland or timberland zoned Timberland Production and would not result in the loss or conversion of forest land. The area proposed is small in nature (2,500 square feet in size) in an already disturbed area.

E. Involve other changes in the existing environment which, due to their location or nature, could result in conversion of Farmland to non-agricultural use or conversion of forest land to non-forest use?

FINDING: NO IMPACT:

The project intends to construct a permanent tower for communication purposes. The footprint of the permanent tower is small and would not result in the off-site conversion of Farmland to non-agricultural use or conversion of forest land to non-forest use.

III. AIR QUALITY

Where available, the significance criteria established by the applicable air quality management district or air pollution control district may be relied upon to make the following determinations. Would the project:

A. Conflict with or obstruct implementation of the applicable Air Quality Plan; or

B. Result in a cumulatively considerable net increase of any criteria pollutant for which the project region is non-attainment under an applicable federal or state ambient air quality standard?

FINDING: LESS THAN SIGNIFICANT IMPACT:

The project has been routed to the San Joaquin Valley Air Pollution Control District (SJVAPCD) for review and comment. The SJVAPCD did not express concern with the project to indicate that the project would result in a conflict with an applicable Air Quality Plan or result in cumulatively considerable net increase of any criteria pollutant. Project construction is anticipated to result in minor temporary increases in criteria pollutants, however, the minor increases resulting from construction are not anticipated to result in a significant impact.

- C. Expose sensitive receptors to substantial pollutant concentrations; or
- D. Result in other emissions (such as those leading to odors) adversely affecting a substantial number of people?

FINDING: LESS THAN SIGNIFICANT IMPACT:

Emissions resulting from the use of the tower will not result in significant noise and pollutant concentrations. The nearest sensitive receptor is located approximately 300 feet west of the location of the communication facility. In consideration of the proximity of the site to sensitive receptors, the project is not anticipated to result in substantial pollutant concentrations or adverse emissions and will have a less than significant impact.

IV. BIOLOGICAL RESOURCES

Would the project:

A. Have a substantial adverse effect, either directly or through habitat modifications, on any species identified as a candidate, sensitive, or special-status species in local or regional plans, policies, or regulations, or by the California Department of Fish and Wildlife or U.S. Fish and Wildlife Service?

FINDING: NO IMPACT:

Per the California Natural Diversity Database, there are no reported occurrences of a special-status species encompassing the project site or located in vicinity of the project site.

Portions of the project site are already developed. Additional human disturbance related to the existing agricultural operations and existing paved right-of-way provide further signs that occupation of the site by a special-status species is highly unlikely. The California Department of Fish and Wildlife (CDFW) and the U.S. Fish and Wildlife Service (USFWS) did not express concern with the project to indicate impacts to

special-status species. Therefore, development of the project is not expected to negatively impact through habitat modification as the site is not occupied or has not significant habitat for special-status species.

- B. Have a substantial adverse effect on any riparian habitat or other sensitive natural community identified in local or regional plans, policies, regulations, or by the California Department of Fish and Wildlife or U.S. Fish and Wildlife Service; or
- C. Have a substantial adverse effect on state or federally-protected wetlands (including, but not limited to, marsh, vernal pool, coastal, etc.) through direct removal, filling, hydrological interruption, or other means?

FINDING: NO IMPACT:

According to the National Wetlands Inventory mapper web application, the project site does not contain wetlands. The project will not be located or affect any wetlands. No riparian habitat or other sensitive natural community was identified on the project site.

D. Interfere substantially with the movement of any native resident or migratory fish or wildlife species or with established native resident or migratory wildlife corridors, or impede the use of native wildlife nursery sites?

FINDING: NO IMPACT:

The project intends to construct a communications tower on the subject parcel. The project does not cut off movement of the site for any wildlife resident. No migratory wildlife corridor or native wildlife nursery site was identified on the project site.

- E. Conflict with any local policies or ordinances protecting biological resources, such as a tree preservation policy or ordinance; or
- F. Conflict with the provisions of an adopted Habitat Conservation Plan, Natural Community Conservation Plan, or other approved local, regional, or state Habitat Conservation Plan?

FINDING: NO IMPACT:

Reviewing Agencies and Departments did not identify a local policy or ordinance adopted for the protection of a biological resource that would be in conflict with the project proposal. No Habitat Conservation Plan, Natural Community Conservation Plan or other approved local, regional, or state Habitat Conservation Plans were identified as being in conflict with the project proposal.

#### V. CULTURAL RESOURCES

Would the project:

- A. Cause a substantial adverse change in the significance of a historical resource pursuant to Section 15064.5; or
- B. Cause a substantial adverse change in the significance of an archaeological resource pursuant to Section 15064.5; or
- C. Disturb any human remains, including those interred outside of formal cemeteries?

FINDING: LESS THAN SIGNIFICANT IMPACT WITH MITIGATION INCORPORATED:

The project intends to develop a telecommunications tower on land that has already be disturbed. No reviewing Agencies and Departments express concern with the project to indicate that a cultural or historical resource is present on the site and would be affected by the project proposal. However, a mitigation measure will be implemented in the event that a cultural resource is identified during ground-disturbing activities related to project development.

#### * Mitigation Measure(s)

1. In the event that cultural resources are unearthed during ground-disturbing activities, all work shall be halted in the area of the find. An Archeologist shall be called to evaluate the findings and make any necessary mitigation recommendations. If human remains are unearthed during ground-disturbing activities, no further disturbance is to occur until the Fresno County Sheriff-Coroner has made the necessary findings as to origin and disposition. All normal evidence procedures should be followed by photos, reports, video, etc. If such remains are determined to be Native American, the Sheriff-Coroner must notify the Native American Commission within 24 hours.

#### VI. ENERGY

Would the project:

- A. Result in potentially significant environmental impact due to wasteful, inefficient, or unnecessary consumption of energy resources, during project construction or operation; or
- B. Conflict with or obstruct a state or local plan for renewable energy or energy efficiency?

FINDING: NO IMPACT:

The project will be built to current building code standards which would take into consideration applicable energy efficiency standards. The project construction and operation would not result in a potentially significant impact due to wasteful, inefficient,

or unnecessary consumption of energy resources. No state or local plan for renewable energy or energy efficiency was identified during Agency and Department review.

VII. GEOLOGY AND SOILS

Would the project:

- A. Directly or indirectly cause potential substantial adverse effects, including the risk of loss, injury, or death involving:
  - 1. Rupture of a known earthquake fault, as delineated on the most recent Alquist-Priolo Earthquake Fault Zoning Map issued by the State Geologist for the area or based on other substantial evidence of a known fault?

FINDING: NO IMPACT:

According to Figure 9-2 of the Fresno County General Plan Background Report and the California Department of Conservation Earthquake Hazard Zone Application (EQ Zapp), the project is not located on a known earthquake fault zone.

- 2. Strong seismic ground shaking?
- 3. Seismic-related ground failure, including liquefaction?

FINDING: NO IMPACT:

Per Figure 9-5 of the Fresno County General Plan Background Report (FCGPBR), the project site is located on land designated as having a 40%-60% chance of reaching peak horizontal ground acceleration assuming a 10% probability of a seismic hazard in 50 years. In considering the lower chance of reaching peak horizontal ground acceleration and mandatory compliance of the development with the California Building Code, there is minimal adverse risks associated with the project related to strong seismic ground shaking or seismic-related ground failure.

4. Landslides?

FINDING: NO IMPACT:

Figure 9-6 of the FCGPBR indicates that the project site is not located in a moderate or high landslide hazard area.

B. Result in substantial soil erosion or loss of topsoil?

FINDING: NO IMPACT:

The project would result in the development of the site where impervious surface would be added, and a loss of topsoil would occur. The subject site is relatively flat with small

changes in elevation. The project would not result in a loss of topsoil or soil erosion where a significant risk of loss, injury, or death would occur.

C. Be located on a geologic unit or soil that is unstable, or that would become unstable as a result of the project, and potentially result in on- or off-site landslide, lateral spreading, subsidence, liquefaction, or collapse?

FINDING: NO IMPACT:

No geologic unit or unstable soil was identified on the project site.

C. Be located on expansive soil as defined in Table 18-1-B of the Uniform Building Code (1994), creating substantial direct or indirect risks to life or property?

FINDING: NO IMPACT:

Per Figure 7-1 of the Fresno County General Plan Background Report (FCGPBR), the project site is not located on soils exhibiting moderately high to high expansion potential.

- D. Have soils incapable of adequately supporting the use of septic tanks or alternative waste water disposal systems where sewers are not available for the disposal of waste water; or
- E. Directly or indirectly destroy a unique paleontological resource or site or unique geologic feature?

FINDING: NO IMPACT:

The project does not propose the development or use of a septic system or alternative waste water disposal system. There were no unique paleontological resource or unique geologic feature identified on the project site.

VIII. GREENHOUSE GAS EMISSIONS

Would the project:

- A. Generate greenhouse gas emissions, either directly or indirectly, that may have a significant impact on the environment; or
- B. Conflict with an applicable plan, policy or regulation adopted for the purpose of reducing the emissions of greenhouse gases?

FINDING: LESS THAN SIGNIFICANT IMPACT:

Project construction is expected to generate greenhouse gas emissions. Long-term project operation is expected to rely on existing electrical infrastructure and not produce greenhouse gas emissions that may have a significant impact on the environment.

Therefore, these instances would not result a significant generation of greenhouse gas emission where a significant impact would occur. Reviewing Agencies and Departments did not express concern with the project to indicate that a conflict with an applicable plan, policy, or regulation adopted for the purpose of reducing the emissions of greenhouse gases exists as a result of the project.

#### VIII. HAZARDS AND HAZARDOUS MATERIALS

Would the project:

- A. Create a significant hazard to the public or the environment through the routine transport, use, or disposal of hazardous materials; or
- B. Create a significant hazard to the public or the environment through reasonably foreseeable upset and accident conditions involving the release of hazardous materials into the environment?

FINDING: NO IMPACT:

Operation of the tower does not anticipate the use of a hazardous material or production of a hazardous waste. Storage and handling of equipment related to the tower would not result in a significant hazard to the public.

C. Emit hazardous emissions or handle hazardous or acutely hazardous materials, substances, or waste within one-quarter mile of an existing or proposed school?

FINDING: NO IMPACT:

The project site is not located within one-quarter mile of an existing school. For reference, McKinley Elementary is located 1.12 miles northwest of the site. As noted, the project is not anticipating using any backup generator and associated fuel and therefore there will be no hazardous emissions within one-quarter mile of a school.

D. Be located on a site which is included on a list of hazardous materials sites compiled pursuant to Government Code Section 65962.5 and, as a result, would it create a significant hazard to the public or the environment?

FINDING: NO IMPACT:

According to the NEPAssist Database, the project site is not located on a listed hazardous materials site and the project would not result or create a significant hazard to the public or the environment.

E. For a project located within an airport land use plan or, where such a plan has not been adopted, within two miles of a public airport or public use airport, would the project result in a safety hazard or excessive noise for people residing or working in the project area?

The project site is not located within two miles of a public airport or public use airport. For reference, Fresno Chandler Downtown Airport is located 2.46-miles southeast of the project site.

- F. Impair implementation of or physically interfere with an adopted emergency response plan or emergency evacuation plan; or
- G. Expose people or structures, either directly or indirectly, to a significant risk of loss, injury or death involving wildland fires?

FINDING: NO IMPACT:

Reviewing Agencies and Departments did not identify any conflict with the project and any adopted emergency response plan or emergency evacuation plan. Additionally, no concerns were expressed that the project would result in a significant risk of loss, injury, or death involving wildland fires.

X. HYDROLOGY AND WATER QUALITY

Would the project:

- A. Violate any water quality standards or waste discharge requirements or otherwise substantially degrade surface or ground water quality; or
- B. Substantially decrease groundwater supplies or interfere substantially with groundwater recharge such that the project may impede sustainable groundwater management of the basin?

FINDING: NO IMPACT:

The project proposes to construct an unmanned communications facility consisting of a communications tower. The use is anticipated to be unmanned and operated remotely. The project does not propose the use of water resources and would not violate water quality standards, waste discharge requirements or substantially degrade surface or ground water quality. With the project not utilizing water supplies, no impact to groundwater supplies or groundwater recharge would occur.

- C. Substantially alter the existing drainage pattern of the site or area, including through the alteration of the course of a stream or river or through the addition of impervious surfaces, in a manner which would result in substantial erosion or siltation on or off site?
  - 1. Result in substantial erosion or siltation on- or off-site;
  - 2. Substantially increase the rate or amount of surface runoff in a manner which would result in flooding on- or offsite?

3. Create or contribute runoff water which would exceed the capacity of existing or planned stormwater drainage systems or provide substantial additional sources of polluted runoff?

FINDING: NO IMPACT:

The project anticipates the development of a new tower and equipment shelter. The most substantial addition of impervious surface would be the equipment shelter which proposed to be a 50-foot by 50-foot structure. The proposed facility is located on relatively flat land and does not anticipate substantial erosion or siltation events occurring as a result of the project. Surface runoff is anticipated to be kept onsite per County of Fresno standards and is not expected to result in flooding on- or offsite. Reviewing Agencies and Departments did not express concern with the project to indicate that the project would result in runoff water contributions that would exceed the capacity of existing or planned stormwater drainage systems or provide additional sources of polluted runoff.

4. Impede or redirect flood flows?

FINDING: NO IMPACT:

According to FEMA FIRM panel 2105H, the subject property is found to be under shaded Flood Zone X. The shaded flood zone x refers to areas of 0.2% annual chance flood, areas of 1% annual chance flood with average depths of less than 1 foot or with drainage areas less than 1 square mile, and areas protected by levees from 1% annual chance flood. For property within flood zone shaded x, any future building pad must be elevated above the existing ground to at least a minimum of twelve inches (12") and/or the finish floor elevation must be elevated above the crown of the adjacent street. Furthermore, any proposed associated electrical equipment/electrical system components (e.g., service panels, meters, switches, outlets, electrical wiring, walk-in equipment cabinets, generators, bottom of the lowest edge of the solar array, poolassociated motors and water heater, receptacles, junction boxes, inverter, transformers, etc.) in the shaded Flood Zone X must be elevated above the finish floor elevation. All future electrical wiring below the flood elevation shall be in a watertight conduit or approved direct burial cable. All sides of any future building shall be sloped 2% for a distance of 5' to provide positive drainage away from the building. The project as proposed would not impede or redirect flood flows. The project site is located within the Fresno Metropolitan Flood Control District (FMFCD) Drainage Zone and Boundary. FMFCD reviewed the project site and should did not have any comments regarding any requirements and asserted the project as proposed would not impede or redirect flood flows.

D. In flood hazard, tsunami, or seiche zones, risk release of pollutants due to project inundation?

Although the project site is located within a flood hazard area, the project will not increase the risk of release of pollutants due to project inundation. Additionally, the project site is not located near a body of water where a tsunami or seiche risk is prevalent.

E. Conflict with or obstruct implementation of a water quality control plan or sustainable groundwater management plan?

FINDING: NO IMPACT:

The project does not anticipate the use of water resources and would not contribute to a degradation of water quality. Reviewing Agencies and Departments did not express concern with the project in regard a conflict with a water quality control plan or sustainable groundwater management plan.

XI. LAND USE AND PLANNING

Would the project:

A. Physically divide an established community?

FINDING: NO IMPACT:

The project anticipates construction of a permanent tower. The project will not physically divide an established community.

B. Cause a significant environmental impact due to a conflict with any land use plan, policy, or regulation adopted for the purpose of avoiding or mitigating an environmental effect?

FINDING: NO IMPACT:

There were no land use plans, policies, or regulations for the purpose of avoiding or mitigating an environmental effect identified in the Fresno County General Plan as being in conflict with the project proposal.

XII. MINERAL RESOURCES

Would the project:

- A. Result in the loss of availability of a known mineral resource that would be of value to the region and the residents of the state; or
- B. Result in the loss of availability of a locally-important mineral resource recovery site delineated on a local General Plan, Specific Plan or other land use plan?

Figure 7-7 and 7-8 of the Fresno County General Plan Background Report (FCGPBR) depicts mineral resource locations and principal mineral producing locations within the County of Fresno. The project site is not located on or near an identified mineral resource or mineral producing site.

#### XIII. NOISE

Would the project result in:

- A. Generation of a substantial temporary or permanent increase in ambient noise levels in the vicinity of the project in excess of standards established in the local general plan or noise ordinance, or applicable standards of other agencies; or
- B. Generation of excessive ground-borne vibration or ground-borne noise levels?

FINDING: LESS THAN SIGNIFICANT IMPACT:

The project involves the construction and operation of a tower and associated communications equipment. Noise levels and vibrations associated with the project are not expected to result in significant impacts. The proposed backup generator would result in an increase noise levels and vibration, however, in consideration of the nature of use related to the backup generator, the noise level increase is not anticipated to result in significant impacts on sensitive receptors in vicinity of the project site. As noted, the backup generator is anticipated to be utilized when the main power source for the tower is interrupted. This situation is not expected to occur in regular intervals where an impact on sensitive receptors would be significant.

C. For a project located within the vicinity of a private airstrip or an airport land use plan or, where such a plan has not been adopted, within two miles of a public airport or public use airport, would the project expose people residing or working in the project area to excessive noise levels; or

FINDING: NO IMPACT:

The project site is not located within two miles of a public airport or public use airport. The project site is not located in an airport land use plan.

XIV. POPULATION AND HOUSING

Would the project:

A. Induce substantial unplanned population growth in an area, either directly (for example, by proposing new homes and businesses) or indirectly (for example, through extension of roads or other infrastructure)?; or

B. Displace substantial numbers of existing people or housing, necessitating the construction of replacement housing elsewhere?

FINDING: NO IMPACT:

The project will not induce unplanned population growth in the area. The project would not displace a substantial number of people or housing.

XV. PUBLIC SERVICES

Would the project:

- A. Result in substantial adverse physical impacts associated with the provision of new or physically-altered governmental facilities, or the need for new or physically-altered governmental facilities, the construction of which could cause significant environmental impacts, in order to maintain acceptable service ratios, response times or other performance objectives for any of the public services?
  - 1. Fire protection;
  - 2. Police protection;
  - 3. Schools;
  - 4. Parks; or
  - 5. Other public facilities?

FINDING: NO IMPACT:

Reviewing agencies and departments did not provide concerns regarding the project where additional governmental facilities or alteration to existing governmental facilities are needed. The Fresno County Fire Protection District provided comments referencing Fire Code requirements when a building permit is issued for the project.

#### XVI. RECREATION

Would the project:

- A. Increase the use of existing neighborhood and regional parks or other recreational facilities such that substantial physical deterioration of the facility would occur or be accelerated; or
- B. Include recreational facilities or require the construction or expansion of recreational facilities, which might have an adverse physical effect on the environment?

The project intends to develop a communications tower. The use is intended to be unmanned with maintenance work being the only time where employees would be present. Therefore, the project is not expected to increase the use of existing neighborhood and regional parks and does not include the construction or expansion of recreational facilities.

#### XVI. TRANSPORTATION

Would the project:

- A. Conflict with a program, plan, ordinance, or policy addressing the circulation system, including transit, roadway, bicycle and pedestrian facilities; or
- B. Would the project conflict or be inconsistent with CEQA Guidelines section 15064.3, subdivision (b)?

FINDING: NO IMPACT:

Per the Applicant's Operational Statement, there are two employees that access the existing maintenance yard. The project does anticipate the occasional maintenance trip for the facility; however, the volume of maintenance trips is not expected to result in impacts related to vehicle miles traveled or any County-adopted program, plan, ordinance, or policy addressing the circulation system. Reviewing Agencies and Departments did not express concern with the project in terms of a transportation impact resulting from the project.

- C. Substantially increase hazards due to a geometric design feature (e.g., sharp curves or dangerous intersections) or incompatible uses (e.g., farm equipment)?; or
- D. Result in inadequate emergency access?

FINDING: NO IMPACT:

Reviewing Agencies and Departments did not express concern with the project design or access to indicate that a hazard due to design features or inadequate emergency access will result from the project.

#### XVIII. TRIBAL CULTURAL RESOURCES

Would the project:

A. Would the project cause a substantial adverse change in the significance of a tribal cultural resource, defined in Public Resources Code section 21074 as either a site, feature, place, cultural landscape that is geographically defined in terms of the size and scope of the landscape, sacred place, or object with cultural value to a California Native American tribe, and that is:

- Listed or eligible for listing in the California Register of Historical Resources, or in a local register of historical resources as defined in Public Resources Code section 5020.1(k), or
- A resource determined by the lead agency, in its discretion and supported by substantial evidence, to be significant pursuant to criteria set forth in subdivision (c) of Public Resources Code Section 5024.1. In applying the criteria set forth in subdivision (c) of Public Resource Code Section 5024.1, the lead agency shall consider the significance of the resource to a California Native American tribe?

FINDING: LESS THAN SIGNIFICANT IMPACT WITH MITIGATION INCORPORATED:

Participating California Native American Tribes were notified of the project proposal and given the opportunity to enter into consultation with the County of Fresno in addressing potential tribal cultural resources occurring on the project site. No notified California Native American Tribe expressed concern with the project and did not enter into consultation. The subject parcel has been previously disturbed. No reviewing Agency or Department provided comments to indicate that a listed or eligible historical resource is located on the project site. A Mitigation Measure will be implemented to establish procedure for the addressing of a tribal cultural resource, should it be identified during ground disturbing activities related to the project.

Mitigation Measure(s)
 See Section V. Cultural Resources Mitigation Measure #1

#### XIX. UTILITIES AND SERVICE SYSTEMS

Would the project:

A. Require or result in the relocation or construction of new or expanded water, wastewater treatment or storm water drainage, electric power, natural gas, or telecommunications facilities, the construction or relocation of which could cause significant environmental effects?

FINDING: NO IMPACT:

The project proposes to construct a new telecommunication facility consisting of a microwave tower and communications equipment shelter. Reviewing Agencies and Departments did not identify any significant environmental effects as a result of the project.

B. Have sufficient water supplies available to serve the project and reasonably foreseeable future development during normal, dry and multiple dry years?

The project intends to develop an unmanned telecommunication facility. The proposed use would not utilize water resources for the operation and would not have an impact on water supplies.

C. Result in a determination by the wastewater treatment provider which serves or may serve the project that it has adequate capacity to serve the project's projected demand in addition to the provider's existing commitments?

FINDING: NO IMPACT:

The project does not propose the development of a wastewater treatment system and would not have employees onsite where wastewater generation would occur. Therefore, the project does not necessitate a wastewater treatment provider.

- D. Generate solid waste in excess of State or local standards, or in excess of the capacity of local infrastructure, or otherwise impair the attainment of solid waste reduction goals; or
- E. Comply with federal, state, and local management and reduction statutes and regulations related to solid waste?

FINDING: NO IMPACT:

Reviewing Agencies and Departments did not provide comments to indicate that the project would result in solid waste generation more than State or local standards, or result in a conflict with federal, state, and local management and reduction statutes and regulations related to solid waste.

XX. WILDFIRE

If located in or near state responsibility areas or lands classified as very high fire hazard severity zones, would the project:

- A. Substantially impair an adopted emergency response plan or emergency evacuation plan, or telecommunications facilities, the construction or relocation of which could cause significant environmental effects; or
- B. Due to slope, prevailing winds, and other factors, exacerbate wildfire risks, and thereby expose project occupants to, pollutant concentrations from a wildfire or the uncontrolled spread of a wildfire; or
- C. Require the installation or maintenance of associated infrastructure (such as roads, fuel breaks, emergency water sources, power lines or other utilities) that may exacerbate fire risk or that may result in temporary or ongoing impacts to the environment; or

D. Expose people or structures to significant risks, including downslope or downstream flooding or landslides, as a result of runoff, post-fire slope instability, or drainage changes?

FINDING: NO IMPACT:

As depicted in the 2007 Fresno County Fire Hazard Severity Zones in LRA Map, produced by the California Department of Forestry and Fire Protection, the project site is not located within a very high fire hazard severity zone or within a State Responsibility Area (SRA).

#### XXI. MANDATORY FINDINGS OF SIGNIFICANCE

Would the project:

A. Have the potential to substantially degrade the quality of the environment, substantially reduce the habitat of a fish or wildlife species, cause a fish or wildlife population to drop below self-sustaining levels, threaten to eliminate a plant or animal community, substantially reduce the number or restrict the range of a rare or endangered plant or animal or eliminate important examples of the major periods of California history or prehistory?

#### FINDING: NO IMPACT:

The subject site has been determined to be previously disturbed and occupied with human activity. The project does not have the potential to substantially degrade the quality of the environment, substantially reduce the habitat of a wildlife species and would not cause a wildlife population to drop below self-sustaining levels.

B. Have impacts that are individually limited, but cumulatively considerable? ("Cumulatively considerable" means that the incremental effects of a project are considerable when viewed in connection with the effects of past projects, the effects of other current projects, and the effects of probable future projects)?

FINDING: LESS THAN SIGNIFICANT IMPACT:

It has been determined that the project would result in impacts to Aesthetics, Cultural Resources, and Tribal Cultural Resources. These impacts were determined to be less than significant with the implementation of mitigation measures. With the implementation of mitigation measures, the project is not anticipated to result in a cumulative considerable impact and would result in a less than significant impact regarding the identified section.

C. Have environmental effects, which will cause substantial adverse effects on human beings, either directly or indirectly?

The project has been determined to not result in substantial adverse effect on human beings.

#### CONCLUSION/SUMMARY

Based upon the Initial Study prepared for 8405 Unclassified Conditional Use Permit Application No. 3766, staff has concluded that the project will not/will have a significant effect on the environment. It has been determined that there would be no impacts to Hydrology, Land Use Planning, Mineral Resources, Population and Housing, Public Services, Recreation, Transportation, and Utilities and Service Systems.

Potential impacts related to Aesthetics, Agricultural and Forestry, Biological Resources, Energy, Geology and Soils, Green House Gas Emissions, Hazards and Hazardous Materials, Noise, Wildfire, and Mandatory Findings of Significance have been determined to be less than significant.

Potential impacts relating to Cultural Resources have determined to be less than significant with mitigation.

A Mitigated Negative Declaration/Negative Declaration is recommended and is subject to approval by the decision-making body. The Initial Study is available for review at 2220 Tulare Street, Suite A, street level, located on the southwest corner of Tulare and "M" Street, Fresno, California.

#### ER

G\\pacific\pwp\4360Devs&PIn\PROJSEC\PROJDOCS\CUP\3700-3799\3766\CEQA\CUP 3766 & IS 8405 Initial Study Writeup.docx

#### **EXHIBIT 9**

	opy with:		Space E	Below For Count	y Clerk Only.		
Fresno Count 2221 Kern Stre Fresno, Califo	eet				-		
			CLK-2046	5.00 E04-73 R00-0			
Agency File No:		1	L AGEN		County Clerk File		
IS 840	)5	PROPOS NEGATIVI			E-202310000237		
Responsible Agency (N	Name):	Address (St			City:	<u></u>	Zip Code:
Fresno County	2	220 Tulare St. Six			Fresno		93721
Agency Contact Person				Area Code:	Telephone Numb	er:	Extension:
				559	600-4245		N/A
Elliot Racusin, Pla	nner						
Project Applicant/Spon	sor (Name): Lee	esa Gendel			•		sified Conditional
			Use	e Permit Ap	olication No. 37	66	
Project Description:							
Justification for Mogatia				••••,,	1 W. Belmont A	(oup. or	
-	ve Declaration:	prepared for 840	**********				
Based upon the has concluded th	Initial Study   nat the projec be no impac	ct will not/will hav ts to Hydrology,	5 Uncla ve a sig Land U	assified Cor nificant effe Ise Planning	nditional Use Pe ct on the envirc ŋ, Mineral Reso	ermit Applicat	ion No. 3766, staf s been determine
Based upon the has concluded th that there would Public Services,	Initial Study p nat the project be no impact Recreation, Recreation, s related to A use Gas Emis ficance have	t will not/will hav ts to Hydrology, Transportation, a esthetics, Agricu ssions, Hazards been determine	5 Uncla ve a sig Land U and Util and Util and Ha and Ha	assified Cor nificant effe lse Planning ities and Se and Forestry azardous Ma less than s	nditional Use Pe ct on the envirc g, Mineral Reso rvice Systems. r, Biological Res aterials, Noise, ignificant.	ermit Applicat onment. It ha urces, Popula sources, Ener Wildfire, and	tion No. 3766, staf is been determined ation and Housing rgy, Geology and Mandatory
Based upon the has concluded th that there would Public Services, Potential impacts Soils, Green Hou Findings of Signi Potential impacts	Initial Study hat the project be no impact Recreation, s related to A use Gas Emis ficance have s relating to C	t will not/will hav ts to Hydrology, Transportation, a esthetics, Agricu ssions, Hazards been determine Cultural Resource	5 Uncla ve a sig Land U and Util and Ha and Ha ed to be es have	assified Cor nificant effe se Planning ities and Se and Forestry azardous Ma less than s e determine	iditional Use Pe ct on the envirc g, Mineral Reso rvice Systems. g, Biological Res aterials, Noise, ignificant. d to be less tha	ermit Applicat onment. It ha urces, Popula sources, Ener Wildfire, and	tion No. 3766, staft is been determined ation and Housing rgy, Geology and Mandatory
Based upon the has concluded th that there would Public Services, Potential impacts Soils, Green Hou Findings of Signi Potential impacts	Initial Study hat the project be no impact Recreation, s related to A use Gas Emis ficance have s relating to C	t will not/will hav ts to Hydrology, Transportation, a esthetics, Agricu ssions, Hazards been determine Cultural Resource	5 Uncla ve a sig Land U and Util and Ha and Ha ed to be es have	assified Cor nificant effe se Planning ities and Se and Forestry azardous Ma less than s e determine	iditional Use Pe ct on the envirc g, Mineral Reso rvice Systems. g, Biological Res aterials, Noise, ignificant. d to be less tha	ermit Applicat onment. It ha urces, Popula sources, Ener Wildfire, and	tion No. 3766, staft is been determined ation and Housing rgy, Geology and Mandatory
Based upon the has concluded th that there would Public Services, Potential impacts Soils, Green Hou Findings of Signi Potential impacts	Initial Study hat the project be no impact Recreation, s related to A use Gas Emis ficance have s relating to C ect will not have	t will not/will hav ts to Hydrology, Transportation, a esthetics, Agricu ssions, Hazards been determine Cultural Resource	5 Uncla ve a sig Land U and Util and Ha and Ha ed to be es have	assified Cor nificant effe lse Planning ities and Se and Forestry azardous Ma e less than s e determined the environm	iditional Use Pe ct on the envirc g, Mineral Reso rvice Systems. g, Biological Res aterials, Noise, ignificant. d to be less tha	ermit Applicat onment. It ha urces, Popula sources, Ener Wildfire, and	tion No. 3766, staff is been determined ation and Housing, rgy, Geology and Mandatory
Based upon the has concluded th that there would Public Services, Potential impacts Soils, Green Hou Findings of Signi Potential impacts FINDING: The proposed proje	Initial Study hat the project be no impact Recreation, s related to A use Gas Emis ficance have s relating to C ect will not have f Publication:	t will not/will hav ts to Hydrology, Transportation, a esthetics, Agricu ssions, Hazards been determine Cultural Resource ve a significant im	5 Uncla ve a sig Land U and Util and Ha and Ha ed to be es have	assified Cor nificant effe lse Planning ities and Se and Forestry azardous Ma e less than s e determined the environm	nditional Use Pe ct on the envirc g, Mineral Reso rvice Systems. g, Biological Res aterials, Noise, ignificant. d to be less tha nent.	ermit Applicat onment. It ha urces, Popula sources, Ener Wildfire, and n significant v	tion No. 3766, staff is been determined ation and Housing, rgy, Geology and Mandatory with mitigation.
Based upon the has concluded th that there would Public Services, Potential impacts Soils, Green Hou Findings of Signi Potential impacts FINDING: The proposed proje Newspaper and Date of Fresno Business Ja	Initial Study hat the project be no impact Recreation, s related to A use Gas Emis ficance have ficance have s relating to C ect will not hav f Publication: ournal – Augu	t will not/will hav ts to Hydrology, Transportation, a esthetics, Agricu ssions, Hazards been determine Cultural Resource ve a significant im	5 Uncla ve a sig Land U and Util and Ha and Ha ed to be es have	assified Cor nificant effe lse Planning ities and Se and Forestry azardous Ma e less than s e determined the environm	nditional Use Pe ct on the enviro g, Mineral Reso rvice Systems. r, Biological Res aterials, Noise, ignificant. d to be less tha nent. view Date Deadline:	ermit Applicat onment. It ha urces, Popula sources, Ener Wildfire, and n significant v	tion No. 3766, staff is been determined ation and Housing, rgy, Geology and Mandatory with mitigation.
Based upon the has concluded th that there would Public Services, Potential impacts Soils, Green Hou Findings of Signi Potential impacts FINDING: The proposed proje Newspaper and Date of	Initial Study hat the project be no impact Recreation, s related to A use Gas Emis ficance have s relating to C ect will not have f Publication:	t will not/will hav ts to Hydrology, Transportation, a ssions, Hazards been determine Cultural Resource ve a significant im ist 30, 2023	5 Uncla ve a sig Land U and Util and Ha and Ha ed to be es have	assified Cor nificant effe lse Planning ities and Se and Forestry azardous Ma e less than s e determined the environm	nditional Use Pe ct on the envirc g, Mineral Reso rvice Systems. g, Biological Res aterials, Noise, ignificant. d to be less tha nent.	ermit Applicat onment. It ha urces, Popula sources, Ener Wildfire, and n significant v	tion No. 3766, staff is been determined ation and Housing, rgy, Geology and Mandatory with mitigation.

#### LOCAL AGENCY MITIGATED NEGATIVE DECLARATION

G:\4360Devs&PIn\PROJSEC\PROJDOCS\CUP\3700-3799\3766\CEQA\CUP 3766 & IS 8405 MND.docx

EXHIBIT 10



OLIVE AND BRAWLEY PROJECT ID 16673059 PSL # 700481 4141 W BELMONT AVE FRESNO, CA 93722

## **PHOTOSIMULATION VIEWPOINT 1**







DISCLAIMER: THIS PHOTOSIMULATION IS INTENDED AS A GRAPHICAL REPRESENTATION OF EXISTING AND PROPOSED SITE CONDITIONS BASED ON THE PROJECT / DRAWING PLANS. IT IS NOT INTENDED FOR CONSTRUCTION. ACTUAL, FINAL CONSTRUCTION MAY VARY

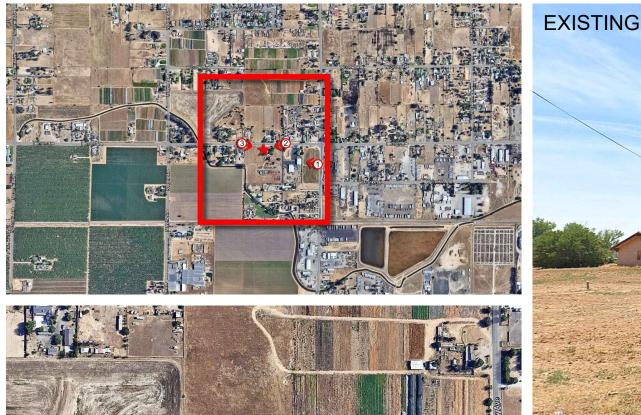


9020 ACTIVITY ROAD SAN DIEGO, CA 92126 www.sacw.com



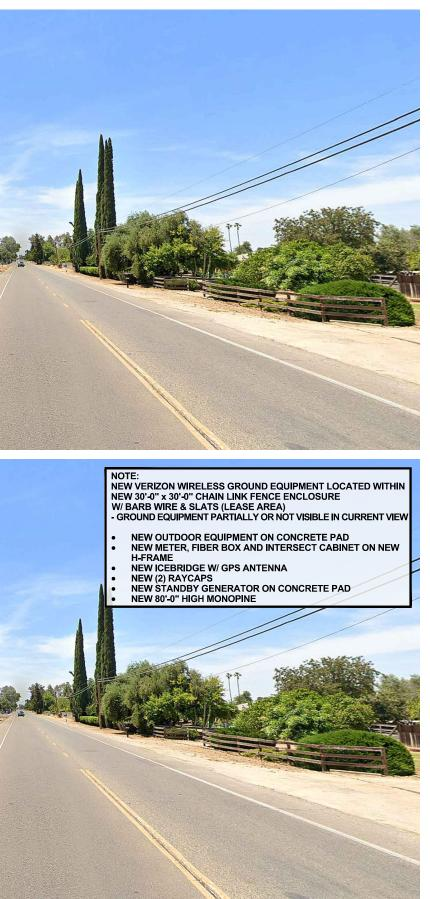
OLIVE AND BRAWLEY PROJECT ID 16673059 PSL # 700481 4141 W BELMONT AVE FRESNO, CA 93722

## **PHOTOSIMULATION VIEWPOINT 2**











OLIVE AND BRAWLEY PROJECT ID 16673059 **PSL # 700481** 4141 W BELMONT AVE FRESNO, CA 93722

## **PHOTOSIMULATION VIEWPOINT 3**







NEW

NEW VERIZON WIRELESS (3) AIR6449 ANTENNAS, (9) PANEL ANTENNAS (2) MICROWAVE ANTENNAS, (12) RADIOS, AND (2) RAYCAPS ON NEW 80'-0" HIGH MONOPINE

ω

DISCLAIMER: THIS PHOTOSIMULATION IS INTENDED AS A GRAPHICAL REPRESENTATION OF EXISTING AND PROPOSED SITE CONDITIONS BASED ON THE PROJECT / DRAWING PLANS. IT IS NOT INTENDED FOR CONSTRUCTION. ACTUAL, FINAL CONSTRUCTION MAY VARY



#### NOTE:

NEW VERIZON WIRELESS GROUND EQUIPMENT LOCATED WITHIN NEW 30'-0" x 30'-0" CHAIN LINK FENCE ENCLOSURE W/ BARB WIRE & SLATS (LEASE AREA) GROUND EQUIPMENT PARTIALLY OR NOT VISIBLE IN CURRENT VIEW

- NEW OUTDOOR EQUIPMENT ON CONCRETE PAD NEW METER, FIBER BOX AND INTERSECT CABINET ON NEW H-FRAME
- H-FRAME NEW ICEBRIDGE W/ GPS ANTENNA NEW (2) RAYCAPS NEW STANDBY GENERATOR ON CONCRETE PAD NEW 80'-0" HIGH MONOPINE

