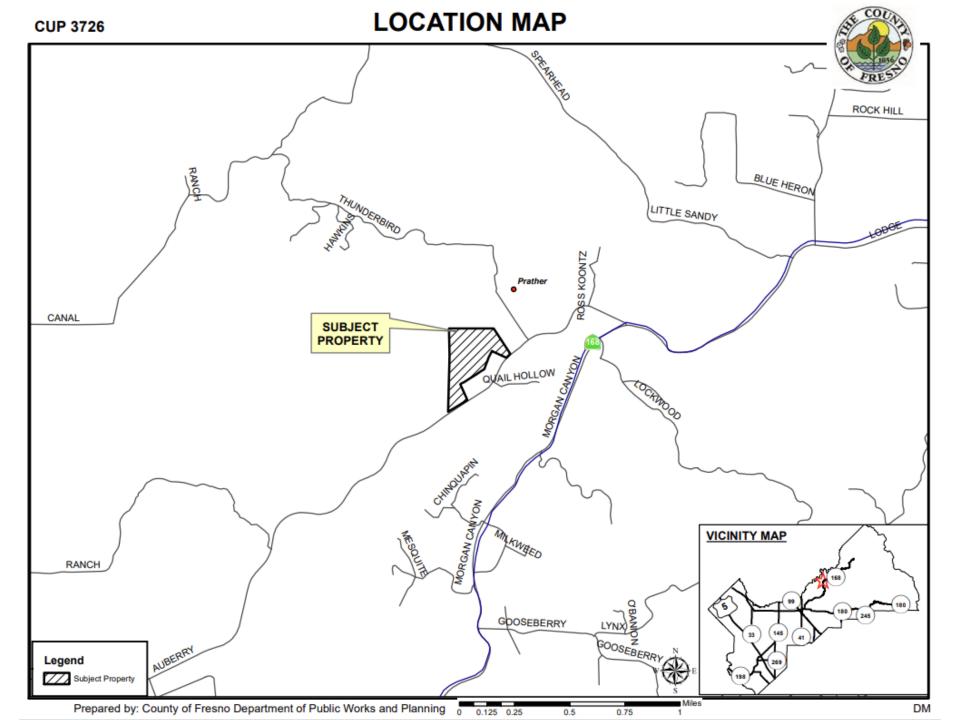
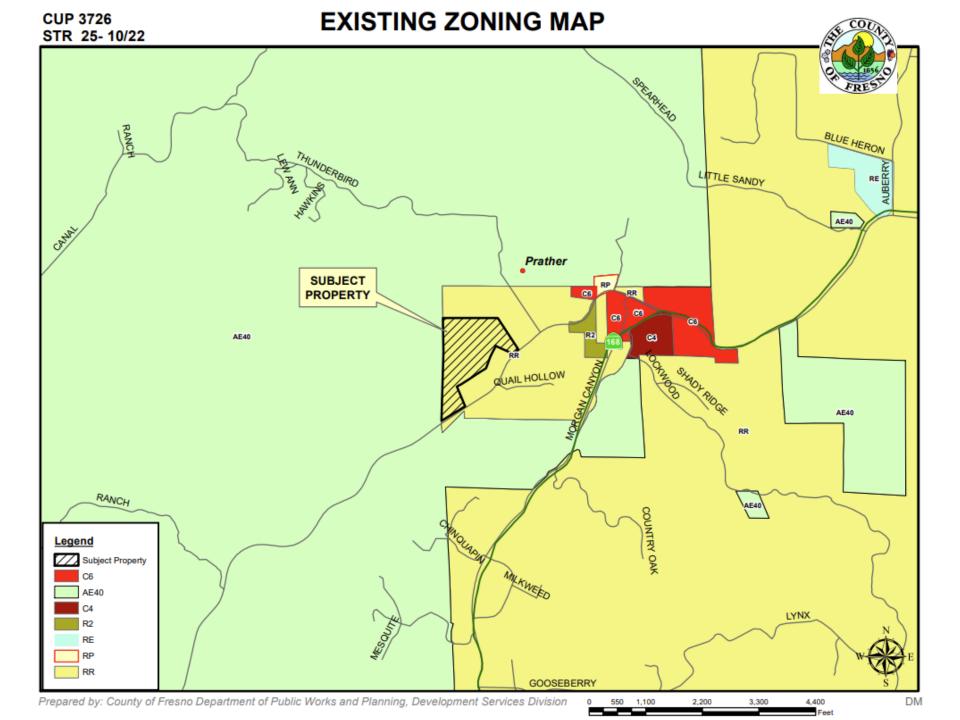


# DEPARTMENT of PUBLIC WORKS and PLANNING DEVELOPMENT SERVICES DIVISION



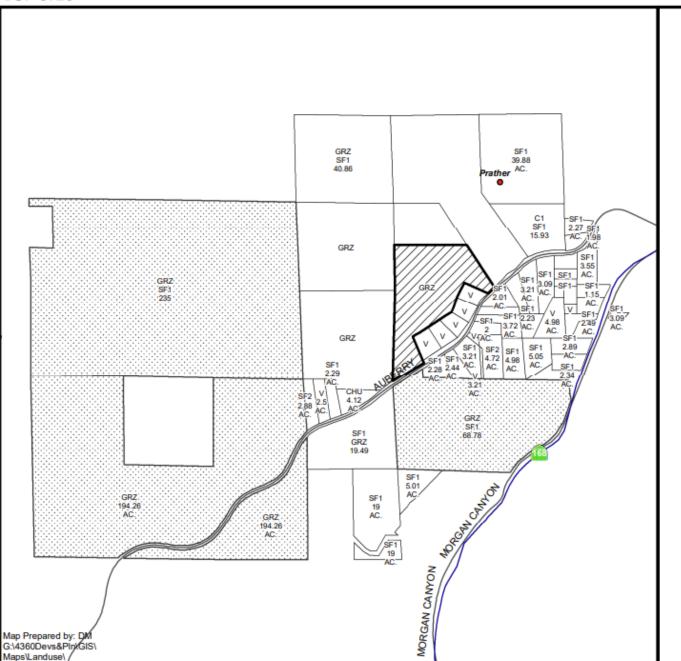






### **EXISTING LAND USE MAP**





#### LEGEND

C# - COMMERCIAL CHU - CHURCH GRZ - GRAZING SF#- SINGLE FAMILY RESIDENCE

V - VACANT

### LEGEND:

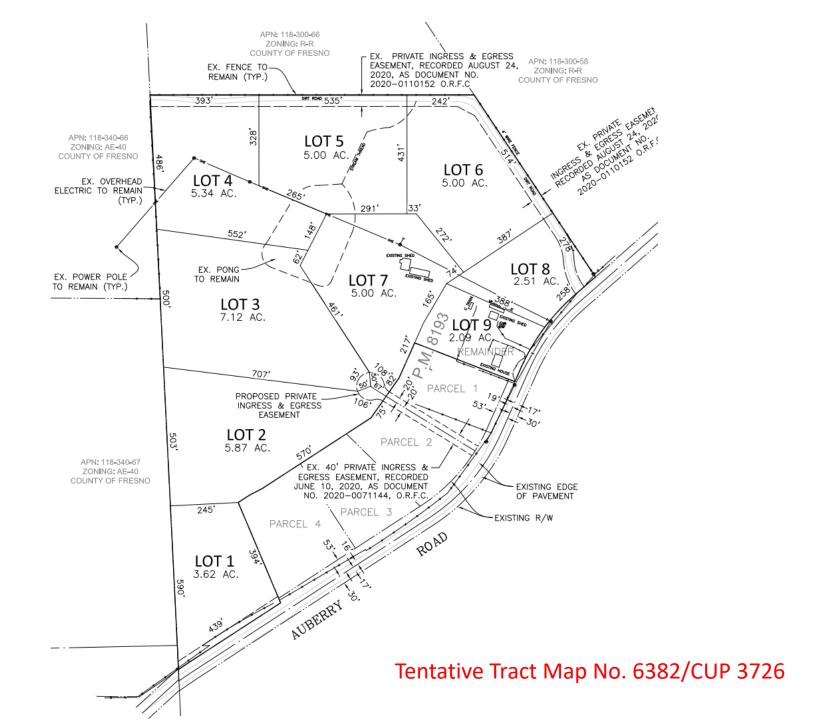
Subject Property

Ag Contract Land



345 690 2,070 2,760

Department of Public Works and Planning Development Sevices Division





**Looking West on Auberry Road** 



**Looking North on Auberry Road** 

Findings TTM 6382	Description	Findings Met
1	Tract Map is consistent with GP Policies.	YES
2	Site is suitable for the type and density of the development.	YES
3	No adverse effect on environment/wildlife and their habitat.	YES
4	No Adverse effect on public health.	YES
5	No conflict with easements acquired by public at large.	YES

Findings CUP 3726	Description	Findings Met
1	Size and shape of parcel is adequate.	YES
2	Streets and highways are adequate for use.	YES
3	No adverse effect on neighborhood.	YES
4	General Plan consistency.	YES
5	Conditions necessary for public health, safety, and general welfare.	YES



# DEPARTMENT of PUBLIC WORKS and PLANNING DEVELOPMENT SERVICES DIVISION



