

DEPARTMENT of PUBLIC WORKS and PLANNING DEVELOPMENT SERVICES DIVISION

John Muir

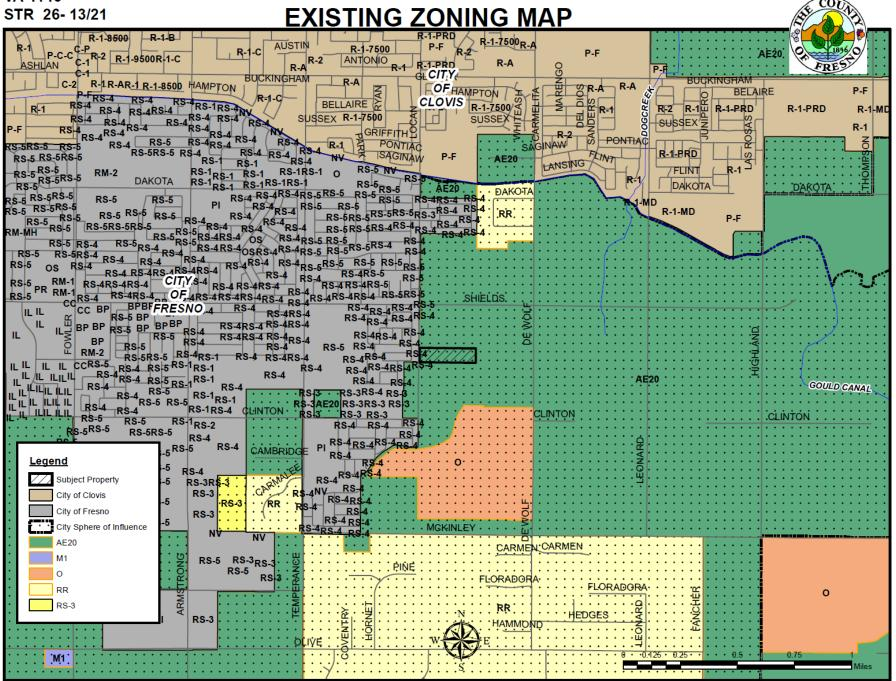
Wilderness

VA 4146

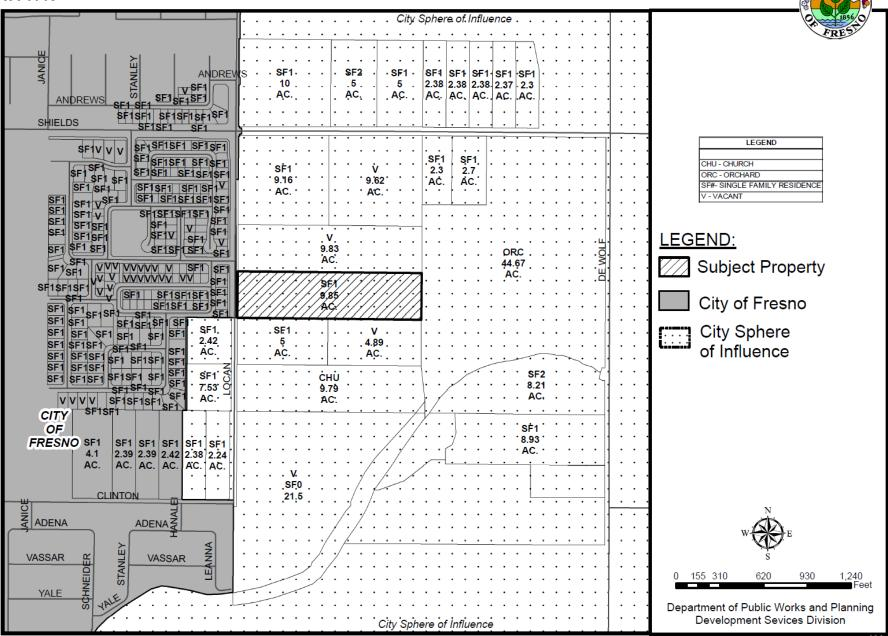


LOCATION MAP VA 4146 **ASHLAN** CITY OF CLOVIS DAKOTA CITY SHIELDS FRESNO CLINTON VICINITY MAP

0.5



EXISTING LAND USE MAP

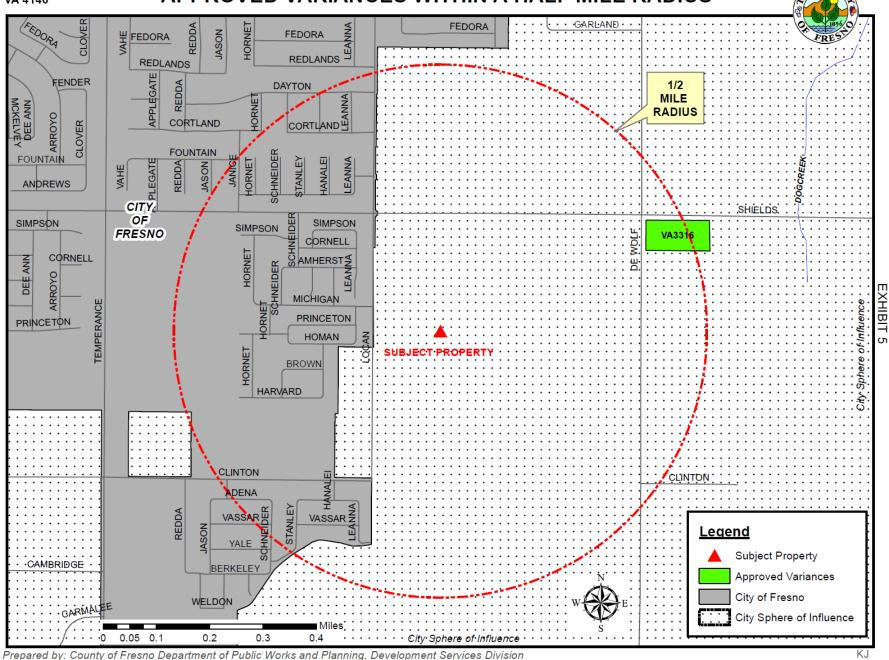


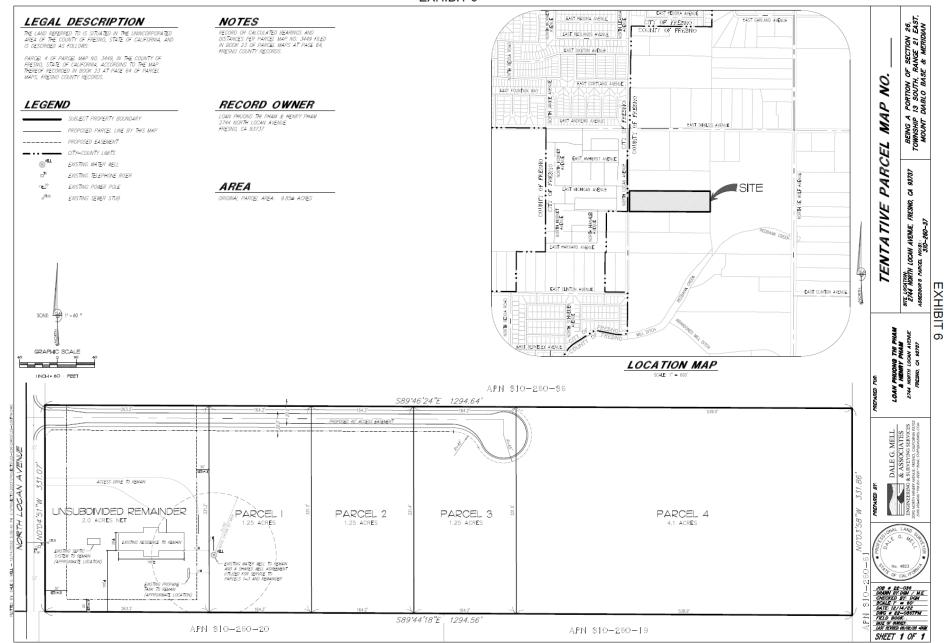


City of Fresno Opposed (Ex. 9)

- Growth Area (Southeast Development Area)
- Mixed Residential (Density Range: 8)
 - (60-units per acre)

APPROVED VARIANCES WITHIN A HALF MILE RADIUS







Property is:

Not a unique circumstance

Property is:

Not a unique circumstance

 Not deprived of property right enjoyed by others

Property is:

Not a unique circumstance

 Not deprived of property right enjoyed by others

 Variance would provide a "Special Privilege" not enjoyed by others

Findings	Description	Findings Met
1	Exceptional or extraordinary circumstances or conditions	NO
2	Necessary for the preservation and enjoyment of a substantial property right of the applicant	NO
3	No adverse effect on surrounding neighborhood	NO
4	Not contrary to the objectives of the General Plan	NO

Recommended Denial:

Not a unique circumstance

 Not deprived of property right enjoyed by others

 Variance would provide a "Special Privilege" not enjoyed by others