

County of Fresno

DEPARTMENT OF PUBLIC WORKS AND PLANNING STEVEN E. WHITE, DIRECTOR

DATE: October 3, 2023

TO: Department of Public Works and Planning, Attn: Steven E. White, Director

Department of Public Works and Planning, Attn: Bernard Jimenez,

Planning and Resource Management Officer

Development Services and Capital Projects, Attn: William M. Kettler,

Deputy Director

Development Services and Capital Projects, Attn: Chris Motta, Division Manager

Development Services and Capital Projects, Attn: Tawanda Mtunga,

Principal Planner

Development Services and Capital Projects, Current/Environmental

Planning, Attn: David Randall, Senior Planner

Development Services and Capital Projects, Policy Planning, Attn:

Mohammad Khorsand, Senior Planner

Development Services and Capital Projects, Zoning & Permit Review,

Attn: James Anders, Senior Planner/Daniel Gutierrez, Senior

Planner

Development Services and Capital Projects, Development Engineering,

Attn: Laurie Kennedy, Office Assistant III

Water and Natural Resources Division, Attn: Augustine Ramirez, Division Manager

Water and Natural Resources Division, Attn: Roy Jimenez, Senior Planner

Water and Natural Resources Division, Transportation Planning, Attn:

Hector Luna, Senior Planner/Darren Findley, Senior Engineering Technician/Brody Hines, Planner

Water and Natural Resources Division, Community Development, Attn:

Yvette Quiroga, Principal Planner

Design Division, Attn: Mohammad Alimi, Division Manager;

Erin Haagenson, Principal Staff Analyst

Resources Division, Attn: Daniel Amann, Interim Division Manger

Resources Division, Special Districts, Attn: Christopher Bump, Principal Staff Analyst,

Road Maintenance and Operations Division, Attn: Wendy Nakagawa,

Supervising Engineer

Department of Public Health, Environmental Health Division, Attn: Deep

Sidhu, Supervising Environmental Health Specialist; Kevin Tsuda,

Environmental Health Specialist;

Agricultural Commissioner, Attn: Melissa Cregan

Pacific Gas and Electric, Centralized Review Team, Attn: PGEPlanReview@pge.com Fresno County Fire Protection District, Attn: FKU.Prevention-Planning@fire.ca.gov

FROM: Alyce Alvarez, Planner

Development Services and Capital Projects Division

SUBJECT: Director's Review and Approval 4751

APPLICANT: Nick Tagas, 51 Wireless, LLC

DUE DATE: October 18, 2023

The Department of Public Works and Planning, Development Services and Capital Projects Division is reviewing the subject application proposing to allow a 25-foot Microwave Repeater Communications Tower and related facilities on a 76.62-acre parcel. The subject property is located within the AE-40 (Exclusive Agricultural, 40-acre minimum parcel size) Zone District.

The subject parcel is located on the north side of Trimmer Springs Road, northernly adjacent from the intersection with Burma Road, approximately 0.5-miles from Pine Flat Lake, approximately 15-miles northeast from the City of Sanger. (APN: 153-210-18) (2232 Trimmer Springs Road) (Sup. Dist.5).

The Department is also reviewing for environmental effects, as mandated by the California Environmental Quality Act (CEQA) and for conformity with plans and policies of the County.

Based upon this review, a determination will be made regarding conditions to be imposed on the project, including necessary on-site and off-site improvements.

We must have your comments by <u>October 18, 2023</u>. Any comments received after this date may not be used.

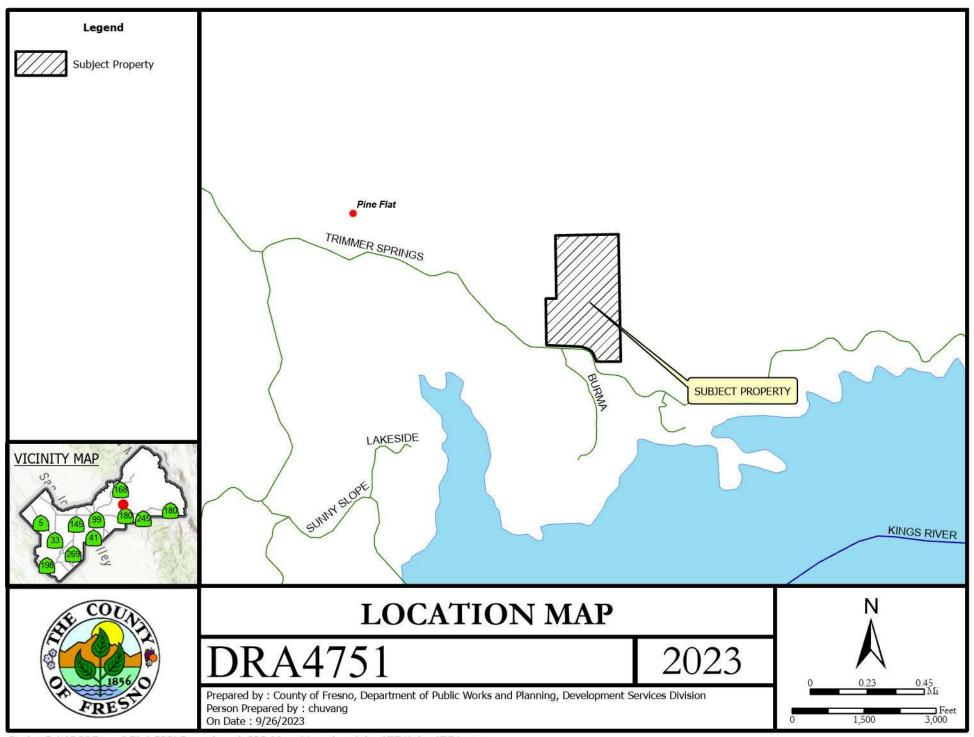
If you do not have comments, please provide a "NO COMMENT" response to our office by the above deadline (e-mail is also acceptable; see email address below).

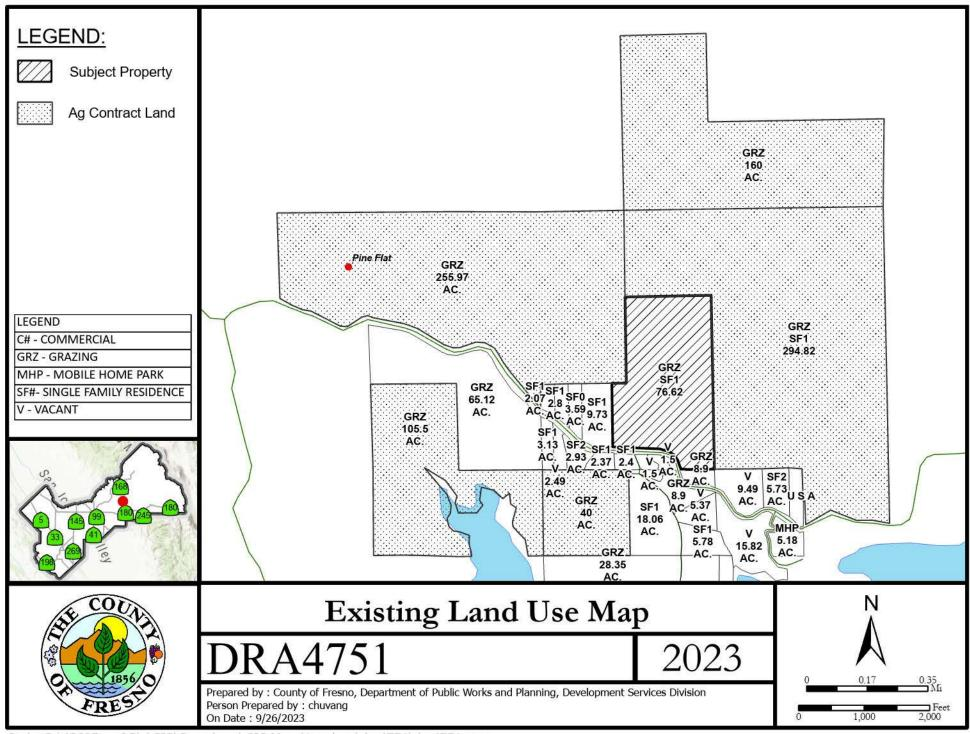
Please address any correspondence or questions related to environmental and/or policy/design issues to me, Alyce Alvarez, Planner, Development Services and Capital Projects Division, Fresno County Department of Public Works and Planning, 2220 Tulare Street, Sixth Floor, Fresno, CA 93721, or call (559) 600-9669, or email alyalvarez@fresnocountyca.gov

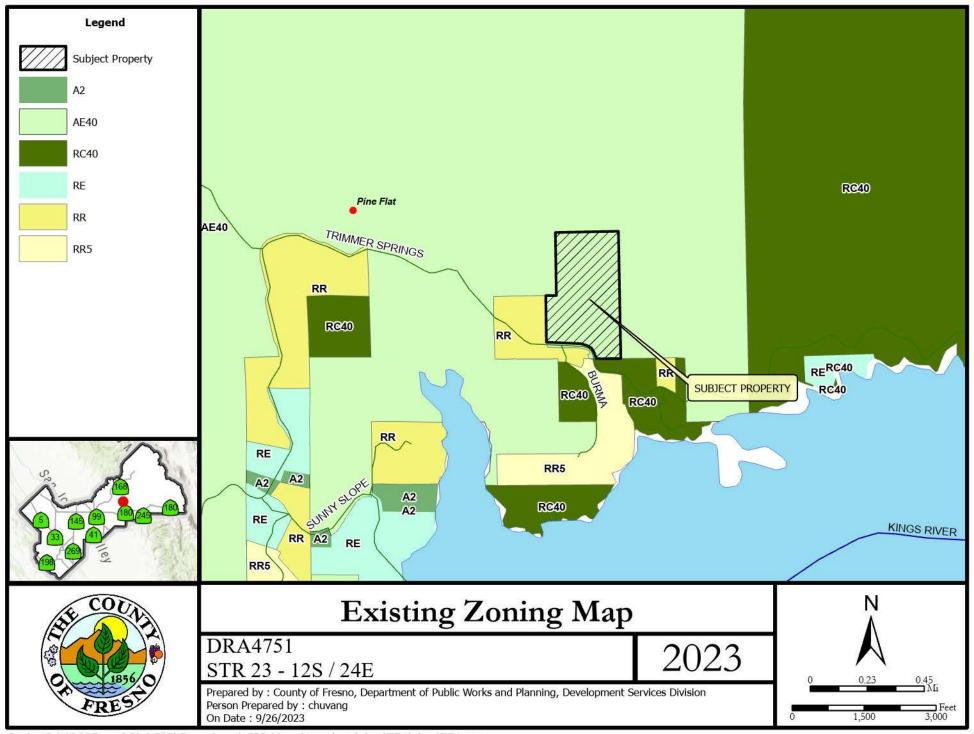
AA
G:\4360Devs&PIn\PROJSEC\PROJDOCS\DRA\4700-4799\4751\Routing\DRA 4751 Routing Ltr.doc

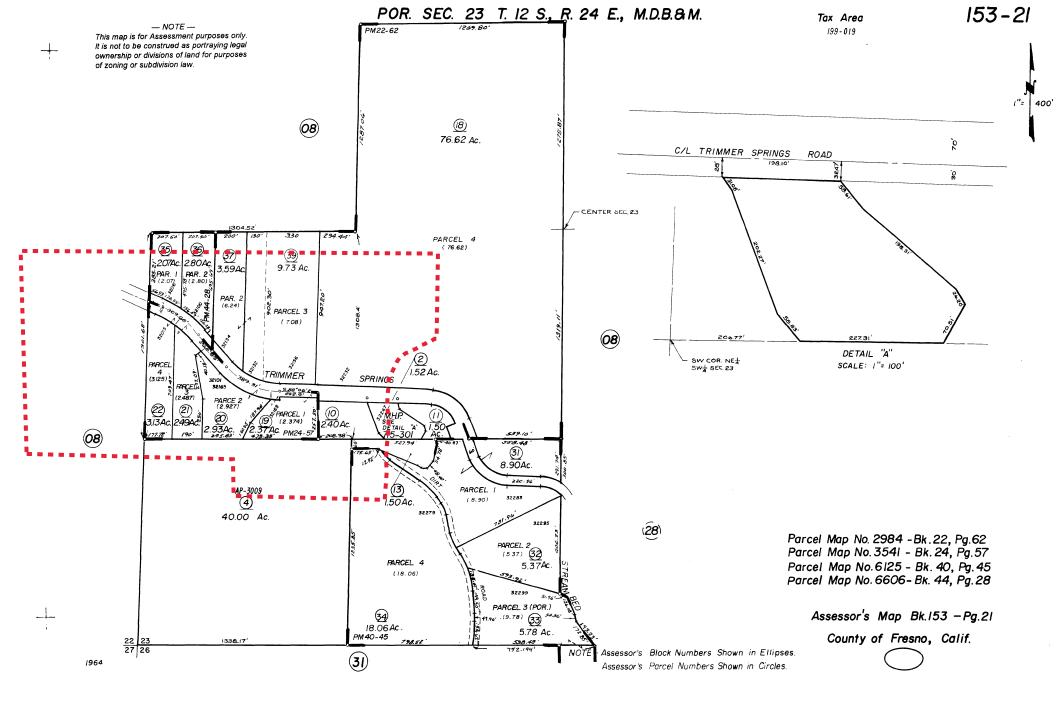
Activity Code (Internal Review): 2392

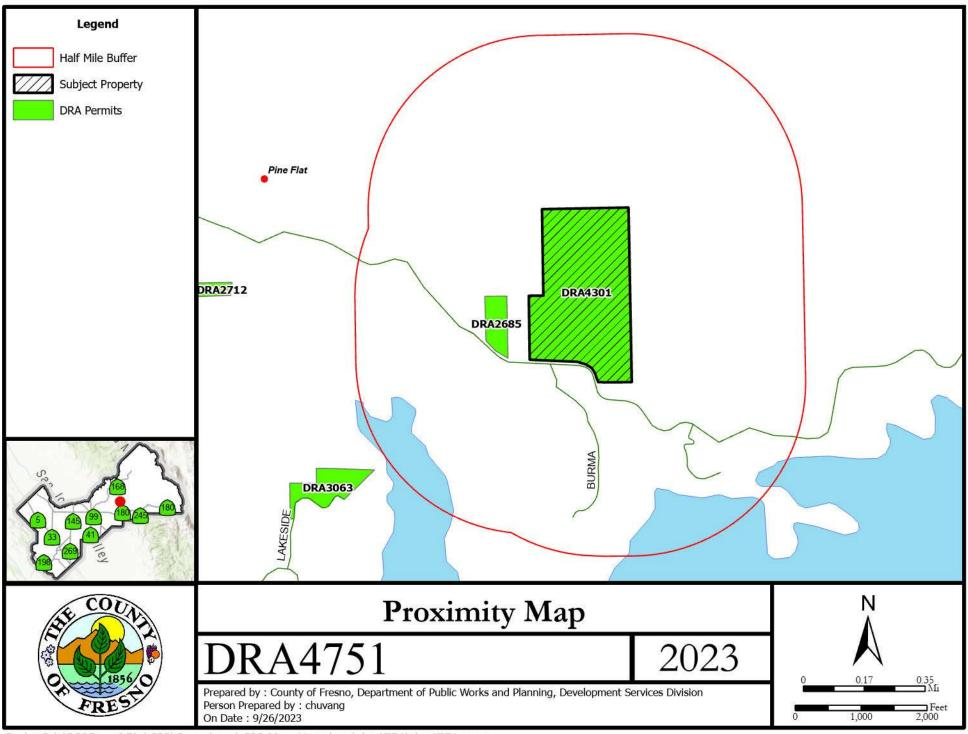
Enclosures













PINE FLAT LAKE MW REPEATER

32232 E. TRIMMER SPRINGS RD SANGER, CA 93657

At all services & grounding trenches, provide
"WARNING" tape at 12" below grade.

"CALL BEFORE YOU DIG"

811

PROJECT DESCRIPTION

A (N) TELESPAN UNMANNED TELECOMMUNICATION FACILITY CONSISTING OF INSTALLING:

- (N) 37'-6"X22'-0" (676 SQ FT) TELESPAN LEASE AREA
- (N) TELESPAN 25'-O' TALL MONOPOLE
- (N) STANDBY GENERATOR ON (N) CONCRETE PAD
- (N) Ø3' MICROWAVE DISH & (N) Ø4' MICROWAVE DISH
- (4) (N) ODU UNITS
- (N) UTILITY TO (N) SITE LOCATION

PROJECT INFORMATION

SITE NAME: PINE FLAT LAKE JURISDICTION: FRESNO COUNTY

COUNTY: FRESNO POWER: PG&E

APN: 153-210-18

SITE ADDRESS: 32232 E. TRIMMER SPRINGS RD

SANGER, CA 93657

CURRENT ZONING: -

CONSTRUCTION TYPE: I-B

APPLICANT:

LEASING CONTACT:

ZONING CONTACT:

OCCUPANCY TYPE: U, (UNMANNED COMMUNICATIONS FACILITY)

PROPERTY OWNER: SUSAN ADAMS

32232 EAST TRIMMER SPRINGS RD SANGER, CA 93657

TELESPAN COMMUNICATIONS LLC

3888 STATE ST, STE# 204

SANTA BARBARA, CA 93105

51 WIRELESS, LLC ATTN: JARED KEARSLEY

(209) 968-4315

51 WIRELESS, LLC

JARED.KEARSLEY@51 WIRELESS.NET

ATTN: JARED KEARSLEY (209) 968-4315

JARED.KEARSLEY@51 WIRELESS.NET

CONSTRUCTION CONTACT: ATTN: TIM COTTER

(805) 451-6283 TCOTTER@TSPAN.NET

TCOTTER @TSP AN.NE

LATITUDE: N 36° 52' 16.51" NAD 83 LONGITUDE: W 119° 19' 32.88" NAD 83

AMSL: $\pm 1,337$

VICINITY MAP



DRIVING DIRECTIONS

FROM: 3888 STATE ST, SANTA BARBARA, CA 93105 TO: 32232 E. TRIMMER SPRINGS RD, SANGER, CA 93657

1. HEAD WEST ON STATE ST TOWARD N LA CUMBRE RD

TURN RIGHT ONTO CALLE REAL
 TURN RIGHT ONTO CA-154 W/SAN MARCOS PASS RD

3. TURN RIGHT ONTO CA-154 W/SAN MARCOS PASS RD
4. AT THE TRAFFIC CIRCLE, TAKE THE 2ND EXIT AND STAY ON

CA-154 W/SAN MARCOS PASS RD

5 MERCE ONTO US_101 N VIA THE RAMP T

5. MERGE ONTO US-101 N VIA THE RAMP TO SANTA MARIA 6. MERGE ONTO US-101 N

7. USE THE RIGHT LANE TO TAKE THE CA-46 RAMP TO FRESNO/BAKERSFIELD

7. USE THE RIGHT LANE TO TAKE

8. TURN RIGHT ONTO CA-46 E

9. TURN LEFT TOWARD CA-41 N 10. CONTINUE ONTO CA-41 N

11. CONTINUE STRAIGHT TO STAY ON CA-41 N

12. USE THE RIGHT 2 LANES TO TAKE EXIT 128A TO MERGE ONTO

CA-180 E TOWARD KINGS CYN 13. TURN LEFT ONTO S PIEDRA RD

14. TURN RIGHT ONTO E TRIMMER SPRINGS RD

END AT: 32232 E. TRIMMER SPRINGS RD, SANGER, CA 93657

ESTIMATED TIME: 4 HOURS 28 MINUTES ESTIMATED DISTANCE: 261 MILES

CODE COMPLIANCE

ALL WORK & MATERIALS SHALL BE PERFORMED & INSTALLED IN ACCORDANCE WITH THE CURRENT EDITIONS OF THE FOLLOWING CODES AS ADOPTED BY THE LOCAL GOVERNING AUTHORITIES. NOTHING IN THESE PLANS IS TO BE CONSTRUED TO PERMIT WORK NOT CONFORMING TO THESE CODES:

2022 CALIFORNIA ADMINISTRATIVE CODE, PART 1, TITLE 24 C.C.R.

2022 CALIFORNIA BUILDING CODE (CBC), PART 2, VOLUME 1&2, TITLE 24 C.C.R.

(2021 INTERNATIONAL BUILDING CODE AND 2022 CALIFORNIA AMENDMENTS) 2022 CALIFORNIA ELECTRICAL CODE (CEC), PART 3, TITLE 24 C.C.R.

(2020 NATIONAL ELECTRICAL CODE AND 2022 CALIFORNIA AMENDMENTS)

2022 CALIFORNIA MECHANICAL CODE (CMC) PART 4, TITLE 24 C.C.R.

(2021 UNIFORM MECHANICAL CODE AND 2022 CALIFORNIA AMENDMENTS)

2022 CALIFORNIA PLUMBING CODE (CPC), PART 5, TITLE 24 C.C.R.

(2021 UNIFORM PLUMBING CODE AND 2022 CALIFORNIA AMENDMENTS)

2022 CALIFORNIA ENERGY CODE (CEC), PART 6, TITLE 24 C.C.R.

2022 CALIFORNIA FIRE CODE, PART 9, TITLE 24 C.C.R.

(2021 INTERNATIONAL FIRE CODE AND 2022 CALIFORNIA AMENDMENTS)
2022 CALIFORNIA GREEN BUILDING STANDARDS CODE, PART 11, TITLE 24 C.C.R.

2022 CALIFORNIA REFERENCED STANDARDS CODE, PART 12, TITLE 24 C.C.R. ANSI/EIA-TIA-222-H

ALONG WITH ANY OTHER APPLICABLE LOCAL & STATE LAWS AND REGULATIONS

DISABLED ACCESS REQUIREMENTS

0.2 MI

0.3 MI

23.9 MI

8.6 MI

0.3 MI

85.3 MI

0.2 MI

25.2 MI

276 FT

50.3 MI

33.6 MI

17.8 MI

8.5 MI

7.1 MI

THIS FACILITY IS UNMANNED & NOT FOR HUMAN HABITATION. DISABLED ACCESS & REQUIREMENTS ARE NOT REQUIRED IN ACCORDANCE WITH CALIFORNIA STATE BUILDING CODE, TITLE 24 PART 2, SECTION 11B-203.5

| | SHEET INDEX | | APPROVAL |
|-------|--------------------|-----|--------------|
| SHEET | DESCRIPTION | REV | |
| T-1 | TITLE SHEET | _ | RF |
| -1 | TOPOGRAPHIC SURVEY | _ | |
| C-2 | TOPOGRAPHIC SURVEY | _ | LEASING |
| A-1 | OVERALL SITE PLAN | _ | |
| A-2 | ENLARGED SITE PLAN | _ | ZONING |
| A-3 | EQUIPMENT PLAN | _ | |
| A-4 | ELEVATIONS | _ | CONSTRUCTION |
| A-5 | ELEVATIONS | _ | |
| I = 1 | ELECTRICAL PLAN | _ | TELESPAN |
| | | | |
| | | | |
| | | | |
| | | | |
| | | | |
| | | | |
| | | | |
| | | | |

PINE FLAT LAKE MW REPEATER

32232 E. TRIMMER SPRING RD SANGER, CA 93657

| | ISSUE | STATUS | S |
|---|----------|-------------|--|
| Δ | DATE | DESCRIPTION | BY |
| | 04/12/23 | ZD 90% | S.D. |
| | 04/13/23 | ZD 100% | S.D. |
| | 05/02/23 | CLIENT REV | S.D. |
| | 1 | I | ı |
| | | | _ |
| | | | , and the second |

DRAWN BY: S. DAVIS

CHECKED BY: S. SAVIG

APPROVED BY: DATE: 05/02/23



PRELIMINARY:
NOT FOR
CONSTRUCTION

KEVIN R. SORENSEN S4469

Telespon COMMUNICATIONS

SHEET TITLE:

TITLE SHEET

3888 STATE ST, STE# SANTA BARBARA, CA

T-1

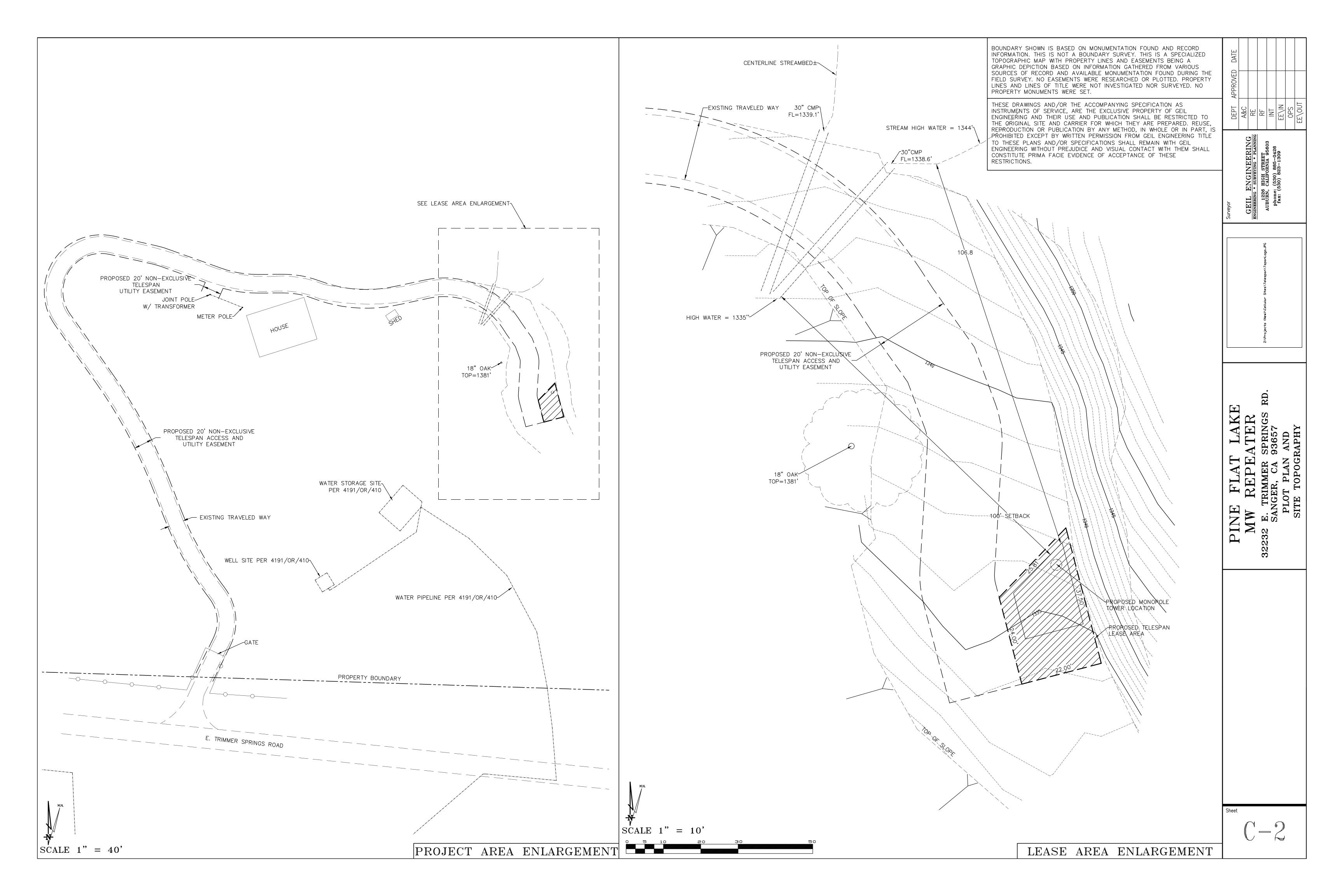
SHEET NUMBER:

DATE OF SURVEY: 04-05-23 BOUNDARY SHOWN IS BASED ON THESE DRAWINGS AND/OR THE ACCOMPANYING SPECIFICATION AS MONUMENTATION FOUND AND RECORD INSTRUMENTS OF SERVICE, ARE THE EXCLUSIVE PROPERTY OF GEIL SURVEYED BY OR UNDER DIRECTION OF: KENNETH D. GEIL, R.C.E. 14803 INFORMATION. THIS IS NOT A BOUNDARY SURVEY. ENGINEERING AND THEIR USE AND PUBLICATION SHALL BE RESTRICTED TO THE ORIGINAL SITE AND CARRIER FOR WHICH THEY ARE PREPARED. REUSE, THIS IS A SPECIALIZED TOPOGRAPHIC MAP WITH LOCATED IN THE COUNTY OF FRESNO. STATE OF CALIFORNIA PROPERTY LINES AND EASEMENTS BEING A REPRODUCTION OR PUBLICATION BY ANY METHOD, IN WHOLE OR IN PART, IS GRAPHIC DEPICTION BASED ON INFORMATION PROHIBITED EXCEPT BY WRITTEN PERMISSION FROM GEIL ENGINEERING TITLE **PROJECT** GATHERED FROM VARIOUS SOURCES OF RECORD BEARINGS SHOWN ARE BASED UPON MONUMENTS FOUND AND RECORD TO THESE PLANS AND/OR SPECIFICATIONS SHALL REMAIN WITH GEIL INFORMATION. THIS IS NOT A BOUNDARY SURVEY. AND AVAILABLE MONUMENTATION FOUND DURING ENGINEERING WITHOUT PREJUDICE AND VISUAL CONTACT WITH THEM SHALL THE FIELD SURVEY. NO EASEMENTS WERE CONSTITUTE PRIMA FACIE EVIDENCE OF ACCEPTANCE OF THESE ELEVATIONS SHOWN ON THIS PLAN ARE BASED UPON U.S.G.S. N.A.V.D. 88 RESEARCHED OR PLOTTED. PROPERTY LINES AND RESTRICTIONS. LINES OF TITLE WERE NOT INVESTIGATED NOR DATUM. ABOVE MEAN SEA LEVEL. SURVEYED. NO PROPERTY MONUMENTS WERE N.G.V.D. 1929 CORRECTION: SUBTRACT 2.93' FROM ELEVATIONS SHOWN. CONTOUR INTERVAL: 1' ENGINEERING

• * SURVEYING * PLANNING

26 HIGH STREET

N, CALIFORNIA 95603 CONTRACTOR IS RESPONSIBLE TO VERIFY LEASE AREA PRIOR TO CONSTRUCTION. ASSESSOR'S PARCEL NUMBER: 153-310-06 GONG LANE OWNER(S): SUSAN ADAMS 32232 EAST TRIMMER SPRINGS ROAD GEIL E SANGER, CA 93657 VICINITY MAP SANGER, CA Geil Engineering Engineering * Surveying * Planning 1226 High Street Auburn, California 95603-5015 Phone: (530) 885-0426 * Fax: (530) 823-1309 TeleSpan Communications, LLC Project Name: Pine Flat Lake MW Repeater PROPERTY BOUNDARY Project Site Location: 32232 East Trimmer Springs Road Sanger, CA 93657 Fresno County 04 - 05 - 23Date of Observation: Equipment/Procedure Used to Obtain Coordinates: Trimble Geo XT post processed with Pathfinder Office software. Type of Antenna Mount: Proposed Monopole Tower Latitude: N 36° 52' 16.51" (NAD83) N 36° 52' 16.69" (NAD27) Longitude: W 119° 19' 32.88" (NAD83) W 119° 19' 29.43" (NAD27) ELEVATION of Ground at Structure (NAVD88) 1337' AMSL CERTIFICATION: I, the undersigned, do hereby certify elevation listed above is based on a field survey done under my supervision and that the accuracy of those elevations meet or exceed 1—A Standards as defined in the FAA ASAC Information Sheet 91:003, and that they are true and accurate to the best of my knowledge and belief. Kenneth D. Geil California RCE 14803 Lease Area Description All that certain lease area being a portion of Parcel 4 as is shown on that certain Parcel Map filed for record at Book 22 of Parcel Maps at Page 62, Official Records of Fresno County and being located in the SW 1/4 of Section 23, Township 12 South, Range 24 East M.D.B. & M. being more particularly described as follows: Commencing at a 3/4" iron pipe monument(LS2737) set at the Southwest corner of said Parcel 4, from PINE MW which a similar monument at the Southeast corner of Parcel 3 bears South 82°30'11" West 329.37 feet: thence from said point of commencement North 65°32'25" East 643.15 feet to the True Point of Beginning; thence from said point of beginning North 75°21'33" East 22.00 feet; thence North 14°38'27" West 37.50 feet; thence South 43°49'28" West 25.81 feet; thence South 14°38'27" East 24.00 feet to the point of beginning. Together with a non-exclusive easement for access and utility purposes twenty feet in width the APN: 153-210-18 centerline of which is described as follows: Beginning at a point which bears South 75°21'33" West 10.00 feet from the most Southerly corner of the above described lease area and running thence North 14°38'27" West 27.65 feet; thence through a tangent curve to the right having a central radius of 20.00 feet and running through an arc distance of 6.30 feet; thence tangent to the last curve North 03°25'04" APN: 153-210-36 East 33.18 feet; thence through a tangent curve to the left having a central radius of 20.00 feet and APN: 153-210-37 APN: 153-210-39 1 running through an arc distance of 8.27 feet; thence tangent to the last curve North 20°16'20" West 14.75 feet; thence North 35°19'56" West 17.84 feet; thence North 33°18'07" West 7.26 feet; thence through a tangent curve to the left having a central radius of 85.00 feet and running through an arc SEE PROJECT AREA distance of 102.03 feet; thence tangent to the last curve South 77°55'12" West 34.81 feet; thence through a tangent curve to the right having a central radius of 150.00 feet and running through an arc ENLARGEMENT distance of 84.78 feet; thence tangent to the last curve North 69°41'48" West 2.45 feet; thence through a tangent curve to the left having a central radius of 100.00 feet and running through an arc distance of 35.99 feet; thence tangent to the last curve South 89°40'58" West 26.61 feet; thence through a tangent curve to the right having a central radius of 125.00 feet and running through an arc distance of 43.66 feet to a point hereafter defined as Point "A"; thence tangent to the last curve North 70°18'25" West 60.00 feet; thence through a tangent curve to the left having a central radius of 100.00 feet and running through an arc distance of 12.22 feet; thence tangent to the last curve North 77°18'25" West 46.77 feet; thence through a tangent curve to the left having a central radius of 51.00 feet and running through an arc distance of 122.84 feet; thence tangent to the last curve South 35°18'56" East 76.59 feet; thence through a tangent curve to the right having a central radius of 530.00 feet and running through an arc distance of 130.32 feet; thence tangent to the last curve South 21°13'36" East 33.21 feet; thence through a tangent curve to the left having a central radius of 350.00 feet and running through an arc distance of 92.26 feet; thence tangent to the last curve South 36°19'46" East 5.93 feet; PROPERTY BOUNDARY thence through a tangent curve to the right having a central radius of 50.00 feet and running through - EAST TRIMMER SPRINGS ROAD an arc distance of 55.48 feet; thence tangent to the last curve South 26°11'04" West 42.2 feet more or CENTERLINE UTILITY EASEMENT less to the public right of way more commonly known as East Trimmer Springs Road. PER 3176/OR/616 Also together with a non-exclusive easement for utility purposes twenty feet in width the centerline of which is described as follows: Beginning at Point "A" as previously defined and running thence South 23°51'18" West 21.1 feet more or less to the existing joint utility pole. PROPERTY BOUNDARY SCALE 1" = 200' OVERALL SITE PLAN





OVERALL SITE PLAN 1"=200'-0" 1,000'

PINE FLAT LAKE MW REPEATER

32232 E. TRIMMER SPRING RD SANGER, CA 93657

| ISSUE | STATUS | S |
|----------|-------------|------|
| DATE | DESCRIPTION | BY |
| 04/12/23 | ZD 90% | S.D. |
| 04/13/23 | ZD 100% | S.D. |
| 05/02/23 | CLIENT REV | S.D. |
| _ | _ | _ |
| _ | _ | _ |
| _ | _ | _ |
| | | |

DRAWN BY: S. DAVIS
CHECKED BY: S. SAVIG

APPROVED BY: -

OATE: 05/02/23



PRELIMINARY:
NOT FOR
CONSTRUCTION

KEVIN R. SORENSEN S4469

Telespon Communications

3888 STATE ST, STE# 204 SANTA BARBARA, CA 93105

SHEET TITLE:

OVERALL SITE PLAN

SHEET NUMBER:

NOTICE NEW MONOPOLE TO BE DESIGNED AND ANALYZED BY OTHERS. STREAMLINE ENGINEERING & DESIGN INC. IS NOT RESPONSIBLE FOR THE EVALUATION OF THE NEW POLE, BASE PLATE, ANCHOR BOLTS, FOUNDATION OR ANTENNA/RRU MOUNT FRAMING & CONNECTIONS FOR THE NEW LOADING CONDITIONS. PROPOSED 20'-0" NON-EXCLUSIVE TELESPAN UTILITY EASEMENT (E) WATER WAY — (N) U/G POWER & TELCO CONDUIT ROUTE, ±445'-4" (E) HIGH WATER MARK (E) JOINT POLE & (N) TELESPAN POWER & FIBER P.O.C. -EXISTING TRAVELED WAY -METER POLE (E) HOUSE (N) 20-0" NON-EXCLUSIVE TELESPAN ACCESS AND -UTILITY EASEMENT 100'/ SETBACK (E) OAK TREE (N) TELESPAN 25'-0" TALL MÓNOPOLE W/ (N) Ø3' MICROWAVE DISH & (N) Ø4' MICROWAVE DISH (N) 37'-6"X22'-0" (676 SQ FT) TELESPAN LEASE AREA (N) 20'-0" NON-EXCLUSIVE - TELESPAN ACCESS AND UTILITY EASEMENT SEE EQUIPMENT PLAN SHEET A-3WATER STORAGE SITE PER 4191/OR/410 -- EXISTING TRAVELED WAY WATER PIPELINE PER 4191/OR/410 – ENLARGED SITE PLAN 1"=20'-0"

PINE FLAT LAKE MW REPEATER

32232 E. TRIMMER SPRING RD SANGER, CA 93657

| | ISSUE | STATUS | S |
|----------|----------|-------------|------|
| Δ | DATE | DESCRIPTION | BY |
| | 04/12/23 | ZD 90% | S.D. |
| | 04/13/23 | ZD 100% | S.D. |
| | 05/02/23 | CLIENT REV | S.D. |
| | _ | _ | _ |
| | _ | _ | _ |
| | _ | _ | _ |

DRAWN BY: S. DAVIS

CHECKED BY: S. SAVIG

APPROVED BY: -

DATE: 05/02/23

STEAMULE ENGINE ENGINE BAY, CA 95746

Contact: Kevin Sorensen Phone: 916-660-1930

E-Mail: kevin@streamlineeng.com Fax: 916-660-1941

SEPLANS AND SPECIFICATIONS, AS INSTRUMENTS OF SERVICE, ARE AND SHALL REMAIN THE PROPERTY OF STREAMUNE AND SHALL REMAIN THE PROPERTY OF STREAMUNE

PRELIMINARY:
NOT FOR
CONSTRUCTION

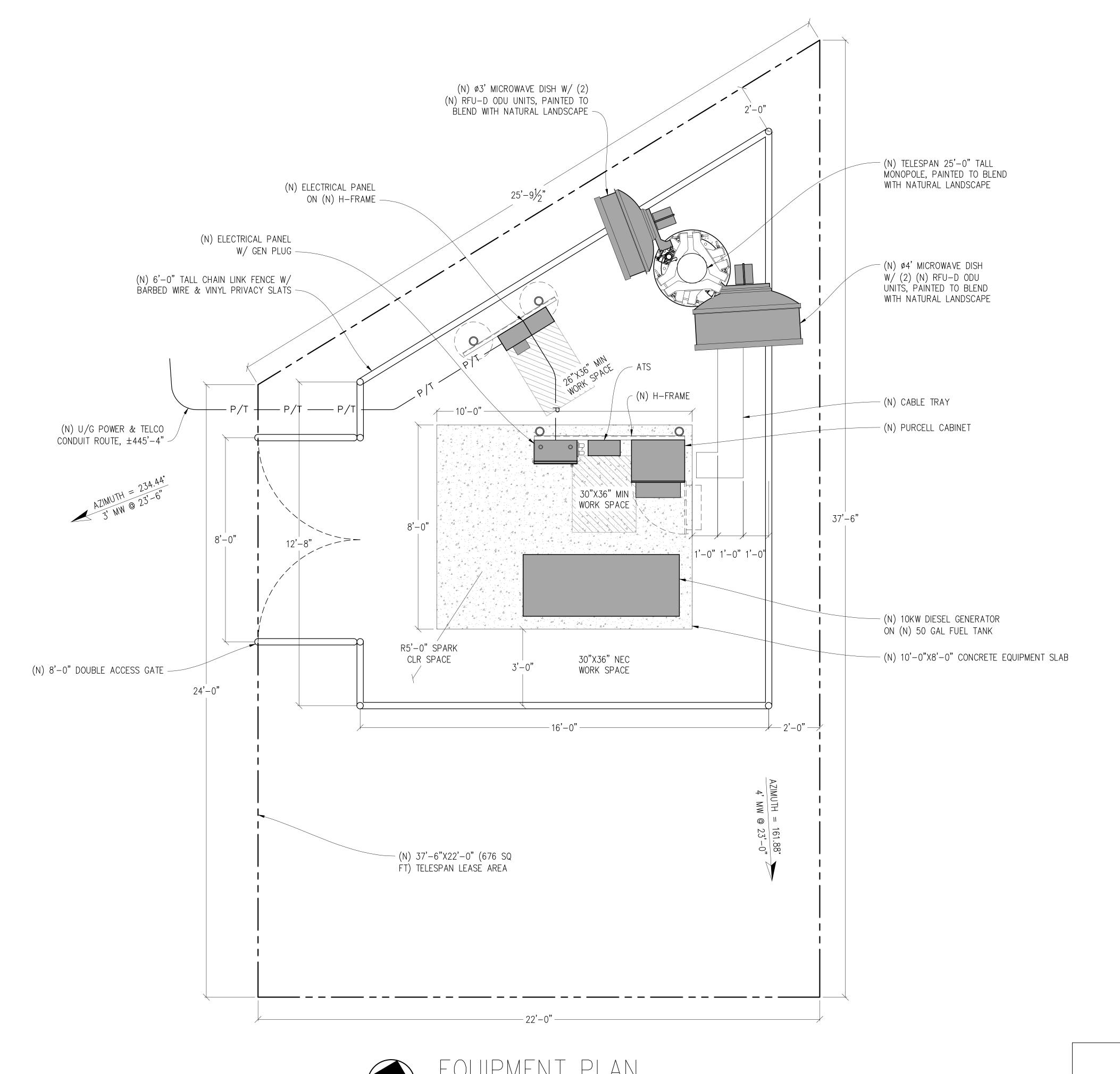
KEVIN R. SORENSEN S4469

TeleSpon COMMUNICATIONS

3888 STATE ST, STE# 204 SANTA BARBARA, CA 93105

SHEET TITLE:
ENLARGED
SITE PLAN

SHEET NUMBER:



NOTICE

NEW MONOPOLE TO BE DESIGNED AND ANALYZED BY OTHERS. STREAMLINE ENGINEERING & DESIGN INC. IS NOT RESPONSIBLE FOR THE EVALUATION OF THE NEW POLE, BASE PLATE, ANCHOR BOLTS, FOUNDATION OR ANTENNA/RRU MOUNT FRAMING & CONNECTIONS FOR THE NEW LOADING CONDITIONS.

PINE FLAT LAKE MW REPEATER

32232 E. TRIMMER SPRING RD SANGER, CA 93657

| | ISSUE | STATUS | S |
|------------------------|----------|-------------|------|
| $\overline{\triangle}$ | DATE | DESCRIPTION | BY |
| | 04/12/23 | ZD 90% | S.D. |
| | 04/13/23 | ZD 100% | S.D. |
| | 05/02/23 | CLIENT REV | S.D. |
| | _ | | _ |
| | | | _ |
| | _ | _ | _ |

DRAWN BY: S. DAVIS

CHECKED BY: S. SAVIG

APPROVED BY: -

DATE: 05/02/23



PRELIMINARY:
NOT FOR
CONSTRUCTION

KEVIN R. SORENSEN S4469

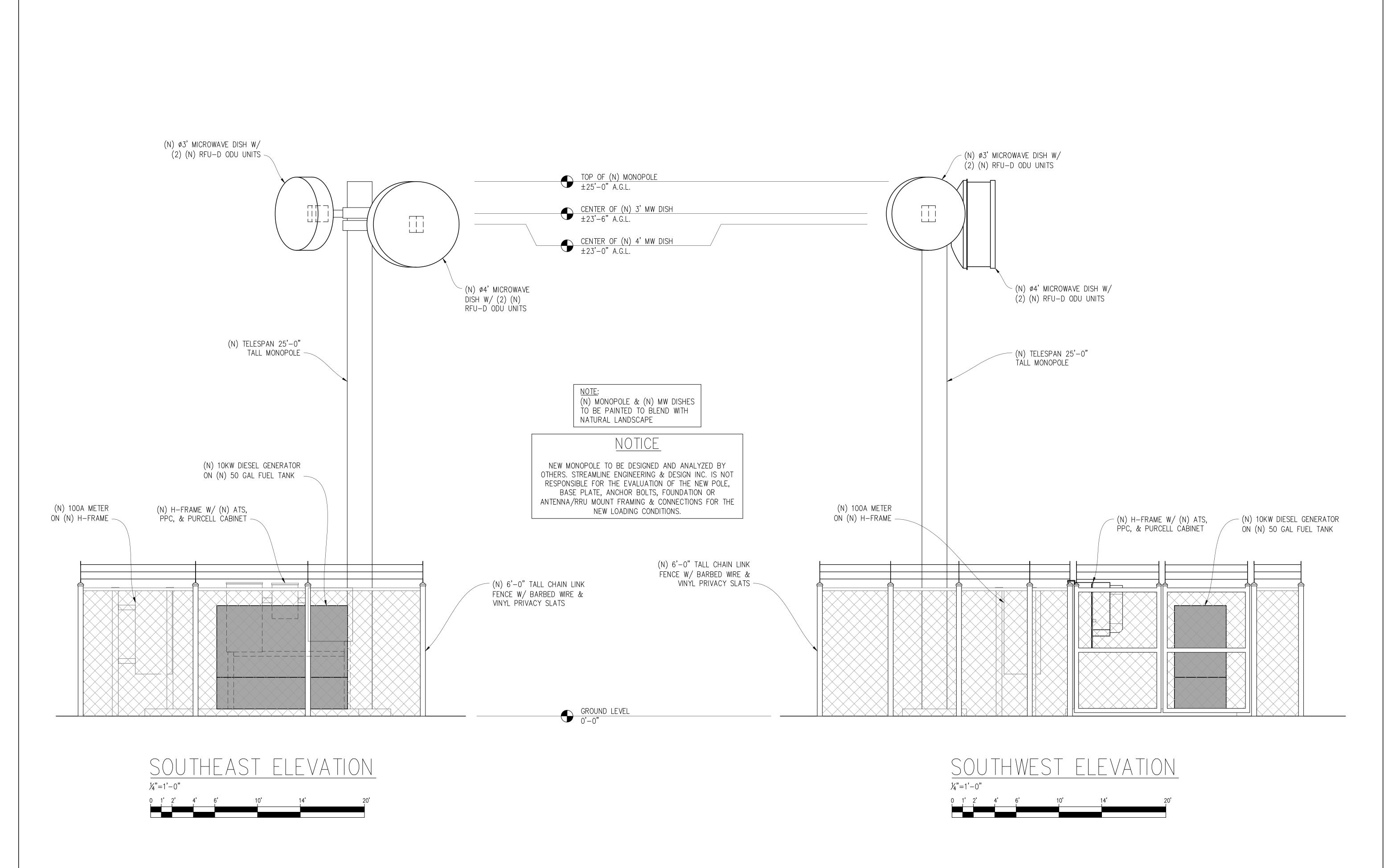
Telespon COMMUNICATIONS

3888 STATE ST, STE# 204 SANTA BARBARA, CA 93105

SHEET TITLE:

EQUIPMENT PLAN

SHEET NUMBER:



PINE FLAT LAKE MW REPEATER

32232 E. TRIMMER SPRING RD SANGER, CA 93657

| | ISSUE | STATUS | \mathcal{O} |
|---|----------|-------------|---------------|
| 7 | DATE | DESCRIPTION | BY |
| | 04/12/23 | ZD 90% | S.D. |
| | 04/13/23 | ZD 100% | S.D. |
| | 05/02/23 | CLIENT REV | S.D. |
| | _ | _ | - |
| | _ | _ | _ |
| | _ | _ | _ |

DRAWN BY: S. DAVIS

CHECKED BY: S. SAVIG

APPROVED BY: -

DATE: 05/02/23

STEAMULING ENGINE ENGLING

CANTILDESIGN, Suite E Granite Bay, CA 95746

Contact: Kevin Sorensen Phone: 916-660-1930

E-Mail: kevin@streamlineeng.com Fax: 916-660-1941

HESEPLANS AND SPECIFICATIONS, AS INSTRUMENTS OF SERVICE, ARE AND SHALL REMAIN THE PROPERTY OF STREAMLINE

PRELIMINARY:
NOT FOR
CONSTRUCTION

KEVIN R. SORENSEN S4469

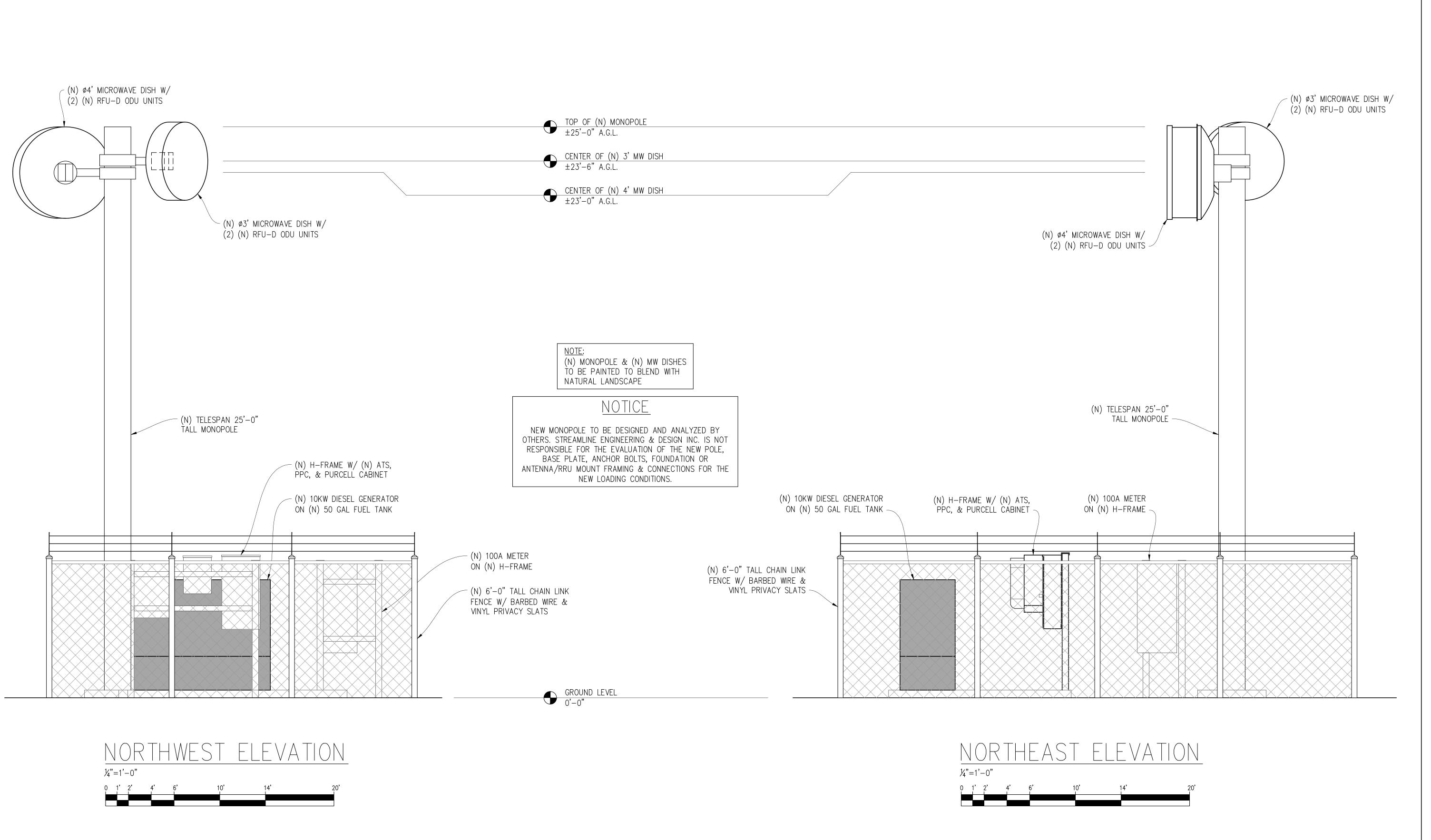
Telespan

3888 STATE ST, STE# 204 SANTA BARBARA, CA 93105

SHEET TITLE:

ELEVATIONS

SHEET NUMBER:



PINE FLAT LAKE MW REPEATER

32232 E. TRIMMER SPRING RD SANGER, CA 93657

| | ISSUE | STATUS | S |
|---|----------|-------------|-------|
| _ | DATE | DESCRIPTION | BY |
| | 04/12/23 | ZD 90% | S.D. |
| | 04/13/23 | ZD 100% | S.D. |
| | 05/02/23 | CLIENT REV | S.D. |
| | _ | _ | _ |
| | _ | _ | _ |
| | _ | _ | _ |

DRAWN BY: S. DAVIS

CHECKED BY: S. SAVIG

APPROVED BY: —

DATE: 05/02/23

STEAMULING STORY Suite E Granite Bay, CA 95746
Contact: Kevin Sorensen Phone: 916-660-1930
E-Mail: kevin@streamlineeng.com Fax: 916-660-1941

THESE PLANS AND SPECIFICATIONS, AS INSTRUMENTS OF SERVICE, ARE AND SHALL REMAIN THE PROPERTY OF STREAMLINE ENGINEERING AND DESIGN INC. WHETHER THE PROJECTS FOR WHICH THEY PROJECTS WITH OUT PRIOR DRAWINGS AND SPECIFICATIONS SHALL NOT BE USED BY ANY PERSON OR ENTITY ON OTHER PROJECTS WITH OUT PRIOR

PRELIMINARY: NOT FOR CONSTRUCTION

KEVIN R. SORENSEN S4469

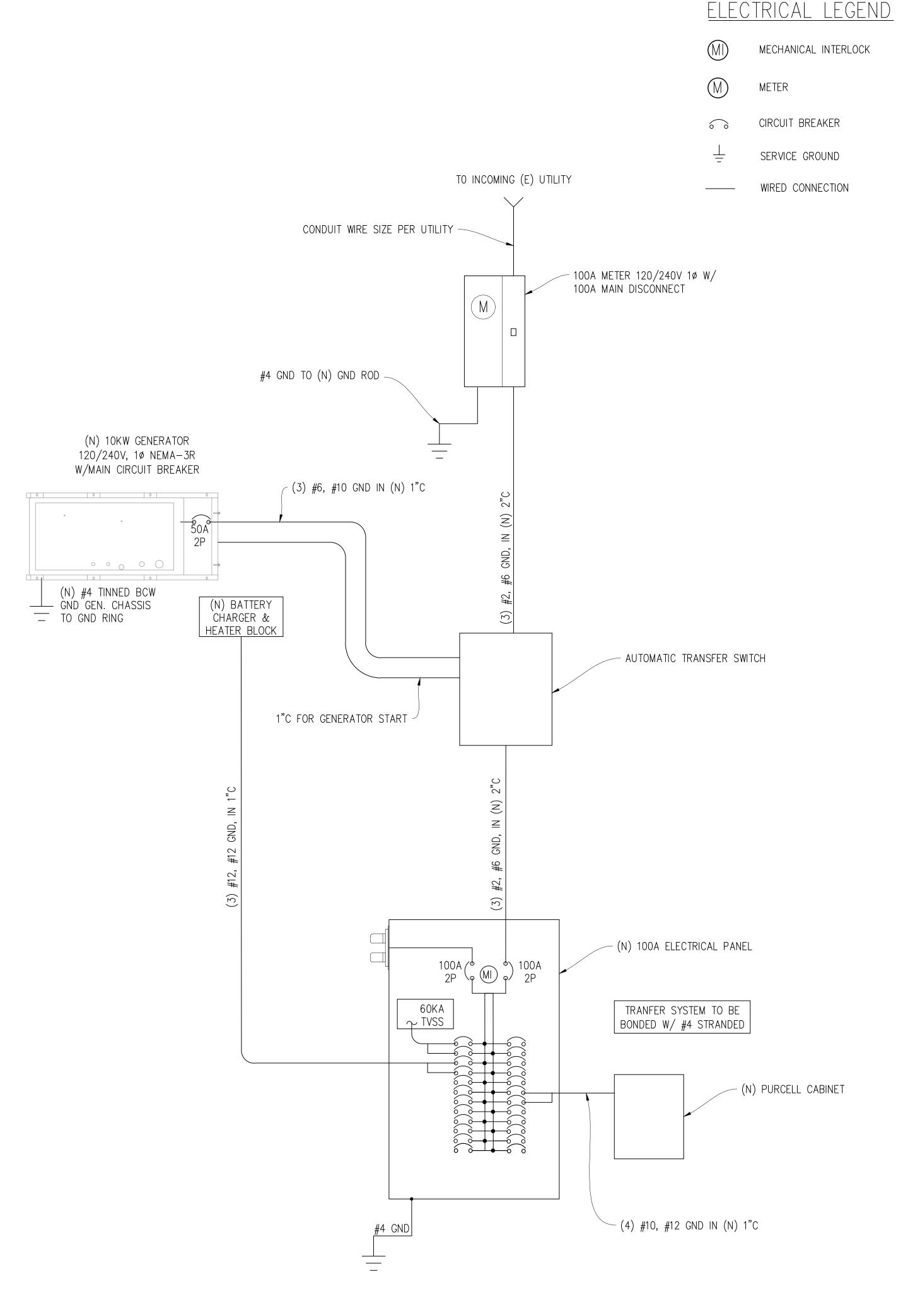
Telespan

3888 STATE ST, STE# 204 SANTA BARBARA, CA 93105

SHEET TITLE:

ELEVATIONS

SHEET NUMBER:



ELECTRICAL LABELING REQUIREMENTS

- 1. CONTRACTOR SHALL LABEL ALL ELECTRICAL DEVICES INSTALLED OR ALTERED PURSUANT TO THIS CONTRACT PER THE FOLLOWING. LABELS SHALL BE PERMANENT BLACK ON WHITE PEEL & STICK LABEL MAKER TYPE FOR ALL SWITCH & OUTLET PLATES, CONDUITS AND CEILING FIXTURES, AND SHALL BE PHENOLIC TAG TYPE FOR PANELS, XFMR'S, PULL BOXES, ETC.; PHENOLIC TAGS SHALL BE RED IN COLOR WHERE BACKED UP BY GENERATOR
- 2. ALL PANELS, XFMR's AND PULL BOXES SHALL BE LABELED WITH DEVICE 'NAME', VOLTAGE(S), RATING FOR XFMR's, AND "FED FROM" DATA.
- 3. ALL SWITCH & OUTLET PLATES SHALL BE LABELED WITH "FED FROM" CIRCUIT DATA (PANEL NAME & CIRCUIT#); ALL GANG SWITCHES SHALL BEAR SWITCH NUMBERS BEGINNING W/#1 ON LEFT OF THE MAIN LIGHTING SWITCH FOR EACH ROOM FOR COORDINATION W/FIXTURE LABELS.
- 4. ALL (N) OR RETROFITTED LIGHTING FIXTURES SHALL BE LABELED WITH THE "FED FROM" DATA (SWITCH#)
- 6. "FED FROM: DATA = $\langle panel name \rangle \langle brkr \# \rangle$ EG: "PANEL X/1,3,5")

ELECTRICAL NOTES

- 1. ALL ELECTRICAL WORK SHALL CONFORM TO THE 2019 CEC AS WELL AS ALL ADOPTED STANDARDS, APPLICABLE STATE AND LOCAL CODES.
- 2. CONTRACTOR SHALL FURNISH AND INSTALL ALL CONDUIT, CONDUCTORS, PULL BOXES, TRANSFORMER PADS, POLE RISERS, AND PERFORM ALL TRENCHING AND BACKFILLING REQUIRED IN THE PLANS.
- 3. ALL ELECTRICAL ITEMS SHALL BE U.L. APPROVED OR LISTED AND PROCURED PER PLAN SPECIFICATIONS.
- 4. ALL CIRCUIT BREAKERS, FUSES, AND ELECTRICAL EQUIPMENT SHALL HAVE AN INTERRUPTION RATING NOT LESS THAN THE MAXIMUM SHORT CIRCUIT CURRENT TO WHICH THEY MAY BE SUBJECTED WITH A MINIMUM OF 10,000 A.I.C. OR AS REQUIRED.
- 5. THE ENTIRE ELECTRICAL INSTALLATION SHALL BE GROUNDED AS REQUIRED BY ALL APPLICABLE CODES.
- 6. ELECTRICAL WIRING SHALL BE COPPER #12 AWG MIN WITH TYPE THHN, THWN-2 OR THW-2, INSULATION RATED FOR 90°C DRY OR 70°C WET.
- 7. ALL OUTDOOR EQUIPMENT SHALL HAVE NEMA 3R ENCLOSURE.
- 8. ALL BURIED WIRE SHALL RUN THROUGH SCHEDULE 40 PVC CONDUIT UNLESS
- OTHERWISE NOTED.

 9. A GROUND WIRE IS TO BE PULLED IN ALL CONDUITS.
- 10. WHERE ELECTRICAL WIRING OCCURS OUTSIDE A STRUCTURE AND HAS THE POTENTIAL FOR EXPOSURE TO WEATHER, WIRING SHALL BE IN WATERTIGHT GALVANIZED RIGID STEEL OR FLEXIBLE CONDUIT.
- 11. WHERE PLANS CALL FOR A NEW ELECTRICAL SERVICE, PRIOR TO SUBMITTING BID, CONTRACTOR SHALL VERIFY PLAN DETAILS WITH THE UTILITY'S SERVICE PLAN & REQ'MTS INCLUDING SERVICE VOLTAGE, METER LOCATION, MAIN DISCONNECTING MEANS, AND AIC REQ'MT, AND SHALL OBTAIN CLARIFICATION FROM THE PROJECT ENGINEER ON ANY DEVIATIONS FOUND IN THESE PLANS.
- 12. WHERE THESE PLANS SHOW A DC POWER PLANT, THE INSTALLATION OPERATING AT LESS THAN 50 VDC UNGROUNDED, 2—WIRE, SHALL COMPLY WITH ARTICLE 720, AS FOLLOWS:
- A. POWER PLANT SHALL BE SUPPLIED BY THE WIRELESS CARRIER AS A PULL-TAG ITEM AND INSTALLED BY THE CONTRACTOR.
- B. CONDUCTORS SHALL NOT BE SMALLER THAN #12 AWG COPPER MIN, CONDUCTORS FOR BRANCH CIRCUITS SUPPLYING MORE THAN ONE APPLIANCE SHALL BE 10 AWG CU MIN; CONTRACTOR SHALL SIZE CONDUCTORS BASED ON MFGR'S DATA FOR THE APPLIANCES SERVED.
- C. THERE ARE NO DC RECEPTACLES OR LUMINARIES ALLOWED ON THIS PROJECT. ALL CIRCUITS SHALL ORIGINATE AT AN INTEGRATED DOUBLE LUG TAP OR SOCKET TERMINATION ON AN INTEGRATED DC CIRCUIT BREAKER AT AN INDIVIDUAL RECTIFIER MODULE AND TERMINATE AT THE SPECIALIZED LUG ON THE RESPECTIVE APPLIANCE AS A SINGLE RUN OF WIRE WITHOUT SPLICES. ALL DC WIRING SHALL BE LABELED AT THE DC PLANT WITH THE APPLIANCE SERVED AND THE DC VOLTAGE.
- D. ALL CABLING SHALL BE INSTALLED IN A NEAT AND WORKMAN LIKE MANNER AND SUPPORTED BY BUILDING STRUCTURE, EG. (N) CABLE TRAY OVERHEAD, IN SUCH A MANNER THAT THE CABLE WILL NOT BE DAMAGED BY NORMAL USE.

(N) PANEL SCHEDULE

| NAMEPLATE | ; PANEL A | | S | C LEVE | L 6500 | 00 | VOLTS: 120V/240V, 1ø | | |
|------------|-----------|------------------|-------------|--------|--------|-------------|----------------------|-----------|---------|
| LOCATION : | OUTSIDE | | | | | | BUSS AN | /PS: 100A | |
| MOUNTING : | :H-FRAME | | | | | | MAIN C | B; 100A | |
| ØA | ØB | LOAD DESCRIPTION | BKR AMP/ | CIRCU | IT NO | BKR AMP/ | LOAD DESCRIPTION | ØA | ØB |
| LOAD VA | LOAD VA | | POLE | | | POLE | | LOAD VA | LOAD VA |
| 0 | | TVSS | 60/2 | 1 | 2 | 25/2 | RECTIFIER 1 | 500 | |
| | 0 | 29 29 | » » | 3 | 4 | 17 27 | 39 29 | | 500 |
| 300 | | GEN CHARGER | 20/1 | 5 | 6 | 25/2 | RECTIFIER 2 | 500 | |
| | 1000 | BLOCK HEATER | 20/1 | 7 | 8 | "" | 29 29 | | 500 |
| | | BLANK | _ | 9 | 10 | - | BLANK | | |
| | | 29 29 | _ | 11 | 12 | - | 39 99 | | |
| | | 29 29 | _ | 13 | 14 | - | 39 39 | | |
| | | 29 29 | _ | 15 | 16 | - | 39 39 | | |
| | | 29 29 | _ | 17 | 18 | - | 39 39 | | |
| | | 29 29 | _ | 19 | 20 | _ | 39 99 | | |
| | | » » | _ | 21 | 22 | - | n n | | |
| | | 29 29 | _ | 23 | 24 | _ | 39 39 | | |
| | | 29 29 | _ | 25 | 26 | _ | n n | | |
| | | 29 29 | _ | 27 | 28 | _ | 39 39 | | |
| | | 29 29 | _ | 29 | 30 | _ | 19 29 | | |
| 300 | 1000 | PHASE TOTALS | | | | | PHASE TOTALS | 1000 | 1000 |
| TOTAL VA = | 3300 | TOTAL AMPS | S= | 1 | 4 | | | | |

PINE FLAT LAKE MW REPEATER

32232 E. TRIMMER SPRING RD SANGER, CA 93657

| | ISSUE | STATUS | S |
|---|----------|-------------|------|
| Δ | DATE | DESCRIPTION | BY |
| | 04/12/23 | ZD 90% | S.D. |
| | 04/13/23 | ZD 100% | S.D. |
| | 05/02/23 | CLIENT REV | S.D. |
| | _ | | _ |
| | _ | | _ |
| | _ | _ | _ |

DRAWN BY: S. DAVIS

CHECKED BY: S. SAVIG

APPROVED BY: -

DATE: 05/02/23



PRELIMINARY:
NOT FOR
CONSTRUCTION

KEVIN R. SORENSEN

Telespon COMMUNICATIONS

3888 STATE ST, STE# 204 SANTA BARBARA, CA 93105


SHEET TITLE:

ELECTRICAL PLAN


SHEET NUMBER:

E-1





© Copyright 2023 Previsualists Inc. • www.photosim.com • Any modification is strictly prohibited. Printing letter size or larger is permissible. This photosimulation is based upon information provided by the project applicant.





© Copyright 2023 Previsualists Inc. • www.photosim.com • Any modification is strictly prohibited. Printing letter size or larger is permissible. This photosimulation is based upon information provided by the project applicant.

Photosimulation of the view looking northeast from E Trimmer Springs Road, just west of the access driveway.







Pine Flat Lake MW Repeater Zoom photograph looking from the repeater dish looking at the Bear Mountain towers, and the network connection. 32232 E. Trimmer Springs Rd Sanger, CA 93657 5 **TeleSpan Communications, LLC** Location of the proposed fiber connection

Telephoto View from Repeater to Bear Mountain


Pine Flat Lake MW Repeater Zoom photograph looking from the repeater dish looking at the monopine location. 32232 E. Trimmer Springs Rd Sanger, CA 93657 5 **TeleSpan Communications, LLC** Location of the proposed monopine **Telephoto View from Repeater to Monopine**

The drope used to establish exact height and placement

Pine Flat Lake MW Repeater

32232 E. Trimmer Springs Rd Sanger, CA 93657

TeleSpan Communications, LLC




EAST



WEST



NORTH



SOUTH



Fresno County Department of Public Works and Planning

MAILING ADDRESS:

Department of Public Works and Planning Development Services and Capital Projects Division 2220 Tulare St., 6th Floor Fresno, Ca. 93721

LOCATION:

Date Received:

(Application No.)

Southwest corner of Tulare & "M" Streets, Suite A

Street Level

Fresno Phone: (559) 600-4497

| APPLICATION FOR: | | _ | DESCRIPTION OF PROPOSED | USE OR REQUEST: |
|---|---------------------------|-----------------------------|-----------------------------------|--------------------------|
| Pre-Application (Type) | | | | |
| ☐ Amendment Application | ☐ Director Re | view and Approval | | |
| ☐ Amendment to Text | ☐ for 2 nd F | Residence | | |
| ☐ Conditional Use Permit | ☐ Determinati | on of Merger | | |
| ☐ Variance (Class)/Minor Va | | ı ı | | |
| ☐ Site Plan Review/Occupancy | _ | | | |
| ☐ No Shoot/Dog Leash Law Bot | | | | |
| _ | | | | |
| General Plan Amendment/Sp | ecific Plan/SP Amendment) | | | |
| Time Extension for | | L | | |
| | | □ N/A | | |
| PLEASE USE FILL-IN FORM OR I and deeds as specified on the | | | | s, forms, statements, |
| • | | Attach Copy of Deed, in | icluding Legal Description. | |
| | side of | | | |
| betw | een | and_ | | |
| | et address: | | | |
| APN: | Parcel size: | | Section(s)-Twp/Rg: S | T |
| ADDITIONAL APN(s): | | | | |
| | | d notarized authorization l | | |
| l, | | | wner, or authorized represent | |
| the above described property knowledge. The foregoing dec | | | s are in all respects true and co | orrect to the best of my |
| knowledge. The foregoing dec | aration is made under pe | rially of perjury. | | |
| Owner (Print or Type) | Address | City | Zip | Phone |
| | | | | |
| Applicant (Print or Type) | Address | City | Zip | Phone |
| Representative (Print or Type) | Address | City | Zip | Phone |
| CONTACT EMAIL: | Address | City | Ζιμ | FIIONE |
| | | | \neg | |
| | ((PRINT FORM ON GRI | | UTILITIES AV | AILABLE: |
| Application Type / No.: | | Fee: \$ | MATER: V / N | |
| Application Type / No.: | | Fee: \$ | WATER: Yes / No | |
| Application Type / No.: | | Fee: \$ | Agency: | |
| Application Type / No.: | | Fee: \$ Fee: \$ | CENTED A CITAL C | 1 |
| PER/Initial Study No.: Ag Department Review: | | Fee: \$ | SEWER: Yes / No | |
| Health Department Review: | | Fee: \$ | Agency: | |
| Received By: | Invoice No.: | TOTAL: \$ | | |
| | | | | |
| STAFF DETERMINATION: Th | is permit is sought under | Ordinance Section: | Sect-Twp/Rg: T_ | |
| | | | APN # | |
| Related Application(s): | | | APN # | |
| | | | APN # | |
| | | | APN# | |
| | | | _ | over |

COUNTY THE STATE OF THE STATE O

Development
Services and
Capital Projects
Division

Operational Statement Checklist

Department of Public Works and Planning

It is important that the Operational Statement provides for a complete understanding of your proposal. The Operational Statement that you submit **must** address all of the following that apply to your proposal. **Your Operational Statement must be typed or written in a legible manner on a separate sheet(s) of paper. Do not submit this checklist as your Operational Statement**. It should serve only as a guide for preparing a complete Statement.

| _ X _ | 1. | Nature of the operationwhat do you propose to do? Describe in detail. Unmanned wireless telecommunication facility |
|------------------|-----|--|
| _ X | 2. | Operational time limits: |
| | | Months (if seasonal): Hours (from to) Days per week: 7 Total hours per day: 24 |
| | | Special activities: Frequency: Hours: 24 Are these indoors or outdoors? Outdoor |
| | 2 | |
| _ X _ | 3. | Number of customers or visitors: Average number per day: O Maximum number per day: O Hours (when they will be there): |
| v | | Mon-Eri 8am-50m (during construction only) |
| X | 4. | Number of employees: |
| V | | , v |
| X | 5. | Service and delivery vehicles: Number: Type: Frequency: once per month |
| | | Number: Type: Frequency: once per month Light duty pickup truck |
| X | 6. | Access to the site: |
| | | Public Road: Yes Private Road: Yes Surface: Unpaved (dirt/gravel) / Paved: Both |
| X | 7. | Number of parking spaces for employees, customers, and service/delivery vehicles. |
| | | Type of surfacing on parking area. N/A |
| X | 8. | Are any goods to be sold on-site? If so, are these goods grown or produced on-site or at some |
| | | other location? No Explain. |
| X | 9. | What equipment is used? If appropriate, provide pictures or brochure. See plan set of equipment quantities and type |
| X | 10. | What supplies or materials are used and how are they stored? |
| | | Backup power batteries inside of an equipment cabinet and diesel fuel inside a fuel tank for the generator. |
| | 11. | Does the use cause an unsightly appearance? Noise? Yes Glare? No Dust? No Odor? No |
| | | If so, explain how this will be reduced or eliminated. |
| Y | 10 | Backup power generator once a month for testing for 1 hour between Mon-Fri 8am-5pm, and in emergencies. |
| <u>X</u> | 12. | List any solid or liquid wastes to be produced. Estimated volume of wastes: How and where is it stored? |
| | | How is it hauled, and where is it disposed? How often? N/A |
| X | 13. | Estimated volume of water to be used (gallons per day). Source of water? |
| X | 14. | Describe any proposed advertising including size, appearance, and placement. None |
| | | |
| _X | 15. | Will existing buildings be used or will new buildings be constructed? Describe type of construction materials, height, color, etc. Provide Floor Plan and elevations, if |
| | | appropriate. See attached plan set. |
| X | 10 | |
| | 16. | Explain which buildings or what portion of buildings will be used in the operation. See attached plan set |
| _X | 17. | Will any outdoor lighting or an outdoor sound amplification system be used? |
| | | Describe and indicate when used. Down-tilted and hooded work light on automatic timer for use in the event of outage service. |
| X | 18. | Landscaping or fencing proposed? Describe type and location. |
| V | 19. | No landscaping. 6'-tall chain link fence Any other information that will provide a clear understanding of the project or operation. See photosim |
| — X | | • |
| X_ | 20. | Identify all Owners, Officers and/or Board Members for each application submitted; this may be accomplished by submitting a cover letter in addition to the information provided on the signed |

application forms.

Recording Prepared By & When Recorded Return to:

TeleSpan Communications, LLC 3888 State St.; Suite 204 Santa Barbara, CA 93105

APN: 153-210-18

2023-0025506

FRESNO County Recorder Paul Dictos, CPA

Wednesday, Mar 22, 2023 11:41:40 AM

Titles: 1

Pages: 6

Fees: CA SB2 Fee:

\$26.00

\$0.00 \$5.50 \$31.50

TELESPAN COMMUNICATIONS LLC

(Space Above This Line For Recorder's Use Only)

Site Name:

Pine Flat Lake Relay

Fresno, CA County/State:

Documentary Transfer Tax: \$5.50

(Computed based on full value of initial

option payment and all renewals.)

(Unincorporated Area of Fresno

County)

MEMORANDUM OF LEASE OPTION

This Memorandum of Lease Option is entered into as of the date of the final signature below, by and between Susan L. Adams, as Surviving Spouse; having a mailing address of 32232 E. Trimmer Springs Rd., Sanger, CA 93657-9164 (hereafter referred to as "Lessor"); and TeleSpan Communications, LLC, a California limited liability company, with its principal place of business at 3888 State St., Suite 204, Santa Barbara, CA 93105 (hereinafter referred to as "Lessee").

- 1. Lessor and Lessee entered into a certain Option and Ground Lease Agreement ("Agreement") on the 2ND day of MARCH, 2023, for the purpose of Lessee having the exclusive right to permit, install, operate, and maintain a wireless communications facility and other improvements on Lessor's property identified by the above Assessor's Parcel Number (the "Property"). All of the foregoing is set forth in the Agreement.
- 2. The initial lease term will be twenty-five (25) years commencing on the first (1st) day of the month following the date that the option for the lease may be exercised by Lessee, pursuant to Section 4(C) of the Agreement, with three (3), ten (10) year options to renew.
- 3. The Property, and the portion of the Property being lease-optioned to Lessee ("Parcel A") and associated easements (together the "Leased Optioned Premises"), are generally described in Exhibit "A" annexed hereto.
- 4. This Memorandum of Lease Option is not intended to amend or modify and shall not be deemed or construed as amending or modifying, any of the terms, conditions, or provisions of the Agreement, all of which are hereby ratified and affirmed. In the event of a conflict between the provisions of this Memorandum of Lease Option and the provisions of the Agreement, the provisions of the Agreement shall control. The Agreement shall be binding upon and inure to the benefit of the parties and their respective heirs, successors, and assigns, subject to the provisions of the Agreement.

IN WITNESS WHEREOF, the parties have executed this Memorandum of Lease Option as of the day and year first above written.

"LESSOR"

Susan L. Adams, as Surviving Spouse

By:

Print Name: Susan L. Adams

Title (if any): N/A

Date:

"LESSEE"

TeleSpan Communications, LLC, a California limited liability company

By:

Print Name: Timothy J. Cotter

Title (if any): President and CEO

Date: 03/02/3

[NOTARY ACKNOWLEDGMENTS APPEAR ON NEXT PAGES]

ACKNOWLEDGEMENT

A notary public or other officer completing this certificate verifies only the identity of the individual who signed the document to which this certificate is attached, and not the truthfulness, accuracy, or validity of that document.

| State of AITHORATA County of FRESHO |
|---|
| On |
| ··· |
| on the instrument the person(x), or the entity upon behalf of which the person(x) acted, executed the |
| instrument. |
| I certify under PENALTY OF PERJURY under the laws of the State of Attornet that the foregoing paragraph is true and correct. |
| WITNESS my hand and official seal. COLLEEN 8. HARGIS NOTARY PUBLIC - CALIFORNIA COMMISSION # 2417454 FRESING COUNTY My Comm. Exp. October 17, 2026 |

ACKNOWLEDGEMENT

A notary public or other officer completing this certificate verifies only the identity of the individual who signed the document to which this certificate is attached, and not the truthfulness, accuracy, or validity of that document.

State of CALIFORNIA
County of SANTA BARBARA

On 03 02 2023 before me, JANNETE MARTINEZ Notary Public, personally appeared Timothy J. Cotter, who proved to me on the basis of satisfactory evidence to be the person(s) whose name(s) is/are subscribed to the within instrument and acknowledged to me that he/she/they executed the same in his/her/their authorized capacity(ies), and that by his/her/their signature(s) on the instrument the person(s), or the entity upon behalf of which the person(s) acted, executed the instrument.

I certify under PENALTY OF PERJURY under the laws of the State of CALIFORNIA that the foregoing paragraph is true and correct.

WITNESS my hand and official seal.

Signature

(Seal)

EXHIBIT A MEMORANDUM OF LEASE OPTION

PROPERTY, and PREMISES
Page 1 of 2

The Lease Optioned Premises exist on portions of the Property. The Property is defined by the legal description below:

Parcel 4 as recorded in parcel map 2984, Book 22, Page 62. 76.62 Acres.

APN: 153-210-18

EXHIBIT A MEMORANDUM OF LEASE OPTION

PROPERTY and PREMISES
Page 2 of 2

The portion of the Property occupied by the Lease Optioned Premises is generally depicted below:

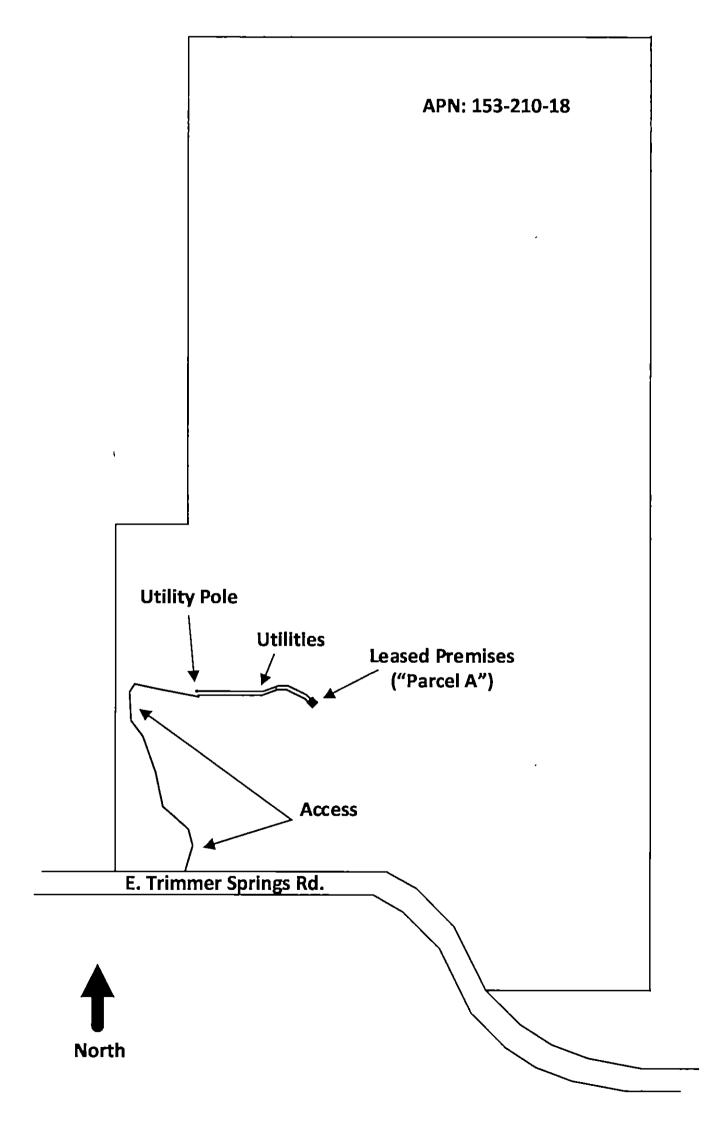


EXHIBIT "A" Lessor's Deed and Lessor's Property Description Page 1 of 5

| | 3 |
|--|---|
| RECORDING REQUESTED BY: | FRESNO County Recorder Paul Dictos, C.P.A. |
| AND WHEN RECORDED MAIL TO: SUSAN L. AJAMS 32232 E. TRIMVNEY SPER | DOC- 2015-0090433 Wednesday, JUL 15, 2015 14:24:49 Ttl Pd \$25.00 Rcpt # 0004353032 RGR/R4/1-3 |
| Sauger, CA 93657 Order No.: Escrow No.: | SPACE ABOVE THIS LINE FOR RECORDER'S USE |
| APN: | FIDAVIT OF DEATH |
| | operty with Right of Survivorship |
| ^ | Spouse |
| STATE OF CALIFORNIA | .) .) SS. |
| COUNTY OF FRESNE |) 55. .) |
| Susan L. Adams | of legal age, being first duly sworn, deposes and says: |
| Certificate of Death, who died on | is the decedent mentioned in the attached certified copy of |
| 3. Decedent and I are the same person | and was married to Decedent on the date of death. |
| | nunity property with right of survivorship, recorded on |
| Sept 22, 1999, as In | nstrument No. Doc 1990-014/499 fficial Records of untry, California, describing the following real property: |
| 32232 E. Trimmer | Spas Rd |
| Sanger CA 9345 | |
| Dated: 7 15 1 15 2 | may Jak |
| | Susan Cyneffe Adom's s certificate verifies only the identity of the individual who signed the d, and not the truthfulness, accuracy, or validity of that document. |
| Subscribed and sworn to (or affirmed) before | re me on this |
| day of | , by |
| proved to me on the basis of satisfactory ev be the person(s) who appeared before me. | vidence to |
| Signature | (This area for notary stamp) |
| | TIFIED COPY OF DEATH CERTIFICATE |

EXHIBIT "A" Lessor's Deed and Lessor's Property Description Page 2 of 5

| F | |
|---|--|
| A notary public or other office certificate verifies only the id who signed the document to is attached, and not the truth validity of that document. | lentity of the individual which this certificate |
| State of California County ofFnesne | _ |
| Subscribed and sworn to (or day of, 201 | affirmed) before me on this 15th 5, by Swan Lynette Adams. |
| proved to me on the basis of person(s) who appeared bef | satisfactory evidence to be the ore me. |
| ROBERT SEPULVEDA NOTARY PUBLIC - CALIFORNIA COMMISSION - 1961 102 TULARE COUNTY My Comm. Exp. November 19, 2019 | |
| (Seal) S | ignature full |

EXHIBIT "A" Lessor's Deed and Lessor's Property Description Page 3 of 5

STATE OF CALADROPENTA CERTIFICATION OF VITAL RECORD COUNTY of FRESNO **DEPARTMENT OF PUBLIC HEALTH** FRESNO, CALIFORNIA 3052011108950 CERTIFICATE OF DEATH 3201110002925 TATE FILE NUM OCAL REGISTRATION NUMBER JEFFRIES ADAMS SCOT 12/10/1951 10. SOCIAL SEC S. ARMED FORCES? 12. MARTIAL STATUS! NO LINK MARRIED -4589 06/01/2011 2244 NO CAUCASIAN TRUCK DRIVER HAZARDOUS MATERIALS 37 32232 E. TRIMMER SPRINGS RD. 21. CITY SANGER FRESNO 93657 27. REFORMANT'S MALLING ADDRESS ROMAL and number of number of number of the format state and 201 32232 E. TRIMMER SPRINGS RD., SANGER, CA 93657 SUSAN ADAMS, WIFE SUSAN LYNETTE RAYHILL 31, NAME OF F 34. BIFTH STA DAVID JEFFRIES ADAMS 38. BIRTH STAT LAVERNE MORGAN HAZEL 40 PLACE OF FINAL DISPOSITION RESIDENCE OF SUSAN ADAMS 32232 E. TRIMMER SPRINGS RD., SANGER, CA 93657 06/15/2011 3. LICENSE MU SIGNATURE OF FMBALMET CR/RES NOT EMBALMED EVERGREEN CREMATION SERVICE OF FD1561 ▶ EDWARD L MORENO, MD 06/14/2011 ## ** P EPVOP Decadents Core OWN RESIDENCE 108. FACULTY ADDRESS OR LOCATION WHERE FOUND SOME 32232 E. TRIMMER SPRINGS RD. 的故故 计 数 FRESNO SANGER X YES w MYOCARDIAL INFARCTION MINS 6) HYPERTENSION YES X YEARS X CAUDA EQUINA SYNDROME 96 1134 IF FEMALE PREGRUNT IN LAST YEAR YES NO UNK 113. WAS OPERATION PERFORMED FOR ANY CONDITION IN ITEM 107 OR 1127 (IT yes, but typis of contrision SPINAL CORD STIMULATOR IMPLANTATION 05/14/2011 ▶THOMAS J. O'LAUGHLIN M.D. G71958 06/14/2011 THOMAS J. O'LAUGHLIN M.D. 05/23/2011 1360 L STREET, FRESNO, CA 93721 STATE CERTIFIED COPY OF VITAL RECORDS STATE OF CALIFORNIA, COUNTY OF FRESNO This is a true and exact reproduction of the document officially registered and placed on file in the Vital Records Section, Fresno Co. Department of Public Health. *000920278* Colmond 4 COUNTY HEALTH OFFICER REGISTRAN OF WITAL STATISTICS DATE ISSUED JUNE 24 2011 This copy not valid unless prepared on engraved border displaying date, seal and signature of Registrar.

ANY ALTERATION OR ERASURE VOIDS THIS CERTIFICATE

EXHIBIT "A" Lessor's Deed and Lessor's Property Description Page 4 of 5

| Scott Suban Adanks POBox 14 Fresho County Recorder William C. Greenhood DOC - 1999-0141459 Check Number 320 Hechnoedey, 150 13:00:46 | 7 |
|--|----------------|
| Top \$1.00 HOD \$2.00 HIC \$1.00 The transfer tay are Tel Pd \$10.00 Nor-3000206312 djg/R6/1-2 | ! |
| A298-10 QUITCLAIM DEED | |
| | |
| | |
| THIS QUITCLAIM DEED, Executed this 5 day of September, 1999 (year), | |
| by first party, Grantor, Lane. D. Adams | i |
| whose post office address is 45 Piedra CA 9349 | |
| to second party, Grantee, Scott J. Adams and Susan L. Adams | |
| whose post office address is 144 Piedva, CA 9249 | |
| WITNESSETH, That the said first morte of | |
| WITNESSETH, That the said first party, for good consideration and for the sum of Dollars (\$ 0.00) paid by the said second | } |
| | 1 |
| has in and to the following described parcel of land | } |
| to in the County of Trees to land, and improvements and appurtenances there- | |
| Parcel 4 as recorded in oursel mas asset PI | |
| Parcel 4 as recorded in purcel map 2904 Book 22 Parcel # 153-210-18 | |
| 163-210-18 | i e se Ligi |
| Property Location 32232 Trimmer Springs Rd. Sanger OA 93657 | į. |
| Sanger OA 93657 | |
| | SEA |
| | 1 % 20 |
| AKHH | |

EXHIBIT "A" Lessor's Deed and Lessor's Property Description Page 5 of 5

| 2 | ed in presence of: | |
|------------------------------------|--|--------|
| | Jank | ٠. |
| ignature of Witness | Signature of First Party ADAMS | |
| rint name of Witness | Print name of First Party | |
| | | • |
| ignature of Witness | Signature of First Party | |
| Print name of Witness | Print name of First Party | |
| State of CALIFORNIA | } | |
| Communicate Col Col Col Col | A CONTRACTOR OF THE STATE OF TH | • |
| | before me, STEPHANIE JOHNSTON ' | .* |
| appeared LANE D. A | | |
| | | |
| anthorized corneity(i | ies), and that by his/nerythen signature(s) on the historia | - |
| antity upon behalf of which the po | erson(s) acted, executed the instrument. | |
| WITNESS my hand and official s | seal. | |
| MILIAESS IIIÀ HWIG WIG OFFICIALS | OUR POSSESS NOTARY PUBLIC CALIFORNIA E | |
| | TRE SNO COUNTY | |
| Mary rentre 1012 | | |
| Signature of Notary | AffiantKnownProduced 1D | ٠, |
| Digitature of Fromity | Type of ID | • |
| | (Seal) | ٠. |
| State of |) | |
| County of | | |
| On | before me, | |
| | The state of the second and the seco | |
| personally known to me (or prov | yed to me on the basis of satisfactory evidence) to be the person(s) whose name(s) | i |
| | | [|
| the Acceptance authorized canacity | (ies), and that by his/her/their signature(s) on the manufacture are | · i |
| entity upon behalf of which the p | person(s) acted, executed the instrument. | ! |
| WITNESS my hand and official | seal. | } |
| • | | |
| | | • |
| CM | AffiantKnownProduced ID | [|
| Signature of Notary | (/ | |
| | Type of ID (Sect) | ì |
| | A) AMA | ŀ |
| | Mun Marion B | Ì. |
| | 1 | ζ, |
| | Signature of Preparer | * |
| | Signature of Preparer SIGAN L. ADAMS | . * |
| | Signature of Preparer Signature of Preparer Print Name of Preparer | , k |
| | Signature of Preparer Signature of Preparer Print Name of Preparer 32 156 Tri niner Spa. Dead | V |
| | Signature of Preparer Sugar L. ADAMS Print Name of Preparer 72 156 Tri noner Spe. Read Danger CA 93157 | V |
| | Signature of Preparer Sugan L. ADAMS Print Name of Preparer 32 156 Tri noner Spe. Read Janger CA 93157 Address of Preparer | V |