

County of Fresno

DEPARTMENT OF PUBLIC WORKS AND PLANNING STEVEN E. WHITE, DIRECTOR

Planning Commission Staff Report Agenda Item No. 2 February 14, 2019

SUBJECT: Initial Study Application No. 7555 and Classified Conditional Use

Permit Application No. 3625

Allow the expansion of an existing church to include a 9,000 square-foot community hall with parking and related facilities on a 3.97-acre parcel in the RR (Rural Residential, two-acre minimum

parcel size) Zone District.

LOCATION: The subject property is located on the northeast corner of N.

Preuss Drive and E. Nees Avenue, approximately 60 feet north of the nearest city limits of the City of Clovis (4620 E. Nees Avenue,

Clovis) (SUP. DIST. 5) (APN 560-052-15).

OWNER: New Hope Community Church of Clovis, Inc.

APPLICANT: Roger Hurtado

STAFF CONTACT: Ejaz Ahmad, Planner

(559) 600-4204

Marianne Mollring, Senior Planner

(559) 600-4569

RECOMMENDATION:

 Adopt the Mitigated Negative Declaration prepared for Initial Study (IS) Application No. 7555; and

- Approve Classified Conditional Use Permit (CUP) Application No. 3625 with recommended Findings and Conditions; and
- Direct the Secretary to prepare a Resolution documenting the Commission's action.

EXHIBITS:

- 1. Mitigation Monitoring, Conditions of Approval and Project Notes
- 2. Location Map
- 3. Existing Zoning Map
- 4. Existing Land Use Map
- 5. Site Plan/Floor Plans/Building Elevations
- 6. Operational Statement submitted by the Applicant
- 7. Conditions of Approval (CUP No. 2245 and CUP No. 3507)
- 8. Summary of Initial Study (IS) Application No. 7555
- 9. Draft Mitigated Negative Declaration

SITE DEVELOPMENT AND OPERATIONAL INFORMATION:

Criteria	Existing	Proposed
General Plan Designation	Rural-Density Residential in the County-adopted Clovis Community Plan	No change
Zoning	RR (Rural Residential, two-acre minimum parcel size)	No change
Parcel Size	3.97 acres	No change
Project Site	 4,100 square-foot sanctuary 3,500 square-foot children's center 3,200 square-foot education building 2,150 square-foot administration building Gazebo, children's play area, shed, water well, parking 	9,000 square-foot community hall with parking and related facilities
Structural Improvements	 4,100 square-foot sanctuary 3,500 square-foot children's center 3,200 square-foot education building 2,150 square-foot administration building 	9,000 square-foot community hall (includes a 5,058 square-foot event area and a 3,942 square-foot office space)
Nearest Residence	116 feet to the south	No change

Criteria	Existing	Proposed
Surrounding Development	Orchards; single-family homes	No change
Operational Features	See "Project Site"	 The proposed 9,000 square community hall will: Not expand the existing church operations that include Sunday services, weekday evening activities, volunteer services, and wedding and funeral services. Not change the use of the existing improvements on the property as listed above under "Structural Improvements". Not generate additional vehicular or congregational traffic to the site.
Employees	Five (full time)Four (part time)	No change
Customers	N/A	N/A
Traffic Trips	 Up to 1,100 one-way traffic trips (550 round trips) by visitors each Sunday in three services (7:00 a.m. to 12:30 p.m.) Up to 200 one-way traffic trips (100 round trips) by visitors each Wednesday service (6:30 p.m. to 9:00 p.m.) 10 one-way traffic trips (5 round trips) by full-time employees Variable number of traffic trips generated by weddings on Saturdays, volunteer services on weekdays, and occasional funeral services 	No change
Lighting	Parking lot and church signage	No change

Criteria	Existing	Proposed
Hours of Operation	8:00 a.m. to 12.00 p.m. (Sunday worship) • 6:30 p.m. to 9:00 p.m. (Wednesday worship) • 5:30 a.m. to 9:30 p.m. (Weekly youth activities, bible studies and other events) • 10:00 a.m. to 8:00 p.m. (Saturday weddings; average 20 in a year) • 8:00 a.m. to 4:00 p.m. (Office hours, Monday thru Friday)	No change

EXISTING VIOLATION (Y/N) AND NATURE OF VIOLATION: N

ENVIRONMENTAL ANALYSIS:

An Initial Study (No. 7555) was prepared for the project by County staff in conformance with the provisions of the California Environmental Quality Act (CEQA). Based on the IS, staff has determined that a Mitigated Negative Declaration is appropriate. A summary of the Initial Study is included as Exhibit 8.

Notice of Intent to Adopt a Mitigated Negative Declaration publication date: January 11, 2019

PUBLIC NOTICE:

Notices were sent to 111 property owners within 1, 320 feet of the subject parcel, exceeding the minimum notification requirements prescribed by the California Government Code and County Zoning Ordinance.

PROCEDURAL CONSIDERATIONS:

A Classified Conditional Use Permit (CUP) may be approved only if four Findings specified in Zoning Ordinance Section 873-F are made by the Planning Commission.

The decision of the Planning Commission on a CUP Application is final, unless appealed to the Board of Supervisors within 15 days of the Commission's action.

BACKGROUND INFORMATION:

In November 1986, the Planning Commission approved Classified Conditional Use Permit No. 2245, which allowed a church and related facilities on the subject property. This approval included a 4,100 square-foot sanctuary, 3,500 square-foot children's center, 3,200 square-foot education building, 2,150 square-foot administration building, gazebo, children's play area, water well and parking.

In 2004, Classified Conditional Use Permit Application No. 3085 was filed to allow the expansion of the existing church with the addition of a multi-purpose room. However, this application was closed in July 2007 due to inactivity.

On November 10, 2016, the Planning Commission approved Classified Conditional Use Permit No. 3507, which allowed a 1,248 square-foot addition to the existing 4,100 square-foot sanctuary on the property.

The current application (CUP No. 3625) proposes a 9,000 square-foot community hall building with parking and related facilities on the property. According to the Applicant, the subject proposal is not an expansion of the existing church. Rather, it is to improve the functionality of the current church activities mainly related to wedding and funerals. The proposed community hall design includes a 5,058 square-foot event area and a 3,942 square-foot new office space that will accommodate the existing church employees. The northerly most portion of the site will accommodate the building and the parking by removing the existing 2,150 square-foot administration building (modular) and redesigning a portion the existing parking and circulation area. All other existing improvements on the property will remain intact and in use by the church.

<u>Finding 1</u>: That the site of the proposed use is adequate in size and shape to accommodate said use and all yards, spaces, walls and fences, parking, loading, landscaping, and other features required by this Division, to adjust said use with land and uses in the neighborhood

	Current Standard:	Proposed Operation:	Is Standard Met (y/n)
Setbacks	Front: 35 feet Side: 20 feet Street Side: 25 feet Rear: 20 feet	Front (west property line): 202 feet Side: (south property line): 330 feet Side (north property line): 32.5 feet Rear (east property line): 90 feet	Yes
Parking	One (1) parking space for every five (5) permanent seats or one (1) for every forty (40) square feet of area within the main auditorium or meeting hall, whichever provides the greater number of spaces	203 standard parking spaces (minimum 150 spaces required)	Yes
Lot Coverage	No requirement	N/A	N/A
Space Between Buildings	Six feet (minimum)	N/A	N/A
Wall Requirements	No greater than three feet in any required front yard and no greater than six feet on or within all rear and side property lines	No change	N/A

	Current Standard:	Proposed Operation:	Is Standard Met (y/n)
Septic Replacement Area	100 percent	100 percent	Yes
Water Well Separation	Septic tank: 50 feet; Disposal field: 100 feet; Seepage pit: 150 feet	No change. The project will utilize the existing wells until the property can be served by the City of Clovis water system	N/A

Reviewing Agency/Department Comments:

Zoning Section of the Fresno County Department of Public Works and Planning: The proposed improvements satisfy the setback requirements of the RR (Rural Residential, two-acre minimum parcel size) Zone District.

No other comments specific to the adequacy of the site were expressed by reviewing Agencies or Departments.

Analysis:

The subject proposal includes a 9,000 square-foot community hall with parking and related facilities. The proposed improvements will be located within the northerly most undeveloped portion of the subject 3.97-acre parcel at the northeast corner of Preuss Drive and Nees Avenue.

Staff review of the Site Plan demonstrates that the project site can accommodate the proposed community hall and meets the minimum building setback requirements of the RR Zone District. The hall will be set back approximately 202 feet from the westerly property line (35 feet required along Preuss Drive), 32.5 feet from the northerly property line (20 feet required); and 330 feet from the southerly property line (35 feet required).

Concerning off-street parking for the proposal, the Zoning Ordinance requires one (1) parking space for every forty (40) square-foot area within the main auditorium or meeting hall, and the California Building Code requires one parking space for the physically handicapped per every 25 parking spaces. According to the Site Plan Review Unit of the Fresno County Department of Public Works and Planning, the project requires 150 parking spaces. The Applicant-submitted project Site Plan (Exhibit 5), depicts 203 parking spaces (including eight spaces for the physically disabled), which meets the requirement.

Based on the above information staff believes that the project site is adequate in size and shape to accommodate the proposal.

Recommended Conditions of Approval:

None.

Conclusion:

Finding 1 can be made.

<u>Finding 2</u>: That the site for the proposed use relates to streets and highways adequate in width and pavement type to carry the quantity and kind of traffic generated by the proposed use

		Existing Conditions	Proposed Operation
Private Road	No	N/A	N/A
Public Road Frontage	Yes	Nees Avenue	No change
Tromage		Preuss Drive	No change
Direct Access to Public Road	Yes	Preuss Drive	No change
Road ADT		6600 (Nees Avenue)	No change
		200 (Preuss Drive)	No change
Road Classification		Arterial (Nees Avenue)	No change
		Local (Preuss Drive)	No change
Road Width		Nees Avenue (53 feet north of centerline)	Pursuant to the City of Clovis right-of-way standards, the project requires 70 feet right-of-way north of the centerline. An irrevocable offer of dedication will be required for the southerly 17 feet of the property for future right-of-way for Nees Avenue.
		Preuss Drive (30 feet east of centerline)	No change
Road Surface		Paved (Nees Avenue)	No change
		Paved (Preuss Drive)	No change
Traffic Trips		Up to 1,100 one-way traffic trips (550 round trips) by visitors each Sunday in three services (7:00 a.m. to 12:30 p.m.) Lip to 200 one way treffic	No change
		Up to 200 one-way traffic trips (100 round trips) by	

		Existing Conditions	Proposed Operation
		visitors each Wednesday service (6:30 p.m. to 9:00 p.m.)	
		10 one-way traffic trips (5 round trips) by full-time employees	
		Variable number of traffic trips generated by weddings on Saturdays, volunteer services on weekdays, and occasional funeral services	
Traffic Impact Study (TIS) Prepared	No	No TIS required for CUP No. 2245, which authorized the existing church, or for CUP 3507, which authorized the expansion of the existing sanctuary building	No TIS required by the Design Division of the Fresno County Department of Public Works and Planning
Road Improvements Required	•	Nees Avenue (Poor Condition)	None
		Preuss Drive (Poor Condition)	None

Reviewing Agency/Department Comments:

Design Division of the Fresno County Department of Public Works and Planning: The Applicant shall prepare a Traffic Management Plan (TMP) for the construction phase of the project. The TMP shall be reviewed and approved by the Design Division of the Fresno County Department of Public Works and Planning prior to issuance of building permits. This requirement has been included as a Mitigation Measure.

City of Clovis: The subject property may annex into the City of Clovis and therefore be widened according to the City of Clovis standard. The project shall irrevocably offer the southerly 17 feet of the property as future right-of-way for Nees Avenue. This requirement has been included as a Condition of Approval.

Road Maintenance and Operations Division (RMO) of the Fresno County Department of Public Works and Planning: An encroachment permit shall be obtained from RMO if any improvements are constructed on the existing driveway approaches.

Development Engineering Section of the Fresno County Department of Public Works and Planning: If not already present, a 10-foot by 10-foot corner cut-off shall be improved for sight distance purposes at the existing driveways accessing Preuss Drive. An on-site turn around shall be required for vehicles leaving the site to enter the Arterial road (Nees Avenue) in a forward motion, and no more than one direct access to the Arterial road shall be allowed.

The aforementioned requirements have been included as Project Notes.

No other comments specific to the adequacy of streets and highways were expressed by reviewing Agencies or Departments.

Analysis:

The project site fronts Preuss Drive and Nees Avenue with access from Preuss Drive. Preuss Drive at the subject property is asphalt paved (pavement width of 24 feet) and carries an Average Daily Traffic (ADT) of 200. Nees Avenue at the subject property is asphalt paved (pavement width of 23.3 feet) and carries an Average Daily Traffic (ADT) of 6,600. Both roads are in poor condition.

Preuss Drive is designated as a Local road in the General Plan, with an existing right-of-way width of 30 feet east of the centerline (60 feet total) and Nees Avenue is designated as an Arterial in the General Plan, with an existing right-of-way width of 53 feet north of the centerline (106 feet total). Both roads meet the ultimate road right-of-way width as required by the County General Plan. The subject property is located within the City of Clovis Sphere of Influence. Given the property may be annexed into the City at some point and that the City standards call for 70 feet right-of-way north of the centerline, the southerly 17 feet of the property will be required to be irrevocably offered as future right-of-way for Nees Avenue.

According to the Design and Road Maintenance and Operations Divisions of the Fresno County Department of Public Works and Planning, the subject proposal does not generate enough trips to warrant a Traffic Impact Study and will not require road improvements (Preuss Drive or Nees Avenue). The project, however, will require a Traffic Management Plan (TMP) for the construction phase of the project, which has the potential to block the only point of access (Preuss Drive) off Nees Avenue for other residences.

Based on the above information, and with adherence to the Mitigation Measures, Conditions of Approval and Project Notes, staff believes that Preuss Drive and Nees Avenue at the project site will remain adequate to accommodate the proposal.

Recommended Conditions of Approval:

See Mitigation Measures, recommended Conditions of Approval, and Project Notes attached as Exhibit 1.

Conclusion:

Finding 2 can be made.

<u>Finding 3</u>: That the proposed use will have no adverse effect on abutting property and surrounding neighborhood or the permitted use thereof

Surrounding Parcels				
	Size:	Use:	Zoning:	Nearest Residence:
North	2.02 acres	Single-Family Residence	RR	133 feet
South	1.0 to 1.52 acres	Single-Family Residence	R-A and R- 1-7500 (City of Clovis)	116 feet

Surrour	nding Parcels			
East	2.01 and 2.25 acres	Single-Family Residence	RR	355 feet
West	2.00 and 2.35 acres	Single-Family Residence	RR	149 feet

Reviewing Agency/Department Comments:

City of Clovis: To mitigate the potential for groundwater contamination from the existing septic system, prior to issuance of building permits, the Applicant shall enter into an agreement with the City of Clovis to connect to the City sewer system upon annexation of the property to the City and availability of a sewer main at the property frontage, abandon the existing septic system per Code requirements, and pay sewer service connection fees to the City.

To mitigate groundwater overdraft, prior to issuance of building permits, the Applicant shall enter into an agreement with the City of Clovis to connect to the City water system upon annexation of the property to the City and availability of a water main at the property frontage, abandon the existing well per Code requirements, and pay water service connection fees to the City.

The aforementioned requirements have been included as Mitigation Measures.

Fresno County Department of Public Health, Environmental Health Division (Health Department): If the operation of the facility exceeds the maximum capacity of the sewage disposal system, the septic system shall be evaluated by an appropriately-licensed contractor for adequacy. Disposal fields, trenches, and leaching beds shall not be paved over or covered by concrete or a material that is capable of reducing or inhibiting a possible evaporation of sewer effluent. The project shall conform to the Fresno County Noise Ordinance.

The following pertains to demolition of the existing structure: 1) Should the structure have an active rodent or insect infestation, the infestation should be abated prior to remodel of the structure in order to prevent the spread of vectors to adjacent properties; 2) In the process of demolition of the existing structure, if asbestos-containing construction materials and materials coated with lead-based paints are encountered, the San Joaquin Valley Air Pollution Control District shall be contacted; 3) If the structure was constructed prior to 1979 or if lead-based paint is suspected to have been used in the structure, then, prior to remodel work, the contractor should contact the California Department of Public Health, Childhood Lead Poisoning Prevention Branch, United States Environmental Protection Agency, Region 9 and State of California, Industrial Relations Department, Division of Occupational Safety and Health, Consultation Service (CAL-OSHA) for current regulations and requirements; and 4) Any construction materials deemed hazardous as identified in the demolition process must be characterized and disposed of in accordance with current federal, state, and local requirements.

Site Plan Review (SPR) Unit of the Fresno County Department of Public Works and Planning: A four-foot path of travel for disabled persons shall be constructed and striped in accordance with state standards. Per Section 855 E 3a of the Fresno County Zoning Ordinance, the required front yard shall be landscaped with appropriate materials and be maintained. A proposed landscape improvement area of 500 square feet or more shall comply with California Code of Regulations Title 23, Division 2, Chapter 2.7 Model Water Efficient Landscape Ordinance (MWELO) and require submittal of Landscape and Irrigation plans per the Governor's Drought Executive Order of 2015. The Landscape and Irrigation plans shall be

submitted to the SPR Unit for review and approval prior to the issuance of Building Permits. Any proposed driveway should be a minimum of 24 feet and a maximum of 35 feet in width as approved by the Road Maintenance and Operations Division. If only the driveway is to be paved, the first 100 feet off of the edge of the ultimate right-of-way shall be concrete or asphalt. All proposed signs shall be submitted to the Department of Public Works and Planning permits counter to verify compliance with the Zoning Ordinance.

Development Engineering Section of the Fresno County Department of Public Works and Planning: Any additional run-off generated by the proposed development of the site must be retained or disposed of per County standards. An Engineered Grading and Drainage Plan shall be required to show how additional storm water run-off generated by the proposed development will be handled without adversely impacting adjacent properties. A Grading Permit or Voucher shall be required for any grading that has been done without a permit and any grading proposed with this application. More than one acre of land disturbed by the project shall require preparation and submittal of an SWPPP (Storm Water Pollution Prevention Plan) and NOI (Notice of Intent) prior to issuance of a grading permit.

Fresno Irrigation District (FID): FID's Little Teague Canal No. 415 runs southerly along the west side of Preuss Drive and crosses Nees Avenue approximately 75 feet west of the subject property, and FID's Big Dry Creek No. 150 runs southerly and crosses Nees Avenue approximately 800 feet west of the subject property. Plans for any street and/or utility improvements along Nees Avenue or near the canal crossing shall be approved by FID.

Fresno Metropolitan Flood Control District: No encroachments, including, but not limited to, foundations, roof overhangs, swimming pools and trees, shall be permitted into an existing 20-foot-wide storm drain easement that runs parallel to the easterly property line of the subject property. All drainage shall be directed easterly to the existing private on-site inlet located in the northeast corner of the property. No on-site storm water retention basin is required, provided the run-off can be safely conveyed to the Master Plan inlet(s). FMFCD shall review the drainage and grading plan prior to its approval by the County, and the project shall pay the service charge related to the Notice of Requirement (NOR) and Grading Plan review.

San Joaquin Valley Air Pollution Control District: The project may be subject to the Air District Regulation VIII (Fugitive PM-10 Prohibitions), Rule 4102 (Nuisance), Rule 4601 (Architectural Coatings), Rule 4641 (Cutback, Slow, Cure, and Emulsified Asphalt Paving and Maintenance Operations), and Rule 4002 (National Emission Standards for Hazardous Air Pollutants) in the event an existing building will be renovated, partially demolished or removed.

Fresno County Fire Protection District (CalFire): The project shall comply with California Code of Regulations Title 24 – Fire Code and upon County approval of the project and prior to issuance of any building permits, approved site plans shall be submitted for the District's review and approval. The project shall also annex to Community Facilities District No. 2010-01 of the Fresno County Fire Protection District.

Building and Safety Section of the Fresno County Department of Public Works and Planning: Plans, permits and inspections shall be required for all on-site improvements. Prior to permits being issued, a site assessment shall be required for the relocation of the septic system.

The aforementioned requirements have been included as Project Notes.

Water and Natural Resources Division of the Fresno County Department of Public Works and Planning; U.S. Department of Fish and Wildlife; California Department of Fish and Wildlife;

Regional Water Quality Control Board, Central Valley Region; and State Water Resources Control Board, Division of Drinking Water: No concerns with the proposal.

Analysis:

The project site is located in a developed rural residential neighborhood. Surrounding land uses include single-family homes on parcels ranging from one acre to 2.2 acres. Sparsely-located orchards on small lots also exist in the area.

The improvements proposed by this application include a 9,000 square-foot community hall building with parking and related facilities. The building design includes a 5,058 square-foot event area and a 3,942 square-foot new office space that will accommodate the existing employees (Exhibit 5). The building and parking will be constructed within the northerly most portion of the site after removing the existing 2,150 square-foot administration building (modular) and redesigning a portion of the existing parking and circulation area.

An Initial Study prepared for the project has identified potential impacts to aesthetics, geology and soils, hydrology and water quality, and transportation. In regard to aesthetics impact, all outdoor lighting will be hooded and directed downward to avoid glare on adjoining properties. In regard to geology and soils, the Applicant will enter into an agreement with the City of Clovis to connect to the City sewer system upon the property being annexed to the City and the availability of a sewer main at the property frontage. In regard to hydrology and water quality, the Applicant will enter into an agreement with the City of Clovis to connect to the City water system upon the property being annexed to the City and the availability of a water main at the property frontage. In regard to transportation, a Traffic Management Plan (TMP) will be required for the construction phase of the project and prior to the issuance of building permits. These requirements have been included as Mitigation Measures (Exhibit 1).

Potential impacts related to air quality, hazards and hazardous materials, noise, and public services are considered less than significant. The project will comply with the applicable Air District Rules; follow proper procedures for the abatement of infestation for active rodents or insects prior to the demolition of existing structures; handle asbestos-containing construction materials and hazardous wastes in accordance with applicable state laws; comply with the current Fire Code and Building Code; and annex the property to Community Facilities District No. 2010-01 of the Fresno County Fire Protection District. These requirements, included as Project Notes, and those noted above as Mitigation Measures, will be addressed through the Site Plan Review recommended as a Condition of Approval.

The project site is not within any area designated as moderately or highly sensitive to archeological finds. Pursuant to AB (Assembly Bill) 52, County staff routed the project to the Santa Rosa Rancheria Tachi Yokut Tribe, Picayune Rancheria of the Chukchansi Indians, Dumna Wo Wah Tribal Government, and Table Mountain Rancheria offering them an opportunity to consult under Public Resources Code (PRC) Section 21080.3(b) with a 30-day window to formally respond to the County letter. No tribe requested consultation, which resulted in no further action on the part of the County.

Based on the above information and with adherence to the Mitigation Measures, recommended Conditions of Approval, and Project Notes identified in the Initial Study (IS) prepared for this project and discussed in this Staff Report, staff believes the proposal will not have an adverse effect upon surrounding properties.

Recommended Conditions of Approval:

See Mitigation Measures, recommended Conditions of Approval, and Project Notes attached as Exhibit 1.

Conclusion:

Finding 3 can be made.

Finding 4: That the proposed development is consistent with the General Plan

Relevant Policies:	Consistency/Considerations:
General Plan Policy PF-C.17: County shall undertake a water supply evaluation, including determinations of water supply adequacy, impact on other water users in the County, and water sustainability.	The project site, located within a County island in the City of Clovis, is not in a water-short area. Two on-site water wells provide water to the current church facility and have been tested and approved for water quality by the State Water Resources Control Board, Division of Drinking Water. The Water and Natural Resources Division of the Fresno County Department of Public Works and Planning identified no concerns related to water availability or sustainability for the project. Continued use of the wells will not affect other groundwater users in the area. An agreement between the Applicant and the City would require that the property shall connect to the City of Clovis water system upon its annexation to the City and availability of a water main at the property frontage. The project is consistent with this policy.
General Plan Policy FP-D.6: County shall permit individual on-site sewage disposal systems on parcels that have the area, soils and other characteristics that permit installation of such disposal facilities without threatening surface or groundwater quality or posing any other health hazards.	Individual sewage disposal systems currently serve the church facility. No City of Clovis sewer line exists nearby for the property to connect to the City of Clovis sanitary sewer system at this time. An agreement between the Applicant and the City would require that the property shall connect to the City of Clovis sewer system upon annexation to the City and availability of a sewer main at the property frontage. The proposal is consistent with this policy.
General Plan Policy LU-G.1: The County acknowledges that the cities have primary responsibility for planning within their LAFCo (Local Agency Formation Commission)-adopted spheres of influence and are responsible for urban development and the provision of urban services within their spheres of influence.	The subject property is located within the Sphere of Influence (SOI) of the City of Clovis. The City reviewed the proposal and concurred with the proposed development within its SOI. The project will receive City services (sewer and water) upon their availability and annexation to the City.

Reviewing Agency/Department Comments:

Policy Planning Section of the Fresno County Department of Public Works and Planning: The subject property is designated Rural Residential in the County-adopted Clovis Community Plan. Policy PF-C.17 requires a sustainable water supply for the project. Policy PF-D.6 requires individual on-site sewage disposal systems be allowed on parcels that have the area, soils, and other characteristics that permit installation of such disposal facilities without threatening surface or groundwater quality. Policy LU-G.1 acknowledges that the cities have primary responsibility for planning within their LAFCo-adopted spheres of influence and the provision of urban services within their spheres of influence. The project site is not subject to an Agricultural Land Conservation Contract.

Analysis:

The project site is located in the City of Clovis Sphere of Influence, designated for Rural Residential in the County-adopted Clovis Community Plan, and zoned for RR (Rural Residential, two-acre minimum parcel size) in the County Zoning Ordinance. Churches are a compatible use on residentially-zoned properties, subject to the approval of a discretionary land use application (CUP No. 3625).

As discussed above, the project is consistent with General Plan Policies PF-C.17, PF-D.6 and LU-G.1. Concerning consistency with Policy PF-C.17, the project is not located in a water-short area where the groundwater usage by the project may compromise other water users in the area. The project will likely continue utilizing on-site wells until such time that the property annexes to the City and connects to the City water system. Concerning consistency with Policy PF-D.6, the existing sewage disposal system can accommodate the proposed development without potentially affecting groundwater quality. The project will likely continue utilizing the individual sewage disposal system until such time that the property annexes to the City and connects to the City sanitary system. Concerning consistency with Policy LU-G.1, the property will receive City of Clovis sewer and water services upon their availability and annexation to the City.

Based on the above information, staff believes the proposal is consistent with the Fresno County General Plan.

Recommended Conditions of Approval:

See Mitigation Measures and recommended Conditions of Approval attached as Exhibit 1.

CONCLUSION:

Staff believes the required Findings for granting the Classified Conditional Use Permit can be made, based on the factors cited in the analysis and the recommended Conditions of Approval and Project Notes regarding mandatory requirements. Staff therefore recommends adoption of the Mitigated Negative Declaration prepared for the project and approval of Classified Conditional Use Permit No. 3625, subject to the recommended Conditions.

PLANNING COMMISSION MOTIONS:

Recommended Motion (Approval Action)

- Move to adopt the Mitigated Negative Declaration prepared for Initial Study Application No. 7555; and
- Move to determine the required Findings can be made and move to approve Classified Conditional Use Permit No. 3625, subject to the Conditions of Approval and Project Notes attached as Exhibit 1; and
- Direct the Secretary to prepare a Resolution documenting the Commission's action.

<u>Alternative Motion</u> (Denial Action)

- Move to determine that the required Findings cannot be made (state basis for not making the Findings) and move to deny Classified Conditional Use Permit No. 3625; and
- Direct the Secretary to prepare a Resolution documenting the Commission's action.

Mitigation Measures, Recommended Conditions of Approval and Project Notes:

See attached Exhibit 1.

EA:ksn

G:\4360Devs&PIn\PROJSEC\PROJDOCS\CUP\3600-3699\3625\SR\CUP 3625 SR.docx

Mitigation Monitoring and Reporting Program Initial Study Application No. 7555 Classified Conditional Use Permit Application No. 3625 (Including Conditions of Approval and Project Notes)

		Mitigation Measures			
Mitigation Measure No.*	Impact	Mitigation Measure Language	Implementation Responsibility	Monitoring Responsibility	Time Span
1.	Aesthetics	All outdoor lighting shall be hooded and directed downward as to not shine toward adjacent properties and public streets.	Applicant	Applicant/Fresno County Department of Public Works and Planning (PW&P)	As long as the project lasts
2.	Geology and Soils	To mitigate the potential for groundwater contamination from the existing septic system, prior to issuance of building permits, the Applicant shall enter into an agreement with the City of Clovis to connect to the City sewer system upon annexation of the property to the City and availability of a sewer main at the property frontage, abandon the existing septic system per Code requirements, and pay sewer service connection fees to the City.	Applicant	Applicant/PW&P/ City of Fresno	As noted
3.	Geology and Soils	To mitigate groundwater overdraft, prior to issuance of building permits, the Applicant shall enter into an agreement with the City of Clovis to connect to the City water system upon annexation of the property to the City and availability of a water main at the property frontage, abandon the existing well per Code requirements, and pay water service connection fees to the City.	Applicant	Applicant/PW&P/ City of Fresno	As noted
4.	Transportation	The Applicant shall prepare a Traffic Management Plan (TMP) for the construction phase of the project. The TMP shall be reviewed and approved by the Design Division of the Fresno County Department of Public Works and Planning prior to issuance of building permits.	Applicant		
		Conditions of Approval	<u> </u>	<u> </u>	
1.	Development of the property shall be in accordance with the approved Site Plan, Floor Plans, Elevations and Operational Statement.				Statement.
2.	All Conditions of Approval of Conditional Use Permit Nos. 2245 and 3507 shall remain in full force and effect except where superseded by this application.				

3.	Prior to occupancy, a Site Plan Review shall be submitted to and approved by the Department of Public Works and Planning in accordance with Section 874 of the Fresno County Zoning Ordinance. Conditions of the Site Plan Review may include design of parking and circulation areas, access, on-site grading and drainage, fire protection, landscaping, signage and lighting.
4.	Per the City of Clovis, a 70-foot right-of-way north of the centerline is required for Nees Avenue. The owner of the subject property shall record a document irrevocably offering the southerly 17 feet of the subject property to the County of Fresno as future right-of-way for Nees Avenue.
	Note: A preliminary title report or lot book guarantee is required before the irrevocable offer of dedication can be processed. The owner is advised that where deeds of trust or any other type of monetary liens exist on the property, the cost of obtaining a partial re-conveyance, or any other document required to clear title to the property, shall be borne by the owner or developer.
5.	A dust palliative shall be required on all unpaved parking and circulation areas.

^{*}MITIGATION MEASURE – Measure specifically applied to the project to mitigate potential adverse environmental effects identified in the environmental document. Conditions of Approval reference recommended Conditions for the project.

	Notes	
The following Notes reference mandatory requirements of Fresno County or other Agencies and are provided as information to the project Applicant.		
1.	This permit will become void unless there has been substantial development within two years of the effective date of this approval, or there has been a cessation of the use for a period in excess of two years.	
2.	Plans, permits and inspections are required for all on-site improvements. Prior to permits being issued, a site assessment shall be required for the relocation of the septic system. Contact the Building and Safety Section of the Fresno County Department of Public Works and Planning at (559) 600-4540 for permits and inspections.	
3.	 To address site development impacts resulting from the project, the Site Plan Review Unit of the Fresno County Department of Public Works and Planning requires the following: A four-foot path of travel for disabled persons shall be constructed and striped in accordance with state standards. Per Section 855 E 3a of the Fresno County Zoning Ordinance, the required front yard shall be landscaped with appropriate materials and shall be maintained. A proposed landscape improvement area of 500 square feet or more shall comply with California Code of Regulations Title 23, Division 2, Chapter 2.7 Model Water Efficient Landscape Ordinance (MWELO) and require submitted of Landscape and Irrigation plans per the Governors' Drought Executive Order of 2015. The Landscape and Irrigation plans shall be submitted to the Department of Public Works and Planning, Site Plan Review (SPR) Unit for review and approval prior to the issuance of Building Permits. Any proposed driveway should be a minimum of 24 feet and a maximum of 35 feet in width as approved by the Road Maintenance and Operations Division. If only the driveway is to be paved, the first 100 feet off of the edge of the ultimate right-of-way shall be concrete or asphalt. All proposed signs shall be submitted to the Department of Public Works and Planning permits counter to verify compliance with the Zoning Ordinance. Note: These requirements will be addressed through Site Plan Review. 	

	Notes
4.	To address development impacts resulting from the project, the Fresno Metropolitan Flood Control District requires the following:
	 No encroachments, including, but not limited to, foundations, roof overhangs, swimming pools and trees, shall be permitted into an existing 20-foot-wide storm drain easement that runs parallel to the easterly property line of the subject property. All drainage shall be directed easterly to the existing private on-site inlet located in the northeast corner of the property. No on-site storm water retention basin shall be required, provided the run-off can be safely conveyed to the Master Plan inlet(s). FMFCD shall review the drainage and grading plan prior to its approval by the County, and the project shall pay the service charge related to the Notice of Requirement (NOR) and Grading Plan review.
5.	To address air quality impacts resulting from the project, the following San Joaquin Valley Air Pollution Control District rules may apply:
	 Regulation VIII (Fugitive Dust Rules) Rule 4102 (Nuisance) Rule 4601 (Architectural Coatings) Rule 4641 (Cutback, Slow Cure, and Emulsified Asphalt Paving and Maintenance Operations) Rule 4002 (National Emission Standards for Hazardous Air Pollutants) in the event an existing building will be renovated, partially demolished or removed
6.	An encroachment permit shall be obtained from the Road Maintenance and Operations Division of the Fresno County Department of Public Works and Planning if any improvements are constructed on the existing driveway approaches.
7.	The Fresno Irrigation District's (FID) Little Teague Canal No. 415 runs southerly along the west side of Preuss Drive and crosses Nees Avenue approximately 75 feet west of the subject property, and FID's Big Dry Creek No. 150 runs southerly and crosses Nees Avenue approximately 800 feet west of the subject property. FID shall review plans for any street and/or utility improvements along Nees Avenue or near the canal crossing.
8.	To address site development impacts resulting from the project, the Development Engineering Section of the Fresno County Department of Public Works and Planning requires the following:
	 Any additional run-off generated by the proposed development of the site cannot be drained across property lines and must be retained or disposed of per County Standards. An Engineered Grading and Drainage Plan shall be required to show how additional storm water run-off generated by the proposed development will be handled without adversely impacting adjacent properties. A Grading Permit or Voucher shall be required for any grading that has been done without a permit and any grading proposed with this application. More than one acre of land disturbed by the project would require preparation and submittal of an SWPPP (Storm Water Pollution Prevention Plan) and NOI (Notice of Intent) prior to issuance of a grading permit. If not already present, a 10-foot by 10-foot corner cut-off shall be improved for sight distance purposes at the existing driveways accessing Preuss Drive. An on-site turn around shall be required for vehicles leaving the site to enter the Arterial Road (Nees Avenue) in a forward motion, and no more than one direct access to the Arterial road shall be allowed.

	Notes
9.	The project shall comply with California Code of Regulations Title 24 - Fire Code. Prior to receiving Fresno County Fire Protection District (FCFPD) conditions of approval for the subject application, plans must be submitted to the County of Fresno Department of Public Works and Planning for review. It is the Applicant's responsibility to deliver a minimum of three sets of plans to FCFPD. In addition, the property shall annex to Community Facilities District (CFD) No. 2010-01 of FCFPD.
10.	To address health impacts resulting from the project, the Fresno County Department of Public Health, Environmental Health Division requires the following:
	 The proposed expansion of the existing facility may prompt an increase in church attendees. If the operation of the facility exceeds the maximum capacity of the sewage disposal system, the septic system shall be evaluated by an appropriately-licensed contractor for adequacy. The certification shall be completed by a company holding the minimum of a C42 California State Contractors License with experience in septic systems. The Uniform Plumbing Code does not allow an impervious surface over the area of the drain field for an individual sewage disposal system. Disposal fields, trenches, and leaching beds shall not be paved over or covered by concrete or a material that is capable of reducing or inhibiting a possible evaporation of sewer effluent.
	• Churches currently do not meet the definition of a retail food facility in the California Retail Food Code (CalCode), Section 113789(c)(3), provided that the church gives or sells food to its members and guests, and not to the general public, at an event that occurs not more than three (3) days in any ninety-day period. However, based on the Applicant's Operational Statement (Item #2), the church averages about 20 weddings a year and funeral services. Prior to issuance of building permits, the Applicant will be required to submit complete food facility plans and specifications to the Fresno County Department of Public Health, Environmental Health Division, for review and approval.
	The Applicant may be required to apply for and obtain a permit to operate a food facility from the Fresno County Department of Public Health, Environmental Health Division.
	The project has the potential to expose nearby residences to elevated noise levels and shall conform to the Fresno County Noise Ordinance.
	To address health impacts resulting from the demolition of the existing structure on the property, the Fresno County Department of Public Health, Environmental Health Division requires the following:
	 Should the structure have an active rodent or insect infestation, the infestation should be abated prior to remodel of the structure in order to prevent the spread of vectors to adjacent properties. In the process of demolition of the existing structure, if asbestos-containing construction materials or materials coated with lead-based paints are encountered, the San Joaquin Valley Air Pollution Control District shall be contacted. If the structure was constructed prior to 1979 or if lead-based paint is suspected to have been used in the structure, then, prior to remodel work, the contractor should contact the California Department of Public Health, Childhood Lead Poisoning Prevention Branch, United States Environmental Protection Agency, Region 9 and State of California, Industrial Relations Department, Division of Occupational Safety and Health, Consultation Service (CAL-OSHA) for current regulations and requirements. Any construction materials deemed hazardous as identified in the demolition process must be characterized and disposed of in accordance with current federal, state, and local requirements.

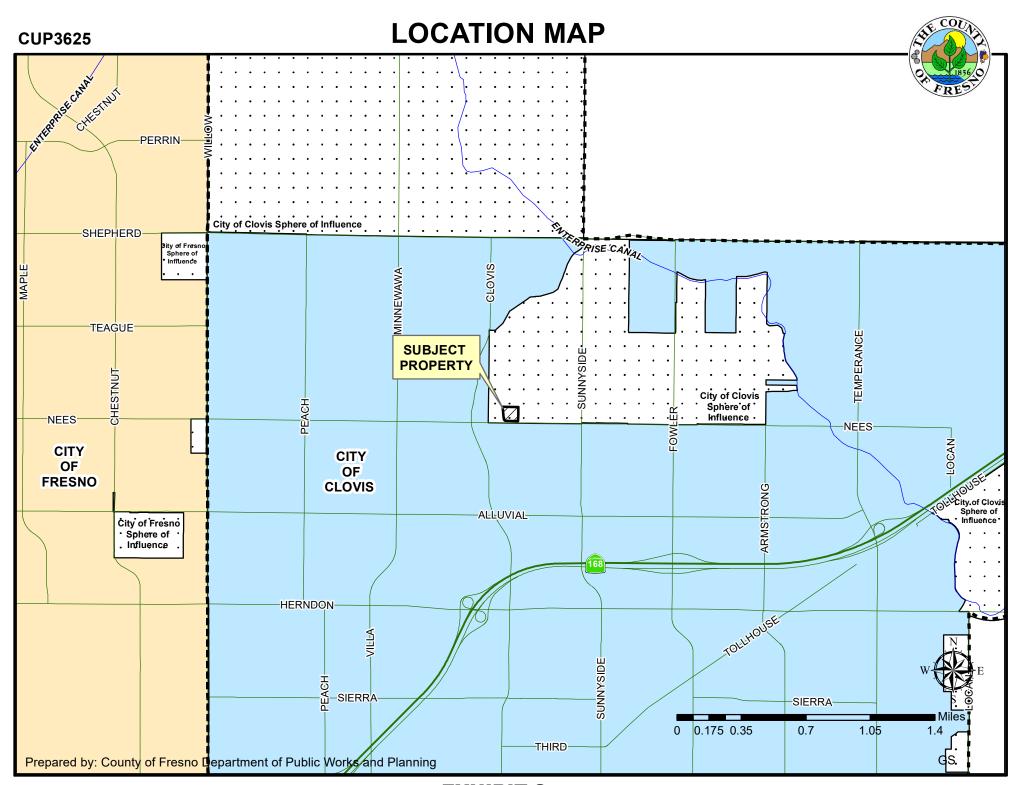
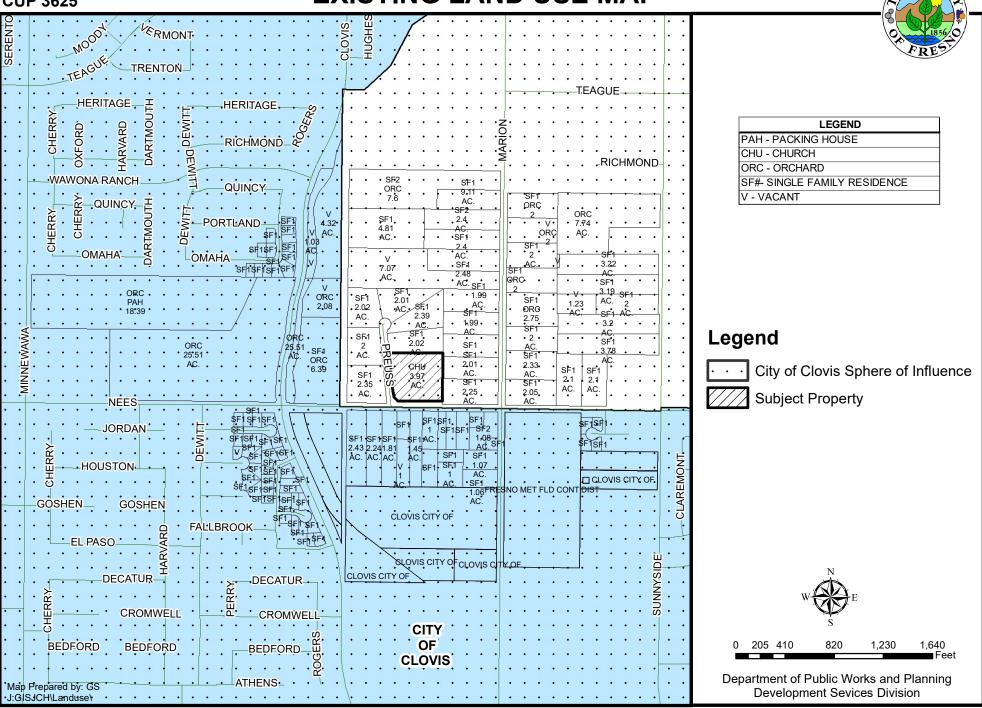


EXHIBIT 2

EXISTING LAND USE MAP



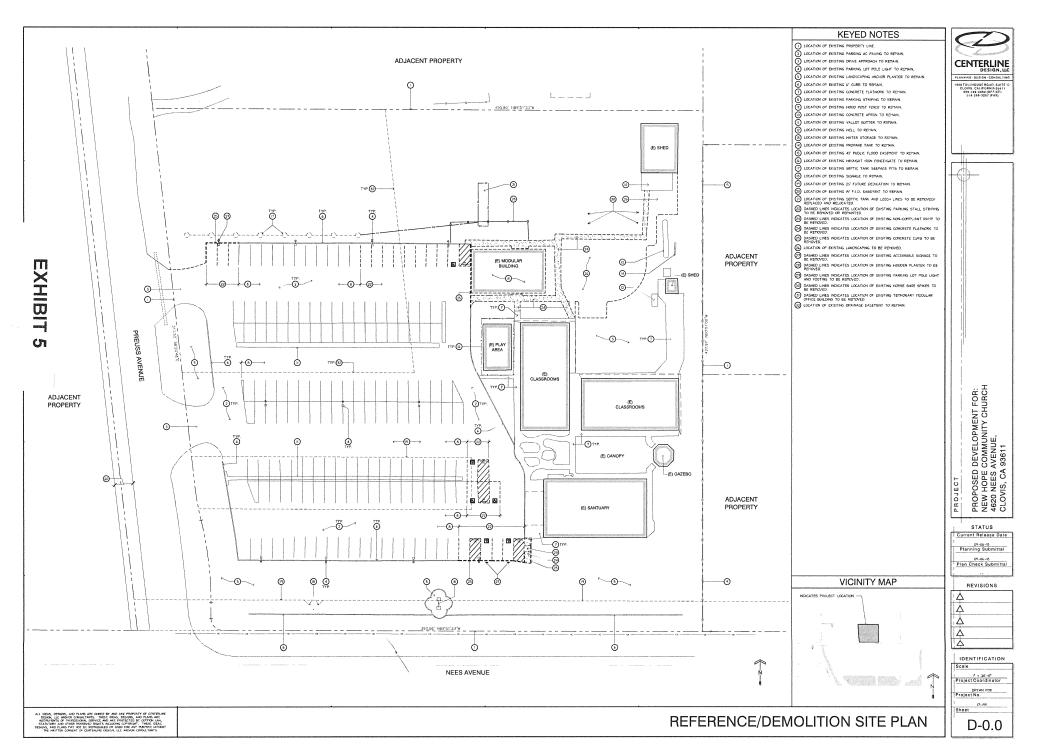
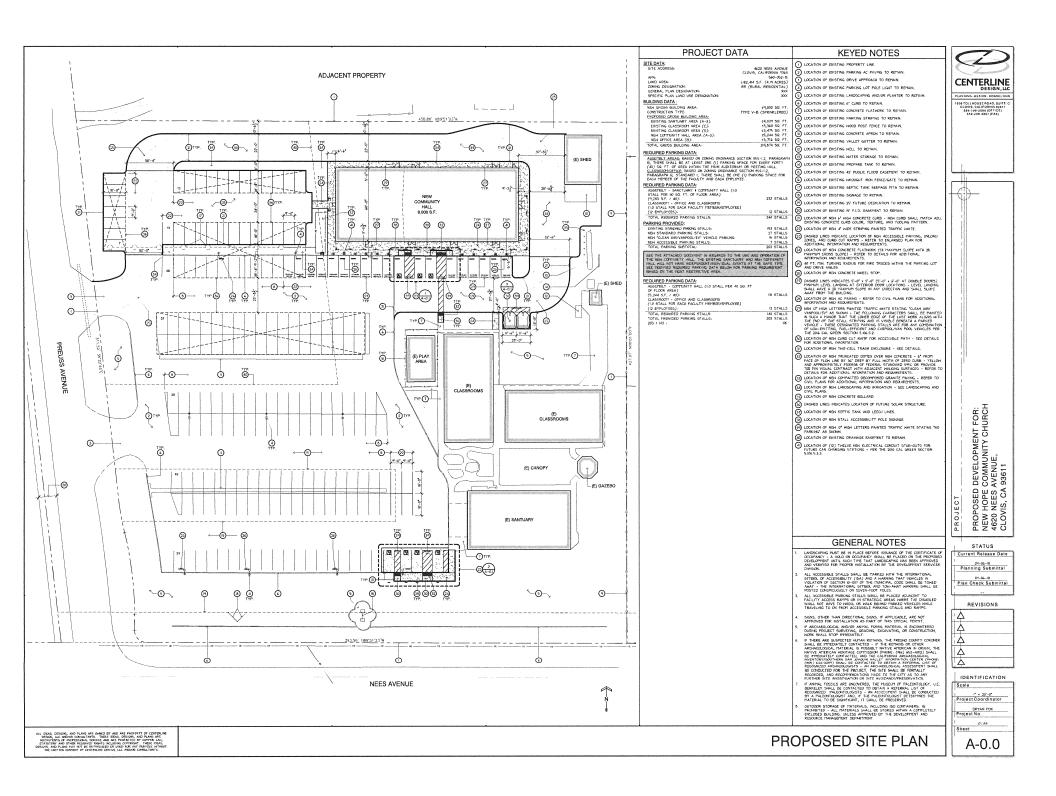
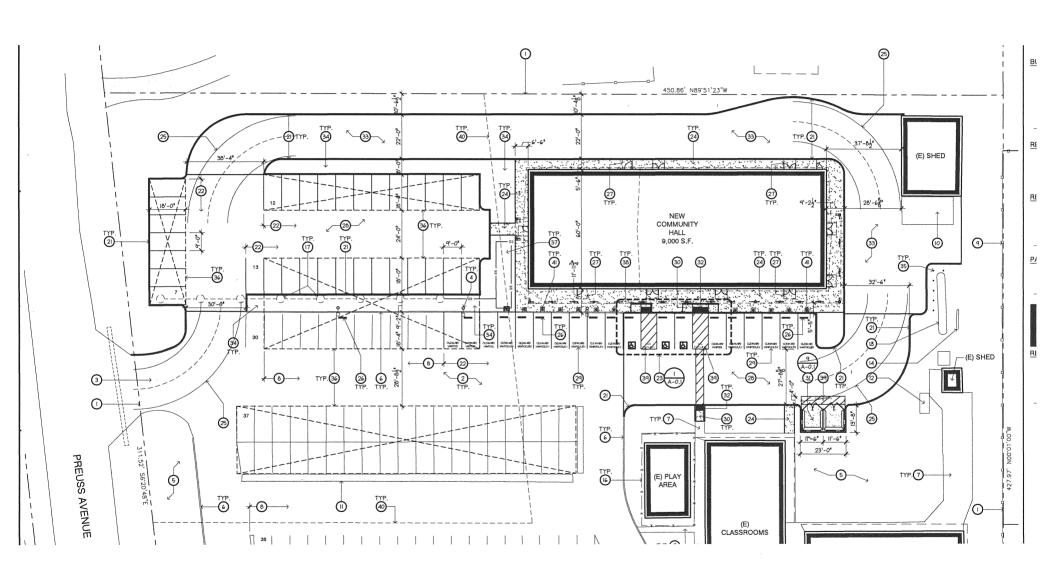



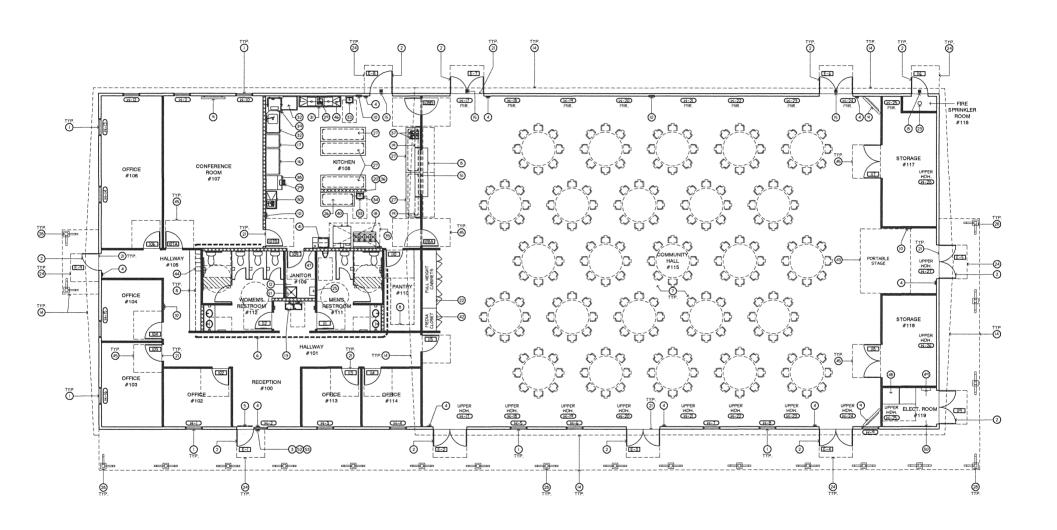
EXHIBIT 5






SITE PLAN (Enlarged)





FLOOR PLAN (Enlarged)





November 09, 2018

County of Fresno Department of Public Works and Planning 2220 Tulare Street Fresno, CA 93721

NOV 1 5 2018

DEPARTMENT OF PUBLIC WORKS
AND PLANNING
DEVELOPMENT SERVICES DIVISION

EXISTING CHURCH / NEW COMMUNITY HALL OPERATIONAL STATEMENT

Subject Project:

Adding a New Ground-Up Community Hall Building to an Existing Church Site.

Subject Property:

4620 Nees Avenue Clovis, CA 93611 APN: **560-052-15**

Hours of Operation: Normal Business hours Monday - Friday from 8:00am to 4:00pm

Sunday 8:00am to 12:00pm

Special Event hours Monday - Sunday Varies

<u>Special Note:</u> Regarding the use and operation of the new Community Hall Building, the existing Sanctuary and new Community Hall Building will not have independent / individual events at the same time. Parking requirements are based on the most restrictive area.

1. Nature of Use / Project Description:

New Hope Community Church is an independent, Protestant congregation of worshipers established in 1979 that has met at this site since 1989.

The proposed development consists of adding a ±9,000 S.F. Community Hall Building to the existing New Hope Community Church site. The Community Hall Building will consist of an event area of ±5,058 S.F., along with ±3,942 S.F. of new office space that will accommodate the existing employees. This new Community Hall Building will be positioned where the existing, to be removed, modular office building is currently located.

2. Operational Time Limits:

Indoor Worship services are conducted weekly on Sunday mornings (approximately 8am until 12:00pm) and Wednesday evenings (approximately 6:30 pm until 9 pm. Youth activities, adult Bible Studies and other events are often scheduled throughout the week as early as 5:30 am and generally never lasting later than 9:30 pm. The Church averages about 20 weddings a year on Saturdays between the hours of 10 am and 8 pm. Funeral Services are held as requested and needed by member families and/or local families without a regular church home. The proposed Community Building is for the support and enhancing the ability to serve the members of the congregation and community.

3. Number of Visitors:

Average attendance in worship services is approximately 550 each Sunday in three services, none of which exceeds 300. Approximately 75-100 people participate in Wednesday evening activities, and other groups that meet throughout the week generally do not exceed 100 in number.

4. Number of Employees:

The Church staff currently consists of 5 full-time employees, 4 part-time employees and a variable number of volunteers throughout the week. Church office hours are from 8 am − 4 pm Monday through Friday. № on-site caretaker. An additional 2 staff member are anticipated to be hired.

5. Service/Delivery Vehicles:

The church owns/operates no service of delivery vehicles and is visited by such vehicles an average of perhaps once per day during the week.

6. Access to the Site:

The Site is on the North East corner of Nees Avenue and Pruess, access to the site is off Preuss Drive, a public, paved road.

7. Number of Parking Spaces:

Site Parking consists of 153 existing parking stalls, 27 new standard parking stalls 16 new "Clean Air/Vanpool/EV" parking stalls and 7 accessible parking stalls for a total of 203 parking stalls.

8. Any goods to be sold on site:

There will not be any goods sold on site.

9. What equipment is used:

There will be new commercial kitchen equipment to be installed and used within the new Community Hall Building that will be used for Wedding and Funeral receptions. No outdoor equipment will be added to this site as a part of this new development.

10. What supplies or materials are used and how are they stored:

There are no supplies or materials to be used or stored as part of this project.

11. Does the use cause an unsightly appearance:

The new Community Hall Building will not cause any unsightly appearance (noise, glare, dust, odor).

12. List any solid or liquid wastes to be produced.

During a special event in the new Community Hall Building, solid waste will be produced. It will be disposed of in the new trash enclosure and will be picked up by the local trash service company. (Currently 3 cu yards of solid waste per week). Liquid waste will be disposed via the on site septic system.

13. Estimated volume of water to be used (gallons per day):

Monday – Friday possibly 100 gallons per day, 300 gallons of water used per day on Sundays and special events. Source of water is on site wells.

14. Describe any proposed advertising including size, appearance and placement:

There is no proposed signage as part of this project.

15. Will existing building be used or will new building be constructed:

The proposed development consists of a new $\pm 9,000$ S.F. Community Hall Building to the existing New Hope Community Church site. The Community Hall Building will consist of an event area of $\pm 5,058$ S.F., along with $\pm 3,942$ S.F. of new office space that will accommodate the existing employees. The existing Modular Office Building will be removed to construct the Community Hall. The existing Sanctuary and classroom buildings are to remain.

16. Explain which buildings or what portion of building will be used in the operation: See #15 above.

17. Will any outdoor lighting or an outdoor amplification system be used?:

The only outdoor lighting will be the parking lot lighting, one of the existing parking lot light poles will be removed to make way for a new drive aisle. No outdoor sound amplification system as a part of this project. The existing lighted church sign on Nees Ave. is to remain. No additional permanent lighting or sound amplification equipment will be used for any outdoor activities, temporary portable equipment may be occasionally used.

18. Landscaping or fencing proposed?:

Additional landscaping will be added to the area between and around the new parking bucket and thenew Community Hall Building. No additional fencing is proposed.

19. Any other information that will provide a clear understanding of the project or operation: None at this time.

20. Identify all Owners, Officers and/or Board Members for each application submitted:

Officers/Board Members – 17 total:

Timothy M Rolen - Senior Pastor

Mark Addis - Associate Pastor

Teddy Miller – Youth Pastor

Lonnie Rolen - Pastor Emeritus

Rich Smith - Counseling Pastor

Gil Hernandez – Missions Pastor

John Longstaff – Chairman of Board

Mark Addis

Brandon Best

Mike Chin

Bill Eccles

Jerry Molinari

Teddy Miller

Phil Panos

Esau Quintero

Brian Uyemura

Jim Watson

Should you have any questions, please do not hesitate to call.

Thank you,

Roger Hurtado

Architect

Centerline Design, LLC

Conditions of Approval

CUP No. 2245

- 1. Development and operation of the church shall be in substantial conformance with the site plan, building elevations, and operational statement approved by the Commission.
- 2. A Site Plan Review shall be submitted to and approved by the Director of Public Works & Development Services Department in accordance with the provisions of Section 874 of the Fresno County Zoning Ordinance. Requirements to be addressed under the Site Plan Review include but not limited to, drainage and grading, parking and circulation, landscaping, sign location, dedication of right-of-way and road improvements along E. Nees Avenue and other improvements.
- 3. All buildings shall utilize earth-tone colors and shall maintain a common architectural style.
- 4. Only one point of access to E. Nees Avenue shall be allowed.
- 5. All outdoor listing shall be hooded and arranged so as not to create a nuisance to the neighboring parcels.
- 6. The 20-foot sideyard setback along the westerly property line shall be landscaped in a manner that substantially screen the lot from view of the adjacent property to the west. All landscaping shall be maintained in a healthful condition.

Conditions of Approval

CUP No. 3507

- *1. All outdoor lighting shall be hooded and directed downward so as to not shine toward adjacent properties and public streets.
- *2. As required by the State Water Resources Control Board (SWRCB), Department of Drinking Water (DDW), within 18 months, or by December 31, 2017, the church shall remove Well No. 1 from any domestic uses, and shall connect Well No. 2 to the domestic water system serving all church facilities. Evidence that this has occurred shall be provided to the Fresno County Department of Public Works and Planning and the SWRCB-DDW.
- 3. Development of the property shall be in accordance with the Site Plan, Floor Plan, Building Elevations and Operational Statement approved by the Commission.
- 4. All Conditions of Conditional Use Permit No. 2245 shall remain in full force and effect except where superseded by this application.
- 5. Proposed operations of the facility include the use of a caterer to provide food and beverages (no food shall be prepared on site); the food and beverages shall be provided by a caterer permitted by the Fresno County Department of Public Health, Environmental Health Division.

*MITIGATION MEASURE – Measure specifically applied to the project to mitigate potential adverse environmental effects identified in the environmental document.



County of Fresno

DEPARTMENT OF PUBLIC WORKS AND PLANNING STEVEN E. WHITE, DIRECTOR

EVALUATION OF ENVIRONMENTAL IMPACTS

APPLICANT: Roger Hurtado on behalf of New Hope Community Church of Clovis,

Inc.

APPLICATION NOS.: Initial Study Application No. 7555 and Classified Conditional

Use Permit Application No. 3625

DESCRIPTION: Allow expansion to an existing church to include a 9,000

square-foot community hall with parking and related facilities on a 3.97-acre parcel in the RR (Rural Residential, two-acre

minimum parcel size) Zone District.

LOCATION: The project site is located on the northeast corner of N.

Preuss Drive and E. Nees Avenue, approximately 60 feet north of the nearest city limits of the City of Clovis (4620 E. Nees Avenue, Clovis) (SUP. DIST. 5) (APN 560-052-15).

I. AESTHETICS

Except as provided in Public Resources Code Section 21099, would the project:

- A. Have a substantial adverse effect on a scenic vista; or
- B. Substantially damage scenic resources, including, but not limited to, trees, rock outcroppings, and historic buildings within a state scenic highway?

FINDING: NO IMPACT:

The project is located in a rural residential area with sparsely located single-family residences and agricultural fields. Neither the project site nor any surrounding land use contain features typically associated with scenic vistas (*e.g.*, ridgelines, peaks, overlooks) that the project could affect. The project site contains no trees, rock outcropping, or historic buildings. Nees Avenue, which provides access to the site, is not a scenic drive in the County General Plan. The project will not affect scenic resources.

C. In non-urbanized areas, substantially degrade the existing visual character or quality of public views of the site and its surroundings? (Public views are those that are experienced from publicly accessible vantage point). If the project is in an urbanized area, would the project conflict with applicable zoning and other regulations governing scenic quality?

FINDING: LESS THAN SIGNIFICANT IMPACT:

The project site is developed with a church and related facilities. The existing improvements include a 4,100 square-foot sanctuary, 3,500 square-foot children's center, 3,200 square-foot education building, 2,150 square-foot administration building, children's play area, gazebo, shed, water well and parking.

The improvements proposed by this application include a 9,000 square-foot community hall building with parking and related facilities. The building layout includes a 5,058 square-foot event area along with an approximately 3,942 square feet of new office space that will accommodate the existing employees. The northerly most portion of the site will accommodate the building and the parking by removing the existing 2,150 square-foot administration building (modular) and redesigning a portion the existing parking.

The project site is located in rural residential neighborhood. Surrounding land uses include single-family homes on parcels ranging from one acre to 2.2 acres. Sparsely located orchard on small lots also exist in the area.

The proposed community hall building is 26 feet in height and will be set back approximately 55 feet from the nearest single-family residence to the north. The building height and construction will match with the existing single-family homes on the neighboring parcels. As such, the project will have a less than significant impact on the existing visual quality of the site and its surroundings.

D. Create a new source of substantial light or glare which would adversely affect day or nighttime views in the area?

FINDING: LESS THAN SIGNIFICANT IMPACT WITH MITIGATION INCORPORATED:

According to the applicant's Operational Statement, the project will install outdoor lighting in the parking area. Outdoor lighting may also be required on the building exterior. Potential light and glare impacts resulting from this proposal would be less than significant, in that a mitigation measure would require all lighting to be hooded and directed as to not shine toward adjacent properties and public streets.

* <u>Mitigation Measure</u>

1. All outdoor lighting shall be hooded and directed downward so as to not shine toward adjacent properties and public streets.

II. AGRICULTURAL AND FORESTRY RESOURCES

In determining whether impacts to agricultural resources are significant environmental effects, lead agencies may refer to the California Agricultural Land Evaluation and Site Assessment Model (1997) prepared by the California Dept. of Conservation as an optional model to use in assessing impacts on agriculture and farmland. In determining

whether impacts to forest resources, including timberland, are significant environmental effects, lead agencies may refer to information compiled by the California Department of Forestry and Fire Protection regarding the state's inventory of forest land, including the Forest and Range Assessment Project and the Forest Legacy Assessment project; and forest carbon measurement methodology in Forest Protocols adopted by the California Air Resources Board. Would the project:

- A. Convert Prime Farmland, Unique Farmland, or Farmland of Statewide Importance, as shown on the maps prepared pursuant to the Farmland Mapping and Monitoring Program of the California Resources Agency, to non-agricultural use; or
- B. Conflict with existing zoning for agricultural use, or a Williamson Act Contract; or
- C. Conflict with existing zoning for forest land, timberland or timberland zoned Timberland Production; or
- D. Result in the loss of forest land or conversion of forest land to non-forest use; or
- E. Involve other changes in the existing environment which, due to their location or nature, could result in conversion of Farmland to non-agricultural use or conversion of forest land to non-forest use?

FINDING: NO IMPACT:

The project site is not farmland, forest land, or timberland. The site is classified as Rural Residential Land on the 2014 Fresno County Important Farmland Map and is developed with a church facility. A church is an allowed use on the property subject to a discretionary land use application and adherence to the applicable General Plan Policies.

III. AIR QUALITY

Where available, the significance criteria established by the applicable air quality management district or air pollution control district may be relied upon to make the following determinations. Would the project:

- A. Conflict with or obstruct implementation of the applicable Air Quality Plan; or
- B. Result in a cumulatively considerable net increase of any criteria pollutant for which the project region is non-attainment under an applicable federal or state ambient air quality standard; or
- C. Expose sensitive receptors to substantial pollutant concentrations?

FINDING: LESS THAN SIGNIFICANT IMPACT:

The San Joaquin Valley Unified Air Pollution Control District (Air District) reviewed and expressed no concerns with the project.

The project may be subject to the following Air District Rules: Air District Regulation VIII (Fugitive PM-10 Prohibitions), Rule 4102 (Nuisance), Rule 4601 (Architectural Coatings), Rule 4641 (Cutback, Slow, Cure, and Emulsified Asphalt Paving and Maintenance Operations), and Rule 4002 (National Emission Standards for Hazardous Air Pollutants) in the event an existing building will be renovated, partially demolished or removed. These requirements will be included as Project Notes.

D. Result in other emissions (such as those leading to odors) adversely affecting a substantial number of people?

FINDING: NO IMPACT:

The project will not create objectionable odors to affect people on or around the project site.

IV. BIOLOGICAL RESOURCES

Would the project:

- A. Have a substantial adverse effect, either directly or through habitat modifications, on any species identified as a candidate, sensitive, or special-status species in local or regional plans, policies, or regulations, or by the California Department of Fish and Wildlife or U.S. Fish and Wildlife Service; or
- B. Have a substantial adverse effect on any riparian habitat or other sensitive natural community identified in local or regional plans, policies, regulations, or by the California Department of Fish and Wildlife or U.S. Fish and Wildlife Service; or
- C. Have a substantial adverse effect on state or federally-protected wetlands (including, but not limited to, marsh, vernal pool, coastal, etc.) through direct removal, filling, hydrological interruption, or other means; or
- D. Interfere substantially with the movement of any native resident or migratory fish or wildlife species or with established native resident or migratory wildlife corridors, or impede the use of native wildlife nursery sites?

FINDING: NO IMPACT:

The projects site is located in a rural residential area and currently developed with improvements related to a church. The proposed development (community hall, parking lot) will be confined within the existing, pre-disturbed, northerly portion of the property. The site and the neighboring parcels have also been pre-disturbed with the residential development/farming and as such do not provide habitat for state- or federally-listed species. Additionally, the site does not contain any riparian features, wetlands, or waters under the jurisdiction of the United States.

The California Department of Fish and Wildlife and the U.S. Fish and Wildlife Service reviewed the proposal and expressed no concerns with the project.

- E. Conflict with any local policies or ordinances protecting biological resources, such as a tree preservation policy or ordinance; or
- F. Conflict with the provisions of an adopted Habitat Conservation Plan, Natural Community Conservation Plan, or other approved local, regional, or state Habitat Conservation Plan?

FINDING: NO IMPACT:

The project will not conflict with any local policies or ordinances protecting biological resources or be in conflict with an approved local regional or state habitat conservation plan.

V. CULTURAL RESOURCES

Would the project:

- A. Cause a substantial adverse change in the significance of a historical resource pursuant to Section 15064.5; or
- B. Cause a substantial adverse change in the significance of an archaeological resource pursuant to Section 15064.5; or
- C. Disturb any human remains, including those interred outside of formal cemeteries?

FINDING: NO IMPACT:

The project site is not in an area designated to be highly or moderately sensitive for archeological resources. The project will have no impact on historical, archeological, or paleontological resources.

VI. ENERGY

Would the project:

A. Result in potentially significant environmental impact due to wasteful, inefficient, or unnecessary consumption of energy resources, during project construction or operation?

FINDING: NO IMPACT:

The project involves expansion of an existing church facility. The proposed expansion will be similar in construction and operation to the existing facility and would not result in wasteful, inefficient, or unnecessary consumption of energy resources.

B. Conflict with or obstruct a state or local plan for renewable energy or energy efficiency?

FINDING: NO IMPACT:

The project will not obstruct a state or local plan for renewable energy.

VII. GEOLOGY AND SOILS

Would the project:

- A. Directly or indirectly cause potential substantial adverse effects, including the risk of loss, injury, or death involving:
 - 1. Rupture of a known earthquake fault, as delineated on the most recent Alquist-Priolo Earthquake Fault Zoning Map issued by the State Geologist for the area or based on other substantial evidence of a known fault?
 - 2. Strong seismic ground shaking?
 - 3. Seismic-related ground failure, including liquefaction?
 - 4. Landslides?

FINDING: NO IMPACT:

The project site is not located within a known fault zone or area of known landslides. As such, the project will not create a risk or expose people or structures to earthquake rupture, strong seismic ground shaking, seismic-related ground failure, liquefaction or landslides.

B. Result in substantial soil erosion or loss of topsoil?

FINDING: LESS THAN SIGNIFICANT IMPACT:

Compaction and over covering of soil will result due to the construction of buildings and structures for the project. Changes in topography and erosion could also result from site grading.

The Development Engineering Section of the Development Services and Capital Projects Division reviewed the proposal and requires the following: 1) any additional run-off generated by the proposed development of the site cannot be drained across property lines and must be retained or disposed of per County Standards; 2) an Engineered Grading and Drainage Plan shall be required to show how additional storm water run-off generated by the proposed development will be handled without adversely impacting adjacent properties; and 3) a Grading Permit or Voucher shall be required for any grading that has been done without a permit and any grading proposed with this application. These requirements will be included as Project Notes and addressed through Site Plan Review recommended as a Condition of Approval.

- C. Be located on a geologic unit or soil that is unstable, or that would become unstable as a result of the project, and potentially result in on-site or off-site landslide, lateral spreading, subsidence, liquefaction, or collapse; or
- D. Be located on expansive soil as defined in Table 18-1-B of the Uniform Building Code (1994), creating substantial direct or indirect risks to life or property?

FINDING: NO IMPACT:

See discussion above in Section VII. A. The project development would implement all applicable requirements of the most recent California Building Standards Code and as such would not expose persons to hazards associated with seismic design of buildings and shrinking and swelling of expansive soils.

E. Have soils incapable of adequately supporting the use of septic tanks or alternative waste water disposal systems where sewers are not available for the disposal of waste water?

FINDING: LESS THAN SIGNIFICANT IMPACT WITH MITIGATION INCORPORATED:

Individual sewage disposal systems currently serve the existing church facility. The City of Clovis sewer line is not near the property. As such, the property cannot connect to the City of Clovis sanitary sewer system at this time. Per the City of Clovis review of the proposal, if the project does not connect to the City of Clovis sewer, the applicant shall enter into an agreement to connect to the City sewer, abandon the septic system and pay development fees upon annexation of the site into the City. This requirement will be included as a mitigation measure as noted below.

* Mitigation Measure:

1. To mitigate the potential for groundwater contamination from the existing septic system, prior to issuance of building permits, the Applicant shall enter into an agreement with the City of Clovis to connect to the City sewer system upon annexation of the property to the City and availability of a sewer main at the property frontage, abandon the existing septic system per Code requirements, and pay sewer service connection fees to the City.

The Fresno County Department of Public Health, Environmental Health Division (Health Department) reviewed the proposal and stated that the subject parcel can accommodate the existing on-site sewage disposal system expansion area and the mandatory setbacks and policy requirements as established with the implementation of the Fresno County Tier 2 Local Area Management Plan (LAMP), on-site wastewater treatment system (OWTS) policy and California Plumbing Code. Further: 1) if the operation of the facility exceeds the maximum capacity of the sewage disposal system, the septic system shall be evaluated by an appropriately-licensed contractor for adequacy; and 2) disposal fields, trenches, and leaching beds shall not be paved over

or covered by concrete or a material that is capable of reducing or inhibiting a possible evaporation or sewer effluent. These requirements will be included as Project Notes.

C. Directly or indirectly destroy a unique paleontological resource or site or unique geologic feature?

FINDING: NO IMPCT:

See discussion above in Section V. CULTURAL RESOURCES

VIII. GREENHOUSE GAS EMISSIONS

Would the project:

- A. Generate greenhouse gas emissions, either directly or indirectly, that may have a significant impact on the environment; or
- B. Conflict with an applicable plan, policy or regulation adopted for the purpose of reducing the emissions of greenhouse gases?

FINDING: NO IMPACT:

The San Joaquin Valley Air Pollution Control District expressed no concerns with the project related to the greenhouse gas emissions. The project will adhere to the Air District Rules noted above in Section III. A.B.C.D. Air Quality.

VIII. HAZARDS AND HAZARDOUS MATERIALS

Would the project:

- A. Create a significant hazard to the public or the environment through the routine transport, use, or disposal of hazardous materials; or
- B. Create a significant hazard to the public or the environment through reasonably foreseeable upset and accident conditions involving the release of hazardous materials into the environment; or
- C. Emit hazardous emissions or handle hazardous or acutely hazardous materials, substances, or waste within one-quarter mile of an existing or proposed school?

FINDING: LESS THAN SIGNIFICANT IMPACT:

The Fresno County Department of Public Health, Environmental Health Division (Health Department) reviewed the project and requires the following pertaining to the demolition of the existing structure: 1) Should the structure have an active rodent or insect infestation, the infestation should be abated prior to remodel of the structure in order to prevent the spread of vectors to adjacent properties; 2) In the process of demolition of the existing structure, if asbestos-containing construction materials

coated with lead-based paints are encountered, the San Joaquin Valley Air Pollution Control District shall be contacted; 3) If the structure was constructed prior to 1979 or if lead-based paint is suspected to have been used in the structure, then, prior to remodel work, the contractor should contact the California Department of Public Health, Childhood Lead Poisoning Prevention Branch, United States Environmental Protection Agency, Region 9 and State of California, Industrial Relations Department, Division of Occupational Safety and Health, Consultation Service (CAL-OSHA) for current regulations and requirements; and 4) Any construction materials deemed hazardous as identified in the demolition process must be characterized and disposed of in accordance with current federal, state, and local requirements. These requirements will be included as Project Notes.

The project is not located within one quarter-mile of a school. The nearest school, Buchanan High School, is over one half-mile northwest of the project site.

D. Be located on a site which is included on a list of hazardous materials sites compiled pursuant to Government Code Section 65962.5 and, as a result, would it create a significant hazard to the public or the environment?

FINDING: NO IMPACT:

The project site is not located on a hazardous materials site. As such, the future development proposal would not create a significant hazard to the public or the environment

E. Be located within an airport land use plan or, where such a plan has not been adopted, within two miles of a public airport or public use airport, would the project result in a safety hazard or excessive noise for people residing or working in the project area?

FINDING: NO IMPACT:

The project site is not located within an airport land use plan area, within two miles of a public use airport, or near a private airstrip. The nearest airport, Fresno-Yosemite International Airport, is approximately 4.8 miles south of the site.

F. Impair implementation of or physically interfere with an adopted emergency response plan or emergency evacuation plan?

FINDING: NO IMPACT:

The project site is located in an area where existing emergency response times for fire protection, emergency medical services, and sheriff protection meet adopted standards. The project does not include any characteristics (*e.g.*, permanent road closures) that would physically impair or otherwise interfere with emergency response or evacuation in the project vicinity. These conditions preclude the possibility of the proposed project conflicting with an emergency response or evacuation plan. No impacts would occur.

G. Expose people or structures, either directly or indirectly, to a significant risk of loss, injury or death involving wildland fires?

FINDING: NO IMPACT:

The project site is not within or adjacent to a wildland fire area. The project will not expose persons or structures to wildland fire hazards.

X. HYDROLOGY AND WATER QUALITY

Would the project:

A. Violate any water quality standards or waste discharge requirements or otherwise substantially degrade surface or ground water quality?

FINDING: LESS THAN SIGNIFICANT IMPACT:

The project will not violate any waste discharge requirement. See discussion above in Section VI. E. Geology and Soils.

The State Water Resources Control Board (SWRCB), Department of Drinking Water (DDW), reviewed the subject proposal, stated that the existing church is an existing public water system regulated by SWRCB-DDW, and expressed no concerns with the project. The agency also stated that the church has complied with the conditions imposed by CUP No. 3507 in 2016, which required the church to remove Well No. 1 from any domestic uses, and connect Well No. 2 to the domestic water system serving all church facilities.

The Regional Water Quality Control Board also reviewed the proposal and expressed no concerns related to impact on groundwater quality.

B. Substantially decrease groundwater supplies or interfere substantially with groundwater recharge such that the project may impede sustainable groundwater management of the basin?

FINDING: LESS THAN SIGNIFICANT IMPACT WITH MITIGATION INCORPORATED:

On-site water wells currently provide water to the existing on-site church facility. According to the Applicant's Operational Statement, the project will use an approximately 100 gallons of water per day on weekdays and 300 gallons of water on Sundays and during special events.

According to the City of Clovis review of the subject proposal, the City water line runs along Nees Avenue which fronts the property. The City requires that the property shall connect to the City of Clovis water system upon approval from LAFCo, abandon on-site wells and pay development fees. This requirement will be included as a mitigation measure as noted below.

* Mitigation Measure:

1. To mitigate groundwater overdraft, prior to issuance of building permits, the Applicant shall enter into an agreement with the City of Clovis to connect to the City water system upon annexation of the property to the City and availability of a water main at the property frontage, abandon the existing well per Code requirements, and pay water service connection fees to the City.

The subject property lies outside the County's water-short area. The Water and Natural Resources Division of the Fresno County Department of Public Works and Planning expressed no concerns related to water for the project.

- C. Substantially alter the existing drainage pattern of the site or area, including through the alteration of the course of a stream or river or through the addition of impervious surfaces, in a manner which would result in substantial erosion or siltation on or off site?
 - 1. Result in substantial erosion or siltation on- or off-site; or
 - 2. Substantially increase the rate or amount of surface runoff in a manner which would result in flooding on- or offsite; or
 - 3. Create or contribute runoff water which would exceed the capacity of existing or planned stormwater drainage systems or provide substantial additional sources of polluted runoff; or
 - 4. Impede or redirect flood flows?

FINDING: LESS THAN SIGNIFICANT IMPACT:

According to the Fresno Irrigation District's (FID), Little Teague Canal No. 415 runs southerly along the west side of Preuss Drive and crosses Nees Avenue approximately 75 feet west of the subject property, and FID's Big Dry Creek No. 150 runs southerly and crosses Nees Avenue approximately 800 feet west of the subject property. FID requires that plans for any street and/or utility improvements along Nees Avenue or near the canal crossing shall be reviewed by FID.

According to the Fresno Metropolitan Flood Control District (FMFCD), an existing 20-foot-wide storm drain easement runs parallel to the easterly property line of the subject property. FMFCD allows no encroachments into the easement, and requires that all drainage be directed easterly to the existing private on-site inlet located in the northeast corner of the property.

According to the Fresno Metropolitan Flood Control District (FMFCD), no on-site storm water retention basin is required provided the run-off can be safely conveyed to the Master Plan inlet(s); FMFCD shall review the drainage and grading plan prior to its approval by the County and the project shall pay the service charge related to the Notice of Requirement (NOR) and Grading Plan review.

As noted above in Section VI. B. Geology and Soils, any changes to the existing drainage pattern resulting from the proposed development on the property would require a Grading Permit or Voucher from the Development Engineering Section of the Fresno County Department of Public Works and Planning. Additionally, more than one acre of land disturbed by the project would require preparation and submittal of an SWPPP (Stormwater Pollution Prevention Plan) and NOI (Notice of Intent) prior to issuance of a grading permit.

The aforementioned requirements will be included as Project Notes.

D. In flood hazard, tsunami, or seiche zones, risk release of pollutants due to project inundation?

FINDING: NO IMPACT:

The project would not be inundated by seiche, tsunami, or mudflow. The project site does not contain nor is close to water features that could create seiche, tsunami, or mudflow conditions. No impact would occur.

E. Conflict with or obstruct implementation of a water quality control plan or sustainable groundwater management plan?

FINDING: NO IMPACT:

The project is not in conflict with any water quality control plan or sustainable groundwater management plan.

XI. LAND USE AND PLANNING

Would the project:

A. Physically divide an established community?

FINDING: NO IMPACT:

The project will not physically divide an established community. The project site is within a County island in the City of Clovis and pre-developed with a church. Adjoining parcels to the north, east and west are located in the County and parcels to the south are located in the City of Clovis and developed with single-family residences.

B. Cause a significant environmental impact due to a conflict with any land use plan, policy, or regulation adopted for the purpose of avoiding or mitigating an environmental effect?

FINDING: LESS THAN SIGNIFICANT IMPACT:

The project site is located within a County island in the City of Clovis. The City reviewed the proposal and expressed no concerns related to the project's conflict with the City's land use plan, policy, or regulation.

The subject property is designated for Rural Residential in the County-adopted Clovis Community Plan and is zoned RR (Rural Residential, two-acre minimum parcel size) in the County Zoning Ordinance. Churches are a compatible use on residentially-zoned properties, subject to approval of a discretionary land use application. The subject proposal meets the following General Plan policies:

General Plan Policy PF-C.17 requires that determination be made for discretionary land uses with respect to water quantity, sustainability, and impact on other water users. The project is not located in a water-short area and will connect to the City of Clovis water system upon LAFCo's approval and meeting the City's development standards. The Water and Natural Resources Division of the Fresno County Department of Public Works and Planning identified no water-related concerns with the project.

General Plan Policy PF-D.6 requires that the County shall permit on-site sewage disposal systems on parcels that have the area, soils and other characteristics that permit installation of such systems without threatening groundwater quality or posing health hazards. The City of Clovis sanitary sewer system is unavailable to serve the property at this time. As such, the project will utilize individual sewage disposal systems. According to the Fresno County Department of Public Health, the site can accommodate the system.

XII. MINERAL RESOURCES

Would the project:

- A. Result in the loss of availability of a known mineral resource that would be of value to the region and the residents of the state; or
- B. Result in the loss of availability of a locally-important mineral resource recovery site delineated on a local General Plan, Specific Plan or other land use plan?

FINDING: NO IMPACT:

No mineral resource impacts were identified in the analysis. The site is not located in a mineral resource area as identified in Policy OS-C.2 of the General Plan.

XIII. NOISE

Would the project result in:

A. Generation of a substantial temporary or permanent increase in ambient noise levels in the vicinity of the project in excess of standards established in the local general plan or noise ordinance, or applicable standards of other agencies; or B. Generation of excessive ground-borne vibration or ground-borne noise levels?

FINDING: LESS THAN SIGNIFICANT IMPACT:

The project proposes no outdoor sound amplification. Per the Fresno County Department of Public Health, Environmental Health Division, the project has the potential to expose nearby residences to elevated noise levels and therefore shall conform to the Fresno County Noise Ordinance. This will be included as a Project Note.

C. For a project located within the vicinity of a private airstrip or an airport land use plan or, where such a plan has not been adopted, within two miles of a public airport or public use airport, would the project expose people residing or working in the project area to excessive noise levels?

FINDING: NO IMPACT:

The project site is not located near an airport. The project will not expose people to airport noise. The nearest airport, Fresno-Yosemite International Airport, is approximately 4.8 miles south of the subject proposal.

XIV. POPULATION AND HOUSING

Would the project:

- A. Induce substantial unplanned population growth in an area, either directly (for example, by proposing new homes and businesses) or indirectly (for example, through extension of roads or other infrastructure); or
- B. Displace substantial numbers of existing people or housing, necessitating the construction of replacement housing elsewhere?

FINDING: NO IMPACT:

This proposal will not construct or displace housing and will not otherwise induce population growth.

XV. PUBLIC SERVICES

Would the project:

- A. Result in substantial adverse physical impacts associated with the provision of new or physically-altered governmental facilities, or the need for new or physically-altered governmental facilities, the construction of which could cause significant environmental impacts, in order to maintain acceptable service ratios, response times or other performance objectives for any of the public services?
 - 1. Fire protection?

FINDING: LESS THAN SIGNIFICANT IMPACT:

Fresno County Fire Protection District (CalFire) reviewed the proposal and express no concerns with the project. The project will require compliance with the California Code of Regulations Title 24 – Fire Code and approval of County-approved site plans by the Fire District prior to issuance of building permits by the County. The project will also require annexation to Community Facilities District (CFD) No. 2010-01 of the Fresno County Fire Protection District. These requirements will be included as Project Notes.

2. Police protection?

FINDING: NO IMPACT:

The Fresno County Sheriff's Department reviewed the proposal and expressed no concerns with the project.

3. Schools; or

4. Parks; or

5. Other public facilities?

FINDING: NO IMPACT:

The project will not affect school enrollment due to increase in population growth and will not result in the need for new or expanded park facilities, or other public facilities.

XVI. RECREATION

Would the project:

- A. Increase the use of existing neighborhood and regional parks or other recreational facilities such that substantial physical deterioration of the facility would occur or be accelerated; or
- B. Include recreational facilities or require the construction or expansion of recreational facilities, which might have an adverse physical effect on the environment?

FINDING: NO IMPACT:

Development of the project will not affect existing neighborhood or regional parks, nor require the expansion of recreational facilities.

XVI. TRANSPORTATION

Would the project:

- A. Conflict with a program, plan, ordinance or policy addressing the circulation system, including transit, roadway, bicycle and pedestrian facilities; or
- B. Would the project conflict or be inconsistent with CEQA Guidelines section 15064.3, subdivision (b)?

FINDING: LESS THAN SIGNIFICANT IMPACT WITH MITIGATION INCORPORATED:

According to the Applicant's Operational Statement, average attendance in worship services is approximately 550 each Sunday in three services generating 1,100 one-way traffic trips (550 round trips). Likewise, approximately 75 to 100 people participate in Wednesday evening activities (6:30 p.m. to 9:00 p.m.) generating up to 200 one-way traffic trips (100 round trips). Other groups that meet throughout the week do not exceed 100 in number. Additionally, full-time church employees generate 10 one-way traffic trips (5 round trips) and volunteers generate a variable number of traffic trips throughout the week. Furthermore, service/delivery vehicles generate an average of two one-way traffic trips (one round-trip) per day during the week.

The Design Division of the Fresno County Department of Public Works and Planning reviewed the proposal and determined that the project does not generate enough trips to warrant the need for a Traffic Impact Study. However, the project has the potential to block the only point of access (Preuss Drive) off Nees Avenue for several other residences. As such, a Traffic Management Plan (TMP) shall be required for the construction phase of the project. This requirement will be included as a Mitigation Measure:

* Mitigation Measure

1. The Applicant shall prepare a Traffic Management Plan (TMP) for the construction phase of the project. The TMP shall be reviewed and approval by the Design Division of the Fresno County Department of Public Works and Planning prior to issuance of building permit.

The Road Maintenance and Operations Division of the Fresno County Department of Public Works and Planning also reviewed the proposal and did not require a Traffic Impact Study for the project.

C. Substantially increase hazards due to a geometric design feature (e.g., sharp curves or dangerous intersections) or incompatible uses (e.g., farm equipment)?

FINDING: LESS THAN SIGNIFICANT IMPACT:

The project would not increase traffic hazards due to design features, as it does not propose to alter existing roadway designs within the project area.

According to the Road Maintenance and Operations Division (RMO) of the Fresno County Department of Public Works and Planning, Nees Avenue is classified as an

Arterial with an existing right-of-way width of 53 feet, and Preuss Drive is classified as a Local with an existing right-of-way of 30 feet east of the section line. No additional right-of-way is required for these streets. However, a Project Note would require that an encroachment permit shall be obtained from RMO if any improvements are constructed on the existing driveway approaches.

The City of Clovis also reviewed the proposal and stated that 70 feet right-of-way north of the centerline is required for Nees Avenue. Given the property may annex into the City of Clovis and Nees Avenue may get expanded according to the City's standard, a Condition of Approval would require that the project shall irrevocably offer the southerly 17 feet of the property as future right-of-way for Nees Avenue.

D. Result in inadequate emergency access?

FINDING: NO IMPACT:

The project design will not change any current emergency access to the project site. The site will continue to gain ingress and egress off Preuss Drive. Further review of emergency access will occur by Fresno County Fire Protection District prior to issuance of building permits by the County.

XVIII. TRIBAL CULTURAL RESOURCES

Would the project:

- A. Would the project cause a substantial adverse change in the significance of a tribal cultural resource, defined in Public Resources Code section 21074 as either a site, feature, place, cultural landscape that is geographically defined in terms of the size and scope of the landscape, sacred place, or object with cultural value to a California Native American tribe, and that is:
 - Listed or eligible for listing in the California Register of Historical Resources, or in a local register of historical resources as defined in Public Resources Code section 5020.1(k), or
 - 2. A resource determined by the lead agency, in its discretion and supported by substantial evidence, to be significant pursuant to criteria set forth in subdivision (c) of Public Resources Code Section 5024.1. In applying the criteria set forth in subdivision (c) of Public Resource Code Section 5024.1, the lead agency shall consider the significance of the resource to a California Native American tribe?

FINDING: No IMPACT:

The project will have no impact on Tribal Cultural Resources (TCRs) as defined in Public Resources Code Section 21074. The project was routed to the Table Mountain Rancheria, Santa Rosa Rancheria Tachi Yokut Tribe, Picayune Rancheria of Chukchansi Indians, and Dumna Wo Wah Tribal Governments. No tribe expressed any concerns with the project.

XIX. UTILITIES AND SERVICE SYSTEMS

Would the project:

A. Require or result in the relocation or construction of new or expanded water, wastewater treatment or storm water drainage, electric power, natural gas, or telecommunications facilities, the construction or relocation of which could cause significant environmental effects?

FINDING: LESS THAN SIGNIFICANT IMPACT:

See discussion above in Section VII.E. Geology and Soils and Section X. B. Hydrology and Water Quality.

B. Have sufficient water supplies available to serve the project and reasonably foreseeable future development during normal, dry and multiple dry years?

FINDING: LESS THAN SIGNIFICANT IMPACT:

See discussion above in Section X. B. Hydrology and Water Quality.

C. Result in a determination by the wastewater treatment provider which serves or may serve the project that it has adequate capacity to serve the project's projected demand in addition to the provider's existing commitments?

FINDING: LESS THAN SIGNIFICANT IMPACT:

See discussion above in Section VII.E. Geology and Soils.

- D. Generate solid waste in excess of State or local standards, or in excess of the capacity
 of local infrastructure, or otherwise impair the attainment of solid waste reduction goals;
 or
- E. Comply with federal, state, and local management and reduction statutes and regulations related to solid waste?

FINDING: NO IMPACT:

The project will not generate a significant amount of additional solid waste than currently generated by the current church facility. Any additional solid waste generated will have a less than significant impact on the local landfill. All solid waste disposal will be through regular trash collection service.

XX. WILDFIRE

If located in or near state responsibility areas or lands classified as very high fire hazard severity zones, would the project:

- A. Substantially impair an adopted emergency response plan or emergency evacuation plan, or telecommunications facilities, the construction or relocation of which could cause significant environmental effects; or
- B. Due to slope, prevailing winds, and other factors, exacerbate wildfire risks, and thereby expose project occupants to, pollutant concentrations from a wildfire or the uncontrolled spread of a wildfire; or
- C. Require the installation or maintenance of associated infrastructure (such as roads, fuel breaks, emergency water sources, power lines or other utilities) that may exacerbate fire risk or that may result in temporary or ongoing impacts to the environment; or
- D. Expose people or structures to significant risks, including downslope or downstream flooding or landslides, as a result of runoff, post-fire slope instability, or drainage changes?

FINDING: LESS THAN SIGNIFICANT IMPACT:

See discussion above in Section XV. A. 1. PUBLIC SERVICES

XXI. MANDATORY FINDINGS OF SIGNIFICANCE

Would the project:

A. Have the potential to substantially degrade the quality of the environment, substantially reduce the habitat of a fish or wildlife species, cause a fish or wildlife population to drop below self-sustaining levels, threaten to eliminate a plant or animal community, substantially reduce the number or restrict the range of a rare or endangered plant or animal or eliminate important examples of the major periods of California history or prehistory?

FINDING: NO IMPACT:

The project would not degrade the quality of the environment; reduce the habitat of a fish or wildlife species; cause a fish or wildlife population to drop below self-sustaining levels; threaten to eliminate a plant or animal community; or reduce the number or restrict the range of an endangered, rare, or threatened species. No impacts on biological resources or cultural resources were identified in the analysis.

B. Have impacts that are individually limited, but cumulatively considerable? ("Cumulatively considerable" means that the incremental effects of a project are considerable when viewed in connection with the effects of past projects, the effects of other current projects, and the effects of probable future projects)?

FINDING: LESS THAN SIGNIFICANT IMPACT:

The project has been analyzed for potential impacts, and appropriate project-specific Mitigation Measures have been developed to reduce project impacts to less than

significant levels. The project is required to comply with applicable County policies and ordinances. The incremental contribution by the proposed project to overall development in the area is less than significant.

The project will adhere to the permitting requirements and rules and regulations set forth by the Fresno County Grading and Drainage Ordinance, the San Joaquin Air Pollution Control District, and the California Code of Regulations Fire Code. The project analysis identifies no cumulatively considerable impacts other than Aesthetics, Geology and Soils, Hydrology and Water Quality and Transportation/Traffic, which will be addressed with the Mitigation Measures discussed in Section I. D., Section VI. E., Section IX. B. and Section XVI. A. B.

C. Have environmental effects, which will cause substantial adverse effects on human beings, either directly or indirectly?

FINDING: NO IMPACT:

No substantial adverse impacts on human beings, either directly or indirectly, were identified in the analysis.

CONCLUSION/SUMMARY

Based upon Initial Study (IS) No. 7555 prepared for Classified Conditional Use Permit Application No. 3625, staff has concluded that the project will not have a significant effect on the environment. It has been determined that there would be no impacts to agricultural and forestry resources, biological resources, cultural resources, energy, greenhouse gas emissions, mineral resources, population and housing, recreation, or tribal cultural resources.

Potential impacts related to air quality, hazards and hazardous materials, land use and planning, noise, public services, utilities and service systems and wildfire have been determined to be less than significant.

Potential impacts related to aesthetics, geology and soils, hydrology and water quality, and transportation have been determined to be less than significant with mitigation incorporated.

A Mitigated Negative Declaration is recommended and is subject to approval by the decision-making body. The Initial Study is available for review at 2220 Tulare Street, Suite A, street level, located on the southwest corner of Tulare and "M" Street, Fresno, California.

EA:ksn

G:\4360Devs&Pln\PROJSEC\PROJDOCS\CUP\3600-3699\3625\IS-CEQA\CUP 3625 IS wu.docx

File original and one copy with:			Space Below For County Clerk Only.						
Fresno County Clerk									
2221 Kern Street									
Fresno, California 93721									
		C	CLK-204	6.00 E04-73 R0	0-00				
22222			L AGENCY			County Clerk File No:			
111111111 Otaay (10) 140. 7000			ED MITIGATED DECLARATION			E-			
Responsible Agency (Name):			treet and P.O. Box):			City: Zip Code:			
Fresno County		20 Tulare St. Sixth Floor				Fresno		93721	
Agency Contact Person (Name and Title):			Area Code			Telephone Number:		Extension:	
Ejaz Ahmad, Planner				559	600-4204		N/A	N/A	
Project Applicant/Sponsor (Name):				ject Title:	I Title:				
Roger Hurtado/New Hope Community Church of Classified						onal Use Permit Applicat	ion (CUP)	No. 3625	
Clovis, Inc.									
Project Description:									
Allow expansion to an existing church to include a 9,000 square foot community hall with parking and related facilities on a									
3.97-acre parcel in the RR (Rural Residential, two-acre minimum parcel size) Zone District. The project site is located on the northeast corner of N. Preuss Drive and E. Nees Avenue, approximately 60 feet north of the nearest city limits of the									
City of Clovis (4620 E. Nees Avenue, Clovis) (SUP. DIST. 5) (APN 560-052-15).									
, ,									
Justification for Negative Declaration:									
Based upon the Initial Study (IS 7555) prepared for Classified Conditional Use Permit Application No. 3625, staff has									
concluded that the project will not have a significant effect on the environment.									
No impacts were identified related to agricultural and forestry resources, biological resources, cultural resources, energy,									
greenhouse gas emissions, mineral resources, population and housing, recreation, or tribal cultural resources.									
Potential impacts related to air quality, hazards and hazardous materials, land use and planning, noise, public services,									
utilities and service systems and wildfire have been determined to be less than significant.									
Potential impact related to aesthetics, geology and soils, hydrology and water quality, and transportation have been									
determined to be less than significant with the identified mitigation measure.									
The Initial Study and MND is available for review at 2220 Tulare Street, Suite A, Street Level, located on the southeast									
corner of Tulare and "M" Street, Fresno, California.									
FINIDING									
FINDING:									
The proposed project will not have a significant impact on the environment.									
Newspaper and Date of Publication:			Re			view Date Deadline:			
Fresno Business Journal – January 11, 2019					Planning Commission - February 14, 2019			2019	
Date: Type or Print Signature:					Submitted by (Signature):				
January 8, 2019 Marianne Mollring, Senior Planner						Ejaz Ahmad			

State 15083, 15085

County Clerk File No.:____

LOCAL AGENCY MITIGATED NEGATIVE DECLARATION