

County of Fresno

DEPARTMENT OF PUBLIC WORKS AND PLANNING STEVEN E. WHITE, DIRECTOR

DATE: September 11, 2020

TO: Development Services and Capital Projects, Attn: William M. Kettler, Division

Manager

Development Services and Capital Projects, Attn: Chris Motta, Principal Planner Development Services and Capital Projects, Current Planning, Attn: David Randall,

Senior Planner

Development Services and Capital Projects, Policy Planning, ALCC,

Attn: Mohammad Khorsand, Senior Planner

Development Services and Capital Projects, Zoning & Permit Review, Attn: Daniel

Gutierrez/James Anders

Development Services and Capital Projects, Building & Safety/Plan Check,

Attn: Dan Mather

Development Services and Capital Projects, Building & Safety/Plan Check, CASp,

Attn: Dan Mather

Development Engineering, Attn: Laurie Kennedy, Grading/Mapping

Road Maintenance and Operations, Attn: Martin Querin/ Wendy Nakagawa/Nadia

Lopez

Design Division, Transportation Planning, Attn: Mohammad Alimi/Dale Siemer/Brian

Spaunhurst/Gloria Hensley

Water and Natural Resources Division, Attn: Glenn Allen, Division Manager; Roy

Jimenez

Department of Public Health, Environmental Health Division, Attn: Deep Sidhu/

Steven Rhodes

Agricultural Commissioner, Attn: Melissa Cregan

Sheriff's Office, Attn: Captain Mark Padilla, Captain Ryan Hushaw, Lt. Brent Stalker,

Lt. Ronald Hayes, Lt. Robert Salazar, Lt. Kathy Curtice

County Counsel, Attn: Alison Samarin, Deputy County Counsel

FROM: Jeremy Shaw, Planner

Development Services and Capital Projects Division

SUBJECT: Initial Study Application No. 7811, Variance Application No. 4084

APPLICANT: C&A Farms, LLC

DUE DATE: September 21, 2020

The Department of Public Works and Planning, Development Services and Capital Projects Division has prepared an Initial Study for the subject application proposing to allow the creation of a 1.18-acre parcel from an existing 40.00-acre parcel in the AE-20 (Exclusive Agricultural, 20-acre minimum parcel size) Zone District.

The subject parcel is located on the west side of South Rolinda Avenue approximately one quartermile south of its intersection with West Jensen Avenue, approximately four and one-half miles east of the nearest city limits of the City of Kerman, and approximately five and three quarter-miles west of the nearest city limits of the City of Fresno (SUP. DIST. 1) (025-041-37S) (2253 South Rolinda Avenue).

Based upon the initial study prepared for Variance Application No. 4084, staff has determined that the project will not have a significant effect on the environment. A copy of the Initial Study has been included in this routing package.

We must have your comments by **September 21, 2020.** Any comments received after this date may not be used.

Please note that this is an abbreviated comment period. If you do not have comments, please provide a "NO COMMENT" response to our office by the above deadline (e-mail is also acceptable; see email address below).

Please address any correspondence or questions related to environmental and/or policy/design issues to me, Jeremy Shaw Planner, Development Services and Capital Projects Division, Fresno County Department of Public Works and Planning, 2220 Tulare Street, Sixth Floor, Fresno, CA 93721, or call (559) 600-4207 or email jshaw@fresnocountyca.gov.

JS
G:\4360Devs&PIn\PROJSEC\PROJDOCS\VA\4000-4099\4084\ROUTING\IS Routing\VA 4084 IS Routing Ltr.doc

Activity Code (Internal Review): 2377

Enclosures



E2020100000 282 County of Fresno

DEPARTMENT OF PUBLIC WORKS AND PLANNING STEVEN E. WHITE, DIRECTOR

NOTICE OF INTENT TO ADOPT A NEGATIVE DECLARATION

AUG 07 2020 TIME 10:40 AM

By FRESHO COUNTY CLERK

EO County Clark's Stam DEPUTY

Notice is hereby given that the County of Fresno has prepared Initial Study Application (IS) No. 7811 pursuant to the requirements of the California Environmental Quality Act for the following proposed project:

INITIAL STUDY APPLICATION NO. 7811 and VARIANCE APPLICATION NO. 4084 filed by C&A FARMS, LLC, proposing to allow the creation of a 1.18-acre parcel from an existing 40.00-acre parcel n the AE-20 (Exclusive Agricultural, 20-acre minimum parcel size) Zone District. The project site is located on the west side of South Rolinda Avenue, approximately one quarter mile south of its intersection with West Jensen Avenue, approximately five- and three-quarter miles west of the nearest city limits of the City of Fresno (SUP. DIST. 4) (APN 025-041-37S). Adopt the Negative Declaration prepared for Initial Study Application No. 7811 and take action on VA No. 4084 with Findings and Conditions.

(hereafter, the "Proposed Project")

The County of Fresno has determined that it is appropriate to adopt a Negative Declaration for the Proposed Project. The purpose of this Notice is to (1) provide notice of the availability of IS Application No. 7811 and the draft Negative Declaration, and request written comments thereon; and (2) provide notice of the public hearing regarding the Proposed Project.

Public Comment Period

The County of Fresno will receive written comments on the Proposed Project and Negative Declaration from August 12, 2020 through September 11, 2020.

Email written comments to jshaw@fresnocountyca.gov, or mail comments to:

Fresno County Department of Public Works and Planning Development Services and Capital Projects Division Attn: Jeremy Shaw 2220 Tulare Street, Suite A

Fresno, CA 93721

IS Application No. 7811 and the draft Negative Declaration may be viewed at the above address Monday through Thursday, 9:00 a.m. to 5:00 p.m., and Friday, 8:30 a.m. to 12:30 p.m. (except holidays), or at www.co.fresno.ca.us/initialstudies.. An electronic copy of the draft Negative Declaration for the Proposed Project may be obtained from Jeremy Shaw at the addresses above.

* SPECIAL NOTICE REGARDING PUBLIC PARTICIPATION DUE TO COVID-19 *

File original and one copy	with:	S	pace Below For Co	unty Clerk	Only.		
Fresno County C 2221 Kern Street Fresno, Californi							
		CI	LK-2046.00 E04-73 R	00-00			
Agency File No:			AL AGENCY		County Clerk File No:		
IS 7811	10 7011		OPOSED E DECLARATION		E-		
Responsible Agency (Nam	e):		et and P.O. Box):		City: Zip Co		Zip Code:
Fresno County	·		,		Fresno		93721
Agency Contact Person (Name and Title):				Area Code: Telephone Number:		Ex	tension:
Jeremy Shaw, Planner			559	60	0-4207	N/	/A
Project Applicant/Sponsor (Name):			Project Title:				
C & A Farms, LLC	•		Variance Application No. 4084				
Project Description:							
It has been determine Resources, Energy, C Water Quality, Minera Transportation, Triba Potential impacts relabeen determined to b significant.	ed that there Geology and al Resources I Cultural Re	Soils, Greenhouses, Mineral Resources ources, Utilities and Itural and Forestry	cts to Aesthetic e Gas Emission es, Noise, Popu nd Service Sys	s, Haza llation ar tems, an eology a	rality, Biological Resords and Hazardous Mand Housing, Public Sed Wildfire. Ind Soils, and Land Usecessary to reduce a	laterials, ervices, R se and Pl	Hydrology and lecreation, lanning have
FINDING:							
The proposed project	will not have	e a significant impa	act on the envir	onment.			
Newspaper and Date of Publication:				Review Date Deadline:			
Fresno Business Journal – August 12, 2020				Planning Commission – October 8, 2020			
Date:	Type or Print Si	gnature:		Subi	mitted by (Signature):		
	David Randa	all, Senior Planner		Jer	emy Shaw, Planner		

State 15083, 15085

County Clerk File No.:_____

LOCAL AGENCY NEGATIVE DECLARATION

Due to the current Shelter-in-Place Order covering the State of California and Social Distance Guidelines issued by Federal, State, and Local Authorities, the County is implementing the following changes for attendance and public comment at all Planning Commission meetings until notified otherwise. The Board chambers will be open to the public. Any member of the Planning Commission may participate from a remote location by teleconference pursuant to Governor Gavin Newsom's executive Order N-25-20. Instructions about how to participate in the meeting will be posted to: https://www.co.fresno.ca.us/planningcommission 72 hours prior to the meeting date.

- The meeting will be broadcast. You are strongly encouraged to listen to the Planning Commission meeting at: http://www.co.fresno.ca.us/PlanningCommission.
- If you attend the Planning Commission meeting in person, you will be required to
 maintain appropriate social distancing, i.e., maintain a 6-foot distance between yourself
 and other individuals. Due to Shelter-in-Place requirements, the number of people in
 the Board chambers will be limited. Members of the public who wish to make public
 comments will be allowed in on a rotating basis.
- If you choose not to attend the Planning Commission meeting but desire to make general public comment on a specific item on the agenda, you may do so as follows:

Written Comments

- Members of the public are encouraged to submit written comments to: <u>Planningcommissioncomments@fresnocountyca.gov</u>. Comments should be submitted as soon as possible, but not later than 8:30am (15 minutes before the start of the meeting). You will need to provide the following information:
 - Planning Commission Date
 - Item Number
 - Comments
- Please submit a separate email for each item you are commenting on.
- Please be aware that public comments received that do not specify a particular agenda item will be made part of the record of proceedings as a general public comment.
- If a written comment is received after the start of the meeting, it will be made part of the record of proceedings, provided that such comments are received prior to the end of the Planning Commission meeting.
- Written comments will be provided to the Planning Commission. Comments received during the meeting may not be distributed to the Planning Commission until after the meeting has concluded.
 - If the agenda item involves a quasi-judicial matter or other matter that includes members of the public as parties to a hearing, those parties should make arrangements with the Planning Commission Clerk to provide any written materials or presentation in advance of the meeting date so that the materials may be presented to the Planning Commission for consideration. Arrangements

E2020100000282

should be made by contacting the Planning Commission Clerk at (559) 600-4230.

PROGRAM ACCESSIBILITY AND ACCOMMODATIONS: The Americans with Disabilities Act (ADA) Title II covers the programs, services, activities and facilities owned or operated by state and local governments like the County of Fresno ("County"). Further, the County promotes equality of opportunity and full participation by all persons, including persons with disabilities. Towards this end, the County works to ensure that it provides meaningful access to people with disabilities to every program, service, benefit, and activity, when viewed in its entirety. Similarly, the County also works to ensure that its operated or owned facilities that are open to the public provide meaningful access to people with disabilities.

To help ensure this meaningful access, the County will reasonably modify policies/ procedures and provide auxiliary aids/services to persons with disabilities. If, as an attendee or participant at the meeting, you need additional accommodations such as an American Sign Language (ASL) interpreter, an assistive listening device, large print material, electronic materials, Braille materials, or taped materials, please contact the Current Planning staff as soon as possible during office hours at (559) 600-4497 or at knovak@fresnocountyca.gov. Reasonable requests made at least 48 hours in advance of the meeting will help to ensure accessibility to this meeting. Later requests will be accommodated to the extent reasonably feasible.

Public Hearing

The Planning Commission will hold a public hearing to consider approving the Proposed Project and the Negative Declaration on October 8, 2020, at 8:45 a.m., or as soon thereafter as possible, in Room 301, Hall of Records, 2281 Tulare Street, Fresno, California 93721. Interested persons are invited to appear at the hearing and comment on the Proposed Project and draft Negative Declaration.

For questions please call Jeremy Shaw (559) 600-4207.

Published: August 12, 2020



County of Fresno

DEPARTMENT OF PUBLIC WORKS AND PLANNING STEVEN E. WHITE, DIRECTOR

INITIAL STUDY ENVIRONMENTAL CHECKLIST FORM

1. Project title:

Initial Study Application No. 7811 and Variance Application No. 4084

2. Lead agency name and address:

The County of Fresno Department of Public Works and Planning Development Services and Capital Project Division 2220 Tulare Street, 6th Floor Fresno, CA 93721

3. Contact person and phone number:

Jeremy Shaw 559-600-4207

4. Project location:

The project site is located on the west side of South Rolinda Avenue, approximately one quarter-mile south of its intersection with West Jensen Avenue, and approximately four and one half-miles east of the nearest city limits of the City of Fresno

5. Project sponsor's name and address:

C&A Farms, LLC 1306 W. Herndon Avenue Fresno, CA 93711

6. General Plan designation:

Agriculture

7. Zoning:

AE-20 (Exclusive Agricultural, 20-acre minimum parcel size)

8. Description of project: (Describe the whole action involved, including, but not limited to, later phases of the project, and any secondary, support, or off-site features necessary for its implementation. Attach additional sheets if necessary.)

Allow the creation of a 1.18 parcel from an existing 40-acre parcel in the AE-20 (Exclusive Agricultural, 20-acre minimum parcel size) Zone District.

9. Surrounding land uses and setting: Briefly describe the project's surroundings:

The project site is in an area of agricultural land uses with sparse residential development.

10. Other public agencies whose approval is required (e.g., permits, financing approval, or participation agreement.)

Fresno County Board of Supervisors (Williamson Act Cancellation)

11. Have California Native American tribes traditionally and culturally affiliated with the project area requested consultation pursuant to Public Resources Code Section 21080.3.1? If so, is there a plan for consultation that includes, for example, the determination of significance of impacts to tribal cultural resources, procedures regarding confidentiality, etc.?

Four (4) local tribal governments who have previously requested to be notified of such projects under the provisions of AB52 were notified by certified mail of this project proposal. None of the tribal governments responded to the notification or requested consultation on this project. As there is no development proposed with

this application, it was determined Resources.	that there would be	not impacts to Cultura	al, Historical or Tribal Cultural

ENVIRONMENTAL FACTORS POTENTIALLY AFFECTED:

Date:	Date:
Jeremy Shaw, Planner	David Randall, Senior Planner
PERFORMED BY:	REVIEWED BY:
be required that have not been addressed within the	e scope of a previous Environmental Impact Report.
	w effects could occur, or new Mitigation Measures would
I find the proposed project MAY have a significant e IMPACT REPORT is required	effect on the environment, and an ENVIRONMENTAL
	a significant effect on the environment, there will not be on Measures described on the attached sheet have been ECLARATION WILL BE PREPARED.
DECLARATION WILL BE PREPARED.	
I find that the proposed project COULD NOT have a	a significant effect on the environment. A NEGATIVE
On the basis of this initial evaluation:	
DETERMINATION OF REQUIRED ENVIRONMENTAL	DOCUMENT:
Mandatory Findings of Significance	
Utilities/Service Systems	Wildfire
Transportation	Tribal Cultural Resources
Public Services	Recreation
Noise	Population/Housing
Land Use/Planning	Mineral Resources
Hazards & Hazardous Materials	Hydrology/Water Quality
Geology/Soils	Greenhouse Gas Emissions
Cultural Resources	Energy
Air Quality	Biological Resources
Aesthetics	Agriculture and Forestry Resources
The environmental factors checked below would be pote a "Potentially Significant Impact" as indicated by the checked	ntially affected by this project, involving at least one impact that is cklist on the following pages.

INITIAL STUDY ENVIRONMENTAL CHECKLIST FORM

(Initial Study Application No. 7811 and Variance Application No. 4084)

The following checklist is used to determine if the proposed project could potentially have a significant effect on the environment. Explanations and information regarding each question follow the checklist.

- 1 = No Impact
- 2 = Less Than Significant Impact
- 3 = Less Than Significant Impact with Mitigation Incorporated
- 4 = Potentially Significant Impact

I. AESTHETICS

Except as provided in Public Resources Code Section 21099, would the project:

- 1 a) Have a substantial adverse effect on a scenic vista?
- b) Substantially damage scenic resources, including, but not limited to, trees, rock outcroppings, and historic buildings within a state scenic highway?
- _1 c) In non-urbanized areas, substantially degrade the existing visual character or quality of public views of the site and its surroundings? (Public views are those that are experienced from a publicly accessible vantage point.) If the project is in an urbanized area, would the project conflict with applicable zoning and other regulations governing scenic quality?
- _1_ d) Create a new source of substantial light or glare that would adversely affect day or nighttime views in the area?

II. AGRICULTURAL AND FORESTRY RESOURCES

In determining whether impacts to agricultural resources are significant environmental effects, lead agencies may refer to the California Agricultural Land Evaluation and Site Assessment Model (1997) prepared by the California Dept. of Conservation as an optional model to use in assessing impacts on agriculture and farmland. In determining whether impacts to forest resources, including timberland, are significant environmental effects, lead agencies may refer to information compiled by the California Department of Forestry and Fire Protection regarding the state's inventory of forest land, including the Forest and Range Assessment Project and the Forest Legacy Assessment project; and forest carbon measurement methodology in Forest Protocols adopted by the California Air Resources Board. Would the project:

- a) Convert Prime Farmland, Unique Farmland, or Farmland of Statewide Importance, as shown on the maps prepared pursuant to the Farmland Mapping and Monitoring Program of the California Resources Agency, to non-agricultural use?
- b) Conflict with existing zoning for agricultural use, or a Williamson Act Contract?
- _1 c) Conflict with existing zoning for forest land, timberland or timberland zoned Timberland Production?
- ____ d) Result in the loss of forest land or conversion of forest land to non-forest use?
- e) Involve other changes in the existing environment which, due to their location or nature, could result in conversion of Farmland to non-agricultural use or conversion of forest land to non-forest use?

III. AIR QUALITY

Where available, the significance criteria established by the applicable air quality management district or air pollution control district may be relied upon to make the following determinations. Would the project:

- a) Conflict with or obstruct implementation of the applicable Air Quality Plan?
- _1_ b) Result in a cumulatively considerable net increase of any criteria pollutant for which the project region is nonattainment under an applicable federal or state ambient air quality standard?
- ____ c) Expose sensitive receptors to substantial pollutant concentrations?
- d) Result in other emissions (such as those leading to odors) adversely affecting a substantial number of people?

IV. BIOLOGICAL RESOURCES

Would the project:

- a) Have a substantial adverse effect, either directly or through habitat modifications, on any species identified as a candidate, sensitive, or special-status species in local or regional plans, policies, or regulations, or by the California Department of Fish and Wildlife or U.S. Fish and Wildlife Service?
- b) Have a substantial adverse effect on any riparian habitat or other sensitive natural community identified in local or regional plans, policies, regulations, or by the California Department of Fish and Wildlife or U.S. Fish and Wildlife Service?
- _1_ c) Have a substantial adverse effect on state or federally-protected wetlands (including, but not limited to, marsh, vernal pool, coastal, etc.) through direct removal, filling, hydrological interruption, or other means?
- _1_ d) Interfere substantially with the movement of any native resident or migratory fish or wildlife species or with established native resident or migratory wildlife corridors, or impede the use of native wildlife nursery sites?
- e) Conflict with any local policies or ordinances protecting biological resources, such as a tree preservation policy or ordinance?
- _1 f) Conflict with the provisions of an adopted Habitat Conservation Plan, Natural Community Conservation Plan, or other approved local, regional, or state Habitat Conservation Plan?

V. CULTURAL RESOURCES

Would the project:

- a) Cause a substantial adverse change in the significance of a historical resource pursuant to Section 15064.5?
- b) Cause a substantial adverse change in the significance of an archaeological resource pursuant to Section 15064.5?
- _____ c) Disturb any human remains, including those interred outside of formal cemeteries?

VI. ENERGY

Would the project:

- a) Result in potentially significant environmental impact due to wasteful, inefficient, or unnecessary consumption of energy resources during project construction or operation?
- b) Conflict with or obstruct a state or local plan for renewable energy or energy efficiency?

VII. **GEOLOGY AND SOILS** HYDROLOGY AND WATER QUALITY Would the project: Would the project: a) Directly or indirectly cause potential substantial adverse a) Violate any water quality standards or waste discharge effects, including the risk of loss, injury, or death involving: requirements or otherwise substantially degrade surface or groundwater quality? Rupture of a known earthquake fault, as delineated on 1 the most recent Alquist-Priolo Earthquake Fault Zoning Substantially decrease groundwater supplies or interfere Map issued by the State Geologist for the area or based substantially with groundwater recharge such that the project on other substantial evidence of a known fault? may impede sustainable groundwater management of the basin? Strong seismic ground shaking? Substantially alter the existing drainage pattern of the site or iii) Seismic-related ground failure, including liquefaction? area, including through the alteration of the course of a iv) Landslides? stream or river or through the addition of impervious surfaces, in a manner which would result in substantial b) Result in substantial soil erosion or loss of topsoil? erosion or siltation on or off site? Be located on a geologic unit or soil that is unstable, or that 1_ Result in substantial erosion or siltation on or off site; would become unstable as a result of the project, and potentially result in on- or off-site landslide, lateral spreading, ii) Substantially increase the rate or amount of surface subsidence, liquefaction, or collapse? runoff in a manner which would result in flooding on or off site: d) Be located on expansive soil as defined in Table 18-1-B of the Uniform Building Code (1994), creating substantial direct iii) Create or contribute runoff water which would exceed or indirect risks to life or property? the capacity of existing or planned storm water drainage systems or provide substantial additional sources of e) Have soils incapable of adequately supporting the use of polluted runoff; or septic tanks or alternative waste water disposal systems where sewers are not available for the disposal of waste iv) Impede or redirect flood flows? water? In flood hazard, tsunami, or seiche zones, risk release of Directly or indirectly destroy a unique paleontological _1_ pollutants due to project inundation? resource or site or unique geologic feature? Conflict with or obstruct implementation of a water quality control plan or sustainable groundwater management plan? **GREENHOUSE GAS EMISSIONS** VIII. LAND USE AND PLANNING XI. Would the project: a) Generate greenhouse gas emissions, either directly or Would the project: indirectly, that may have a significant impact on the a) Physically divide an established community? environment? b) Cause a significant environmental impact due to a conflict 2 Conflict with an applicable plan, policy or regulation adopted with any land use plan, policy, or regulation adopted for the for the purpose of reducing the emissions of greenhouse purpose of avoiding or mitigating an environmental effect? gases? XII. MINERAL RESOURCES HAZARDS AND HAZARDOUS MATERIALS Would the project: Would the project: a) Result in the loss of availability of a known mineral resource a) Create a significant hazard to the public or the environment that would be of value to the region and the residents of the through the routine transport, use, or disposal of hazardous materials? Result in the loss of availability of a locally-important mineral <u>1</u> b) b) Create a significant hazard to the public or the environment resource recovery site delineated on a local General Plan, through reasonably foreseeable upset and accident Specific Plan or other land use plan? conditions involving the release of hazardous materials into the environment? XIII. NOISE c) Emit hazardous emissions or handle hazardous or acutely Would the project result in: hazardous materials, substances, or waste within onea) Generation of a substantial temporary or permanent quarter mile of an existing or proposed school? increase in ambient noise levels in the vicinity of the project d) Be located on a site which is included on a list of hazardous in excess of standards established in the local general plan materials sites compiled pursuant to Government Code or noise ordinance, or applicable standards of other Section 65962.5 and, as a result, create a significant hazard agencies? to the public or the environment? 1 b) Generation of excessive ground-borne vibration or grounde) For a project located within an airport land use plan or, borne noise levels? where such a plan has not been adopted, within two miles of c) For a project located within the vicinity of a private airstrip or a public airport or public use airport, result in a safety hazard an airport land use plan or, where such a plan has not been or excessive noise for people residing or working in the adopted, within two miles of a public airport or public use project area? airport, exposing people residing or working in the project Impair implementation of or physically interfere with an area to excessive noise levels? adopted emergency response plan or emergency evacuation

plan?

fires?

Expose people or structures, either directly or indirectly, to a

significant risk of loss, injury or death involving wildland

POPULATION AND HOUSING

a) Induce substantial unplanned population growth in an area,

either directly (for example, by proposing new homes and

Would the project:

5024.1, the lead agency shall consider the significance of roads or other infrastructure)? the resource to a California Native American tribe.) b) Displace substantial numbers of existing people or housing. necessitating the construction of replacement housing elsewhere? XIX. UTILITIES AND SERVICE SYSTEMS Would the project: **PUBLIC SERVICES** 1 a) Require or result in the relocation or construction of new or Would the project: expanded water, wastewater treatment or storm water drainage, electric power, natural gas, or telecommunications 1 a) Result in substantial adverse physical impacts associated facilities, the construction or relocation of which could cause with the provision of new or physically-altered governmental significant environmental effects? facilities, or the need for new or physically-altered governmental facilities, the construction of which could b) Have sufficient water supplies available to serve the project cause significant environmental impacts, in order to maintain and reasonably foreseeable future development during acceptable service ratios, response times or other normal, dry and multiple dry years? performance objectives for any of the public services: Result in a determination by the wastewater treatment Fire protection? provider which serves or may serve the project that it has adequate capacity to serve the project's projected demand ii) Police protection? in addition to the provider's existing commitments? iii) Schools? d) Generate solid waste in excess of State or local standards, iv) Parks? 1 or in excess of the capacity of local infrastructure, or otherwise impair the attainment of solid waste reduction v) Other public facilities? goals? e) Comply with federal, state, and local management and XVI. RECREATION reduction statutes and regulations related to solid waste? Would the project: 1 a) Increase the use of existing neighborhood and regional XX. **WILDFIRE** parks or other recreational facilities such that substantial If located in or near state responsibility areas or lands classified as physical deterioration of the facility would occur or be very high fire hazard severity zones, would the project: accelerated? a) Substantially impair an adopted emergency response plan or b) Include recreational facilities or require the construction or emergency evacuation plan? expansion of recreational facilities, which might have an adverse physical effect on the environment? Due to slope, prevailing winds, and other factors, exacerbate wildfire risks, and thereby expose project occupants to pollutant concentrations from a wildfire or the uncontrolled XVII. TRANSPORTATION spread of a wildfire? Require the installation or maintenance of associated Would the project: infrastructure (such as roads, fuel breaks, emergency water a) Conflict with a program, plan, ordinance or policy addressing sources, power lines or other utilities) that may exacerbate the circulation system, including transit, roadway, bicycle fire risk or that may result in temporary or ongoing impacts to and pedestrian facilities? the environment? Would the project conflict or be inconsistent with CEQA 1_ Expose people or structures to significant risks, including Guidelines section 15064.3, subdivision (b)? downslope or downstream flooding or landslides, as a result of runoff, post-fire slope instability, or drainage changes? Substantially increase hazards due to a geometric design feature (e.g., sharp curves or dangerous intersections) or incompatible uses (e.g., farm equipment)? XXI. MANDATORY FINDINGS OF SIGNIFICANCE Result in inadequate emergency access? Would the project: 1 a) Have the potential to substantially degrade the quality of the XVIII. TRIBAL CULTURAL RESOURCES environment, substantially reduce the habitat of a fish or Would the project: wildlife species, cause a fish or wildlife population to drop below self-sustaining levels, threaten to eliminate a plant or 1 a) Would the project cause a substantial adverse change in the animal community, substantially reduce the number or significance of a tribal cultural resource, defined in Public restrict the range of a rare or endangered plant or animal or Resources Code Section 21074 as either a site, feature,

forth in subdivision (c) of Public Resource Code Section

eliminate important examples of the major periods of

considerable? ("Cumulatively considerable" means that the incremental effects of a project are considerable when

effects of other current projects, and the effects of probable

viewed in connection with the effects of past projects, the

Have environmental effects which will cause substantial

adverse effects on human beings, either directly or

2 b) Have impacts that are individually limited, but cumulatively

California history or prehistory?

future projects.)

indirectly?

businesses) or indirectly (for example, through extension of

place, cultural landscape that is geographically defined in

terms of the size and scope of the landscape, sacred place,

or object with cultural value to a California Native American

Listed or eligible for listing in the California Register of

Historical Resources, or in a local register of historical

resources as defined in Public Resources Code Section

ii) A resource determined by the lead agency, in its discretion

and supported by substantial evidence, to be significant

pursuant to criteria set forth in subdivision (c) of Public Resources Code Section 5024.1? In applying the criteria set

tribe, and that is:

5020.1(k), or

Documents Referenced:

This Initial Study is referenced by the documents listed below. These documents are available for public review at the County of Fresno, Department of Public Works and Planning, Development Services and Capital Projects Division, 2220 Tulare Street, Suite A, Fresno, California (corner of M & Tulare Streets).

Fresno County General Plan, Policy Document and Final EIR Fresno County General Plan Background Report Fresno County Zoning Ordinance Important Farmland 2016 Map, State Department of Conservation

JS:ksn

G:\4360Devs&PIn\PROJSEC\PROJDOCS\VA\4000-4099\4084\IS-CEQA\CEQA Pkg\VA 4084 IS cklist.docx



County of Fresno

DEPARTMENT OF PUBLIC WORKS AND PLANNING STEVEN E. WHITE, DIRECTOR

EVALUATION OF ENVIRONMENTAL IMPACTS

APPLICANT: C&A Farms, LLC

APPLICATION NOS.: Initial Study Application No. 7811 and Variance Application

No. 4084

DESCRIPTION: Allow the creation of a 1.18-acre parcel from an existing 40-

acre parcel in the AE-20 (Exclusive Agricultural, 20-acre

minimum parcel size) Zone District.

LOCATION: The subject parcel is located on the west side of South

Rolinda Avenue, approximately one quarter-mile south of its intersection with West Jensen Avenue, and approximately four and one half-miles east of the nearest city limits of the City of Fresno (SUP. DIST. 1) (025-041-37S) (2253 South

Rolinda Avenue).

I. AESTHETICS

Except as provided in Public Resources Code Section 21099, would the project:

- A. Have a substantial adverse effect on a scenic vista: or
- B. Substantially damage scenic resources, including, but not limited to, trees, rock outcroppings, and historic buildings within a state scenic highway; or
- C. In non-urbanized areas, substantially degrade the existing visual character or quality of public views of the site and its surroundings? (Public views are those that are experienced from publicly accessible vantage points.) If the project is in an urbanized area, would the project conflict with applicable zoning and other regulations governing scenic quality; or
- D. Create a new source of substantial light or glare which would adversely affect day or nighttime views in the area?

FINDING: NO IMPACT:

This application proposes to allow the creation of a 1.18-acre parcel to encompass an existing single-family residence and several accessory buildings. As no development or

additional outdoor lighting is proposed with this application, there will be no impacts to the existing visual character or quality of public views of the site and its surroundings. The remainder of the 40-acre parcel is dedicated to agricultural production (orchards). Additionally, no scenic vistas or other scenic resources were identified, and the property is not located within a state scenic highway.

II. AGRICULTURAL AND FORESTRY RESOURCES

In determining whether impacts to agricultural resources are significant environmental effects, lead agencies may refer to the California Agricultural Land Evaluation and Site Assessment Model (1997) prepared by the California Department of Conservation as an optional model to use in assessing impacts on agriculture and farmland. In determining whether impacts to forest resources, including timberland, are significant environmental effects, lead agencies may refer to information compiled by the California Department of Forestry and Fire Protection regarding the state's inventory of forest land, including the Forest and Range Assessment Project and the Forest Legacy Assessment project; and forest carbon measurement methodology in Forest Protocols adopted by the California Air Resources Board. Would the project:

- A. Convert Prime Farmland, Unique Farmland, or Farmland of Statewide Importance, as shown on the maps prepared pursuant to the Farmland Mapping and Monitoring Program of the California Resources Agency, to non-agricultural use; or
- B. Conflict with existing zoning for agricultural use, or a Williamson Act Contract?

FINDING: LESS THAN SIGNIFICANT IMPACT:

The subject parcel is currently restricted under Williamson Act contract. According to the 2016 Fresno County Important Farmland Map, Rural Land Mapping Edition, the subject property predominately contains Prime Farmland with a small portion of the property being classified as Farmland of Statewide Importance. The Policy Planning Unit of the Fresno County Department of Public Works and Planning determined that the proposed parcel creation is inconsistent with the provisions of the Williamson Act Contract, and the proposed 1.18-acre parcel does not meet the qualifications to remain in the Williamson Act Program and must removed from the Contract through a partial cancellation of the contract. The Applicant will be required to file a petition for Partial Cancellation of Williamson Act Contract No. 3342 before any action will be taken on the Variance request to create the 1.18-acre parcel.

- C. Conflict with existing zoning for forest land, timberland or timberland zoned Timberland Production; or
- D. Result in the loss of forest land or conversion of forest land to non-forest use?

FINDING: NO IMPACT:

The subject parcel is not located in an area zoned for forest land or timberland zoned for Timberland Production, thus will not result in the loss of timberland or forest land.

E. Involve other changes in the existing environment, which, due to their location or nature, could result in conversion of farmland to non-agricultural use or conversion of forestland to non-forest use?

FINDING: LESS THAN SIGNIFICANT IMPACT:

The project, if approved, will result in the conversion of 1.18 acres of land which contain a single-family residence currently associated with the existing agricultural operation to residential use that would not necessarily remain connected to the agricultural operation. However, the proposed 1.18-acre parcel currently contains a single-family dwelling. The loss of 1.18 acres from the existing 40-acre parcel would be a less than significant impact to farmland.

III. AIR QUALITY

Where available, the significance criteria established by the applicable air quality management district or air pollution control district may be relied upon to make the following determinations. Would the project:

- A. Conflict with or obstruct implementation of the applicable Air Quality Plan; or
- B. Result in a cumulatively considerable net increase of any criteria pollutant for which the project region is non-attainment under an applicable federal or state ambient air quality standard; or
- C. Expose sensitive receptors to substantial pollutant concentrations; or
- D. Result in other emissions (such as those leading to odors) adversely affecting a substantial number of people?

FINDING: NO IMPACT:

No development is proposed, and no development will be authorized with this application. If the Variance application is approved, a mapping application will be required to create the proposed 1.18-acre parcel. No development is proposed; therefore, the approval of this application is will not result in any conflict with, obstruction of, or implementation of an applicable air quality plan; nor result in the generation of any additional criterial pollutants or emissions which may be associated with the existing farming operation.

IV. BIOLOGICAL RESOURCES

Would the project:

A. Have a substantial adverse effect, either directly or through habitat modifications, on any species identified as a candidate, sensitive, or special-status species in local or regional plans, policies, or regulations, or by the California Department of Fish and Wildlife or U.S. Fish and Wildlife Service: or

- B. Have a substantial adverse effect on any riparian habitat or other sensitive natural community identified in local or regional plans, policies, regulations, or by the California Department of Fish and Wildlife or U.S. Fish and Wildlife Service; or
- C. Have a substantial adverse effect on state or federally protected wetlands (including, but not limited to, marsh, vernal pool, coastal, etc.) through direct removal, filling, hydrological interruption, or other means; or
- D. Interfere substantially with the movement of any native resident or migratory fish or wildlife species or with established native resident or migratory wildlife corridors, or impede the use of native wildlife nursery sites; or
- E. Conflict with any local policies or ordinances protecting biological resources, such as a tree preservation policy or ordinance; or
- F. Conflict with the provisions of an adopted Habitat Conservation Plan, Natural Community Conservation Plan, or other approved local, regional, or state Habitat Conservation Plan?

FINDING: NO IMPACT:

The proposed parcel creation does not propose any development and will not conflict with any adopted Habitat Conservation Plan, Natural Community Conservation or other approved local, regional or state Habitat Conservation Plan.

V. CULTURAL RESOURCES

Would the project:

- A. Cause a substantial adverse change in the significance of a historical resource pursuant to Section 15064.5; or
- B. Cause a substantial adverse change in the significance of an archaeological resource pursuant to Section 15064.5; or
- C. Disturb any human remains, including those interred outside of formal cemeteries?

FINDING: NO IMPACT:

Aside from the ongoing agricultural operations on the subject parcel, no development or ground disturbance is proposed with this application. If approved, a subsequent mapping procedure will be required to create the proposed 1.18-acre "homesite" parcel which may be independent of the existing farming operation. No historical or archaeological resources were identified, and as no ground disturbance will occur, no previously unknown subsurface archaeological, historical or cultural resources will be impacted as a result of the approval of this application. Under the provisions of AB52, the Tribes who had previously requested notification were notified of this application.

None of the Tribes responded to the notification or requested consultation on this project.

VI. ENERGY

Would the project:

- A. Result in potentially significant environmental impact due to wasteful, inefficient, or unnecessary consumption of energy resources during project construction or operation; or
- B. Conflict with or obstruct a state or local plan for renewable energy or energy efficiency?

FINDING: NO IMPACT:

The approval of this application will authorize a mapping procedure to create a 1.18-acre parcel containing a single-family residence. The remaining acreage (approximately 39.06-acres) currently dedicated to almond production will remain engaged in the agricultural operation. No increase in the baseline consumption of energy associated with the agricultural operation or residential use is anticipated to result from the proposed parcel creation.

VII. GEOLOGY AND SOILS

Would the project:

- A. Directly or indirectly cause potential substantial adverse effects, including the risk of loss, injury, or death involving:
 - Rupture of a known earthquake fault, as delineated on the most recent Alquist-Priolo Earthquake Fault Zoning Map issued by the State Geologist for the area or based on other substantial evidence of a known fault; or
 - 2. Strong seismic ground shaking; or
 - 3. Seismic-related ground failure, including liquefaction; or
 - 4. Landslides; or
- B. Result in substantial soil erosion or loss of topsoil; or
- C. Be located on a geologic unit or soil that is unstable, or that would become unstable as a result of the project, and potentially result in on- or off-site landslide, lateral spreading, subsidence, liquefaction, or collapse; or
- D. Be located on expansive soil as defined in Table 18-1-B of the Uniform Building Code (1994), creating substantial direct or indirect risks to life or property?

FINDING: NO IMPACT:

The subject property is not located in an area subject to lateral spreading, subsidence, or liquefaction, as described in Chapters five (5-28) Seven (7-5) and Nine (9-9) or Figure 9-6 of the Fresno County General Plan Background Report (FCGPBR), nor is it located in an area of expansive soils as identified by Figure 7-1 of the FCGPBR. The project will not result adverse impacts associated with the rupture of a known fault, strong seismic ground shaking, ground failure or liquefaction, as there is no construction or ground disturbance proposed with this application.

E. Have soils incapable of adequately supporting the use of septic tanks or alternative wastewater disposal systems where sewers are not available for the disposal of wastewater?

FINDING: LESS THAN SIGNIFICANT IMPACT:

If this application is approved, the resultant 1.18-acre parcel would contain two existing septic systems. Due to the size of the proposed parcel, two septic systems would be in excess of the limit imposed by the Fresno County Local Area Management Program (LAMP). Accordingly, the property was required to undergo a Nitrogen Loading Analysis calculation to determine if the soils on the property were capable of supporting the two existing septic systems. The nitrogen loading analysis was approved by the Fresno County Department of Public Works and Planning on June 1, 2020.

F. Directly or indirectly destroy a unique paleontological resource or site or unique geologic feature?

FINDING: NO IMPACT:

No ground disturbance or other physical changes to the land are proposed with this application, and no paleontological or unique geologic resources were identified.

VIII. GREENHOUSE GAS EMISSIONS

Would the project:

- A. Generate greenhouse gas emissions, either directly or indirectly, that may have a significant impact on the environment; or
- B. Conflict with an applicable plan, policy or regulation adopted for the purpose of reducing the emissions of greenhouse gases?

FINDING: NO IMPACT:

No development is associated with this application that would generate greenhouse gases or conflict with an applicable greenhouse gas emissions reduction plan.

IX. HAZARDS AND HAZARDOUS MATERIALS

Would the project:

- A. Create a significant hazard to the public or the environment through the routine transport, use, or disposal of hazardous materials; or
- B. Create a significant hazard to the public or the environment through reasonably foreseeable upset and accident conditions involving the release of hazardous materials into the environment; or
- C. Emit hazardous emissions or handle hazardous or acutely hazardous materials, substances, or waste within one-quarter mile of an existing or proposed school; or
- D. Be located on a site which is included on a list of hazardous materials sites compiled pursuant to Government Code Section 65962.5 and, as a result, would it create a significant hazard to the public or the environment; or
- E. For a project located within an airport land use plan or, where such a plan has not been adopted, within two miles of a public airport or public use airport, result in a safety hazard or excessive noise for people residing or working in the project area; or
- F. Impair implementation of or physically interfere with an adopted emergency response plan or emergency evacuation plan; or
- G. Expose people or structures, either directly or indirectly, to a significant risk of loss, injury or death involving wildland fires?

FINDING: NO IMPACT:

The subject parcel is currently used for residential purposes and for the cultivation of almonds. No additional use of hazardous materials or generation of hazardous emissions is proposed with this application. The subject property is not located on a hazardous materials site, as identified by the US EPA NEPAssist mapping tool, nor within the boundaries of an airport land use plan or in an area of increased risk to persons or structures due to wildland fires.

X. HYDROLOGY AND WATER QUALITY

Would the project:

A. Violate any water quality standards or waste discharge requirements or otherwise substantially degrade surface or groundwater quality?

FINDING: NO IMPACT:

Although the subject parcel is currently engaged in agricultural production, the project entails a request to allow a minor land division and subsequent mapping procedure and

will not involve any waste discharge or any activity which may degrade surface or groundwater.

B. Substantially decrease groundwater supplies or interfere substantially with groundwater recharge such that the project may impede sustainable groundwater management of the basin?

FINDING: NO IMPACT:

The project does not entail any increase in the current water use. No concerns related to water supply were expressed by any reviewing agencies or County departments. The proposed 1.18-acre homesite parcel contains a single-family dwelling and several accessory buildings which will be served by a private domestic well on the property. The remaining 38.06 acres contain almond orchards which will be irrigated by an on-site agricultural well. The Water and Natural Resources Division of the Fresno County Department of Public Works and Planning determined in their review that there would not be a net increase in water use resulting from approval of this application, as the residential and agricultural infrastructure is existing.

- C. Substantially alter the existing drainage pattern of the site or area, including through the alteration of the course of a stream or river or through the addition of impervious surfaces, in a manner which would:
 - 1. Result in substantial erosion or siltation on or off site; or
 - 2. Substantially increase the rate or amount of surface runoff in a manner which would result in flooding on or off site; or
 - Create or contribute runoff water which would exceed the capacity of existing or planned storm water drainage systems or provide substantial additional sources of polluted runoff; or
 - 4. Impede or redirect flood flows?

FINDING: NO IMPACT:

The project site is not located within the erosion hazard area for western Fresno County identified by Figure 7-4 of the Fresno County General Plan Background Report (FCGPBR). Additionally, no grading or development is proposed with this project; therefore, it will not increase surface runoff or contribute polluted runoff.

D. In flood hazard, tsunami, or seiche zones, risk release of pollutants due to project inundation?

FINDING: NO IMPACT:

The subject property is not located in an area at risk from the 100-year flood inundation as identified by Figure 9-7 or flood inundation from dam failure as identified by Figure 9-

8 of the Fresno County General Plan Background Report (FCGPBR), or at risk from tsunami or seiche; according to FEMA, FIRM Panel 2100H the property is located in Zone X, which is an area of minimal flood hazard.

E. Conflict with or obstruct implementation of a water quality control plan or sustainable groundwater management plan?

FINDING: NO IMPACT:

No additional water use is anticipated with this application. If approved, a mapping procedure will be required to create a 1.18-acre residential homesite parcel which will be independent of the remaining 38.06-acre agricultural operation. No development or other ground disturbance is proposed which would result in erosion or siltation, or additional impervious surfaces that may increase surface runoff or alter the existing drainage plan.

XI. LAND USE AND PLANNING

Would the project:

A. Physically divide an established community?

FINDING: NO IMPACT:

No development is proposed with this application, and creation of the proposed 1.18-acre parcel will not physically divide an established community.

B. Cause a significant environmental impact due to a conflict with any land use plan, policy, or regulation adopted for the purpose of avoiding or mitigating an environmental effect?

FINDING: LESS THAN SIGNIFICANT IMPACT:

The proposed creation of the 1.18-acre homesite parcel is not consistent with Land Use Policies of the General Plan nor the property development standards of the Exclusive Agricultural Zone District, except that such a parcel creation may be allowed subject to discretionary review and approval through a Variance. This request to allow the creation of a substandard sized parcel does not meet the established criteria to allow any exemptions to the AE-20 Zone District standards or General Plan Policy; however, no significant environmental impacts are anticipated to result from the creation of the homesite parcel. Future division of the remaining portion of the subject property, or the addition of a second residence on the proposed homesite parcel, or the addition of a primary and secondary residence on the remaining 38.06-acre parcel could result in an increase in the residential density of the area; however, such a division would be subject to discretionary review and approval.

XII. MINERAL RESOURCES

Would the project:

- A. Result in the loss of availability of a known mineral resource that would be of value to the region and the residents of the state; or
- B. Result in the loss of availability of a locally important mineral resource recovery site delineated on a local General Plan, Specific Plan or other land use plan?

FINDING: NO IMPACT:

No development or ground disturbance is proposed with this application; therefore, no impacts to mineral resources will occur. The subject property is not located in an area of known mineral resources as identified by Figures 7-7, 7-8, 7-9, 7-10 or 7-11 of the Fresno County General Plan Background Report.

XIII. NOISE

Would the project result in:

- A. Generation of a substantial temporary or permanent increase in ambient noise levels in the vicinity of the project in excess of standards established in the local general plan or noise ordinance, or applicable standards of other agencies; or
- B. Generation of excessive ground-borne vibration or ground-borne noise levels; or
- C. For a project located within the vicinity of a private airstrip or an airport land use plan or, where such a plan has not been adopted, within two miles of a public airport or public use airport, would the project expose people residing or working in the project area to excessive noise levels?

FINDING: NO IMPACT:

No new noise impacts will occur as a result of this proposal, as no development is proposed. No increase in the baseline noise levels from the existing agricultural operation is anticipated.

XIV. POPULATION AND HOUSING

Would the project:

- A. Induce substantial unplanned population growth in an area, either directly (for example, by proposing new homes and businesses) or indirectly (for example, through extension of roads or other infrastructure); or
- B. Displace substantial numbers of existing people or housing, necessitating the construction of replacement housing elsewhere?

FINDING: NO IMPACT:

The approval of this application will not result in the construction of any new housing nor the displacement of any existing housing or people.

XV. PUBLIC SERVICES

Would the project:

- A. Result in substantial adverse physical impacts associated with the provision of new or physically-altered governmental facilities, or the need for new or physically-altered governmental facilities, the construction of which could cause significant environmental impacts, in order to maintain acceptable service ratios, response times or other performance objectives for any of the following public services:
 - 1. Fire protection; or
 - 2. Police protection; or
 - 3. Schools; or
 - 4. Parks; or
 - 5. Other public facilities?

FINDING: NO IMPACT:

The proposed parcel creation will not require the provision of any new or physically altered government facilities.

XVI. RECREATION

Would the project:

- A. Increase the use of existing neighborhood and regional parks or other recreational facilities such that substantial physical deterioration of the facility would occur or be accelerated; or
- B. Include recreational facilities or require the construction or expansion of recreational facilities, which might have an adverse physical effect on the environment?

FINDING: NO IMPACT:

The project will not result in an increase in use of existing neighborhood or regional parks or other recreational facilities.

XVII. TRANSPORTATION

Would the project:

- A. Conflict with a program, plan, ordinance or policy addressing the circulation system, including transit, roadway, bicycle and pedestrian facilities; or
- B. Be in conflict or be inconsistent with the California Environmental Quality Act (CEQA) Guidelines Section 15064.3, subdivision (b); or
- C. Substantially increase hazards due to a geometric design feature (e.g., sharp curves or dangerous intersections) or incompatible uses (e.g., farm equipment); or
- D. Result in inadequate emergency access?

FINDING: NO IMPACT:

No development or improvements to any existing transportation infrastructure is proposed with this application; therefore, no impacts to the circulation system, no increased hazards resulting from development, or changes in the adequacy of existing emergency access is anticipated.

XVIII. TRIBAL CULTURAL RESOURCES

Would the project:

- A. Cause a substantial adverse change in the significance of a tribal cultural resource, defined in Public Resources Code Section 21074 as either a site, feature, place, cultural landscape that is geographically defined in terms of the size and scope of the landscape, sacred place, or object with cultural value to a California Native American tribe, and that is:
 - 1. Listed or eligible for listing in the California Register of Historical Resources, or in a local register of historical resources as defined in Public Resources Code Section 5020.1(k); or
 - A resource determined by the lead agency, in its discretion and supported by substantial evidence, to be significant pursuant to criteria set forth in subdivision (c) of Public Resources Code Section 5024.1? (In applying the criteria set forth in subdivision (c) of Public Resource Code Section 5024.1, the lead agency shall consider the significance of the resource to a California Native American tribe.)

FINDING: NO IMPACT:

No development or any ground disturbance is proposed with this application; therefore, no impacts to tribal cultural resources as defined in PRC Section 21704 will occur.

XIX. UTILITIES AND SERVICE SYSTEMS

Would the project:

- A. Require or result in the relocation or construction of new or expanded water, wastewater treatment or storm water drainage, electric power, natural gas, or telecommunications facilities, the construction or relocation of which could cause significant environmental effects; or
- B. Have sufficient water supplies available to serve the project and reasonably foreseeable future development during normal, dry and multiple dry years; or
- C. Result in a determination by the wastewater treatment provider which serves or may serve the project that it has adequate capacity to serve the project's projected demand in addition to the provider's existing commitments; or
- D. Generate solid waste in excess of State or local standards, or in excess of the capacity of local infrastructure, or otherwise impair the attainment of solid waste reduction goals; or
- E. Comply with federal, state, and local management and reduction statutes and regulations related to solid waste?

FINDING: NO IMPACT:

No changes to the existing utilities and services are anticipated. The existing 40-acre parcel contains a domestic well and an agricultural well. If the application is approved, a subject mapping procedure to create the proposed 1.18-acre parcel will be required. As a result, the 1.18-acre parcel will retain the domestic well which serves the existing residence and the remaining 38.06 acres will retain the agricultural well to serve the almond orchards. No increased wastewater capacity is proposed and no increased generation of solid waste or conflicts with solid waste reduction statutes is anticipated.

XX. WILDFIRE

If located in or near state responsibility areas or lands classified as very high fire hazard severity zones, would the project:

- A. Substantially impair an adopted emergency response plan or emergency evacuation plan, or telecommunications facilities, the construction or relocation of which could cause significant environmental effects; or
- B. Due to slope, prevailing winds, and other factors, exacerbate wildfire risks, and thereby expose project occupants to pollutant concentrations from a wildfire or the uncontrolled spread of a wildfire; or
- C. Require the installation or maintenance of associated infrastructure (such as roads, fuel breaks, emergency water sources, power lines or other utilities) that may exacerbate fire risk or that may result in temporary or ongoing impacts to the environment; or

D. Expose people or structures to significant risks, including downslope or downstream flooding or landslides, as a result of runoff, post-fire slope instability, or drainage changes?

FINDING: NO IMPACT:

The subject property is not in an area prone to the occurrence of wildfire.

XXI. MANDATORY FINDINGS OF SIGNIFICANCE

Would the project:

A. Have the potential to substantially degrade the quality of the environment, substantially reduce the habitat of a fish or wildlife species, cause a fish or wildlife population to drop below self-sustaining levels, threaten to eliminate a plant or animal community, substantially reduce the number or restrict the range of a rare or endangered plant or animal or eliminate important examples of the major periods of California history or prehistory?

FINDING: NO IMPACT:

The subject parcel is located in an area of agricultural production, sparse residential development, and is itself involved in ongoing agricultural operations. No development or physical changes to the environment are proposed with this application; therefore, no impacts to the quality of the environment or reduction in habitat for fish and wildlife species are anticipated.

B. Have impacts that are individually limited, but cumulatively considerable ("cumulatively considerable" means that the incremental effects of a project are considerable when viewed in connection with the effects of past projects, the effects of other current projects, and the effects of probable future projects)?

FINDING: LESS THAN SIGNIFICANT IMPACT:

As discussed under Section II and Section XI above, the proposed parcel creation will result in the conversion of a small portion of land to strictly residential use, which residential use is currently appurtenant to the farming operation. If this Variance request is approved, a 1.18-acre portion of the land which contains the residence will become independent of the remaining portion of the land which is dedicated to almond production. Additionally, the request to create a parcel containing less than the minimum acreage required by the underlying Zone District is inconsistent with both the Fresno County General Plan and Zoning Ordinance. However, due to the relatively small amount of acreage that will be converted and considering that the balance of the property, constituting approximately 38.06-acres, will remain in agricultural production, impacts to farmland resulting from this proposal would be less than significant.

C. Have environmental effects which will cause substantial adverse effects on human beings either directly or indirectly?

FINDING: NO IMPACT:

The approval of this application will not result in a change in land use of the subject property, or the proposed homesite parcel to be created. Both the residential use and the farming operation are existing. Therefore, the project will not result in environmental effects that would cause substantial adverse effects on human beings, directly of indirectly.

CONCLUSION/SUMMARY

Based upon the Initial Study prepared for Variance Application No. 4084, staff has concluded that the project will not have a significant effect on the environment. It has been determined that there would be no impacts to Aesthetics, Air Quality, Biological Resources, Cultural Resources, Energy, Greenhouse Gas Emissions, Hazards and Hazardous Materials, Hydrology and Water Quality, Mineral Resources, Noise, Population and Housing, Public Services, Recreation, Transportation, Tribal Cultural Resources Utilities and Service Systems, and Wildfire.

Potential impacts related to Agricultural and Forestry Resources, Geology and Soils, and Land Use and Planning have been determined to be less than significant.

A Negative Declaration is recommended and is subject to approval by the decision-making body. The Initial Study is available for review at 2220 Tulare Street, Suite A, street level, located on the southwest corner of Tulare and "M" Street, Fresno, California.

JS G:\4360Devs&PIn\PROJSEC\PROJDOCS\VA\4000-4099\4084\IS-CEQA\CEQA Pkg\VA 4084 IS wu.docx



County of Fresno

DEPARTMENT OF PUBLIC WORKS AND PLANNING STEVEN E. WHITE, DIRECTOR

DATE: March 9, 2020

TO: Department of Public Works and Planning, Attn: Steven E. White, Director

Department of Public Works and Planning, Attn: Bernard Jimenez, Assistant Director Department of Public Works and Planning, Attn: John R. Thompson, Assistant

Director

* Development Services and Capital Projects, Attn: William M. Kettler, Division Manager

- * Development Services and Capital Projects, Attn: Chris Motta, Principal Planner
- * Development Services and Capital Projects, Current Planning, Attn: Marianne Mollring, Senior Planner
- * Development Services and Capital Projects, Policy Planning, ALCC, Attn: Mohammad Khorsand, Senior Planner
- * Development Services and Capital Projects, Zoning & Permit Review, Attn: Daniel Gutierrez/James Anders
- * Development Services and Capital Projects, Site Plan Review, Attn: Hector Luna
- * Development Services and Capital Projects, Building & Safety/Plan Check, Attn: Dan Mather
- * Development Services and Capital Projects, Building & Safety/Plan Check, CASp, Attn: Dan Mather

Resources Division, Solid Waste, Attn: Amina Flores-Becker

Resources Division, Special Districts, Attn: Amina Flores-Becker/Chris Bump

Resources Division, Parks and Grounds, Attn: Amina Flores-Becker

- * Development Engineering, Attn: Kevin Nehring, Senior Engineer
- * Development Engineering, Attn: Laurie Kennedy, Grading/Mapping
- * Road Maintenance and Operations, Attn: John Thompson/Nadia Lopez
- * Design Division, Transportation Planning, Attn: Mohammad Alimi/Dale Siemer/Brian Spaunhurst/Gloria Hensley
- * Water and Natural Resources Division, Attn: Glenn Allen, Division Manager; Roy
- * Department of Public Health, Environmental Health Division, Attn: Deep Sidhu/ Steven Rhodes

Agricultural Commissioner, Attn: Melissa Cregan

Sheriff's Office, Attn: Captain John Zanoni, Lt. John Reynolds, Lt. Louie Hernandez, Lt. Kathy Curtice, Lt. Ryan Hushaw

County Counsel, Attn: Alison Samarin, Deputy County Counsel

* CA Department of Fish and Wildlife, Attn: Jim Vang, Environmental Scientist & R4CEQA@wildlife.ca.gov

State Water Resources Control Board, Division of Drinking Water, Fresno District, Attn: Jose Robledo, Caitlin Juarez

Dumna Wo Wah Tribal Government, Attn: Robert Ledger, Tribal Chairman/Eric Smith, Cultural Resources Manager/Chris Acree, Cultural Resources Analyst

Picayune Rancheria of the Chukchansi Indians, Attn: Heather Airey/Cultural Resources Director

Santa Rosa Rancheria Tachi Yokut Tribe, Attn: Ruben Barrios, Tribal Chairman/ Hector Franco, Director/Shana Powers, Cultural Specialist II Table Mountain Rancheria, Attn: Leanne Walker-Grant, Tribal Chairperson Table Mountain Rancheria, Attn: Robert Pennell, Cultural Resources Director/Kim Taylor, Cultural Resources Department/Sara Barnett, Cultural Resources Department

San Joaquin Valley Unified Air Pollution Control District (PIC-CEQA Division), Attn: PIC Supervisor

North Kings GSA, Attn: Kassy D. Chauhan, P.E. at kchauhan@fresnoirrigation.com (Rassy D. Chauhan) (Rassy D. Cha

Chaunan, P.E. at <u>kcnunan@fresnoimgation.com</u>

City of Fresno Fire Department/North Central Fire Protection District, Attn: George Mavrikis, Fire Marshall

FROM: Jeremy Shaw, Planner 3

Development Services and Capital Projects Division

SUBJECT: Initial Study Application No. 7811, Variance Application No. 4084

APPLICANT: C&A Farms, LLC

DUE DATE: March 23, 2020

The Department of Public Works and Planning, Development Services and Capital Projects Division is reviewing the subject applications proposing to allow the creation of a 1.18-acre parcel from an existing 40.00-acre parcel in the AE-20 (Exclusive Agricultural, 20-acre minimum parcel size) Zone District.

The subject parcel is located on the west side of South Rolinda Avenue approximately one quartermile south of its intersection with West Jensen Avenue, approximately four and one-half miles east of the nearest city limits of the City of Kerman, and approximately five and three quarter-miles west of the nearest city limits of the City of Fresno (SUP. DIST. 1) (025-041-37S) (2253 South Rolinda Avenue).

The Department is also reviewing for environmental effects, as mandated by the California Environmental Quality Act (CEQA) and for conformity with plans and policies of the County.

Based upon this review, a determination will be made regarding conditions to be imposed on the project, including necessary on-site and off-site improvements.

We must have your comments by **March 23, 2020.** Any comments received after this date may not be used.

NOTE - THIS WILL BE OUR ONLY REQUEST FOR WRITTEN COMMENTS. If you do not have comments, please provide a "NO COMMENT" response to our office by the above deadline (e-mail is also acceptable; see email address below).

Please address any correspondence or questions related to environmental and/or policy/design issues to me, Jeremy Shaw Planner, Development Services and Capital Projects Division, Fresno County Department of Public Works and Planning, 2220 Tulare Street, Sixth Floor, Fresno, CA 93721, or call (559) 600-4207 or email jshaw@fresnocountyca.gov.

JS

 $\label{lem:condition} G: \label{lem:condition} G: \label{lem:condition} G: \label{lem:condition} \label{lem:condition} A 4084 Routing Ltr. doc$

Activity Code (Internal Review): 2377

Enclosures

Date Received: 2-27-20

LOCATION:



Fresno County Department of Public Works and Planning

VA 4084

(Application No.)

MAILING ADDRESS:

Department of Public Works and Planning Development Services and Capital Projects Division 2220 Tulare St., 6th Floor Fresno, Ca. 93721 Southwest corner of Tulare & "M" Streets, Suite A Street Level

Fresno Phone: (559) 600-4497

APPLICATION FOR:	DESCRIPTION OF PROPOSED USE OR REQUEST:
Pre-Application (Type)	Allow the creation of an approx
Amendment Application Director Review and Approval	1.13 acre (home site) parcel from
☐ Amendment to Text ☐ for 2 nd Residence	
☐ Conditional Use Permit ☐ Determination of Merger	a 40.00 acre parcel in the
▼ Variance (Class)/Minor Variance	AE-20 Zone District.
☐ Site Plan Review/Occupancy Permit ☐ ALCC/RLCC	
☐ No Shoot/Dog Leash Law Boundary ☐ Other	
General Plan Amendment/Specific Plan/SP Amendment)	A444 11 02112
☐ Time Extension for	ALEC NO. 3342
CEQA DOCUMENTATION: Initial Study PER N/A	
PLEASE USE FILL-IN FORM OR PRINT IN BLACK INK. Answer all questions comple	etely. Attach required site plans, forms, statements
and deeds as specified on the Pre-Application Review. Attach Copy of Deed, in	cluding Legal Description.
LOCATION OF PROPERTY: West side of South Rolinda Ave,	
	West North Ave
Street address: 2253 S. Rolinda Ave; Fresno CA	
025 041 275	Section(s)-Twp/Rg: S 24 - T 14 S/R 18 E
	Section(s)-1wp/kg: 5 24 - 1 14 5/k 10 E
ADDITIONAL APN(s):	AND T Dobert
I, C & A Farms, LLC. (signature), deetare that I am the or	when, of authorized representative of the owner, of
the above described property and that the application and attached documents	are in all respects true and correct to the best of my
knowledge. The foregoing declaration is made under penalty of perjury.	
C & A Farms, LLC. 1306 W. Herndon Ave; Fresno	
Owner (Print or Type) C & A Farms, LLC. Address City Fresno	zip Phone O, CA CA, 93711 (559)440-8350
Applicant (Print or Type) Address City	Zip Phone
C. H. Robles & Associates 100 E. Cedar Ave; Coaling	
Representative (Print or Type) Address City	Zip Phone
CONTACT EMAIL: nabbasian@assemigroup.com	
OFFICE USE ONLY (PRINT FORM ON GREEN PAPER)	UTILITIES AVAILABLE:
Application Type / No.: VA 4084 Fee: \$6,049.00	/
Application Type / No.: Fee: \$	WATER: Yes X/NoX
Application Type / No.: Pre-Application Credit Fee: \$-247.00	Agency: Private Well
Application Type / No.: Fee: \$	
PER/Initial Study No.: 15 7811 Fee: \$1,212.00	SEWER: Yes No No
Ag Department Review: Fee: \$ 76.00 Health Department Review: Fee: \$ 703.00	Agency: Septic System
Received By: 7.5 Invoice No.: 127694 TOTAL: \$ 7, 793.00	
STAFF DETERMINATION: This permit is sought under Ordinance Section:	Sect-Twp/Rg: T S /R E
	APN#
Related Application(s):	APN#
Zone District: AE - 20	APN #
Parcel Size:	APN#
	over



Pre-Application Review

Development dervices	
and Capital Projects Mail To: Department	ent of Public Works and Planning
Division CH Robles & Associates)
100 F Cedar Ave	IBER: 39639
FDES	PLICANT: C.H. Robles & Associates
	ONE: (559) 440-8350
PROPERTY LOCATION: 2253 S. Rolinda Ave. En	nail: chrobles assoc@att.net
APN: 025 - 041 - 37s ALCC: No Yes # 3342	VIOLATION NO. None
CNEL: No_X_Yes(level) LOW WATER: No_X_YesWITHIN ½ MILE	
ZONE DISTRICT: AE-20; SRA: No_X_YesHOMESITE D	ECLARATION REQ'D.: No X Yes
LOT STATUS:	
Zoning: (X) Conforms; () Legal Non-Conforming lot; () Deed	Review Req'd (see Form #236)
Merger: May be subject to merger: No_X_YesZM# Map Act: () Lot of Rec. Map; (X) On '72 rolls; () Other	Initiated In process
Map Act: () Lot of Rec. Map; (X) On '72 rolls; () Other	_; () Deeds Req'd (see Form #236)
SCHOOL FEES: No X Yes DISTRICT: Central Unified School District	
FMFCD FEE AREA: (X) Outside () District No.:	a parcel from a 40 acre parcel in the
AE-20 Zone District. VA to waive size of parcel. If Variance approved, mapping	
Parcel Requirements: 20 acres, 165 ft. lot width w/165 ft. public road frontage,	
COMMENTS:	
	ez DATE: 1/18/2019
ANNEX REFERRAL (LU-G17/MOU): Apriculture	(X)AG COMM: \$70.00 ()ALCC: ()Viol. (35%): ()Other: ()Other: 54.040.00
COMMENTS: Pre-Applica	tion Fee: - \$247.00 ty Filing Fee: \$1,193.00
Total Count	y ming rec.
FILING REQUIREMENTS: OTHER FILING FEES	
 (★) This Pre-Application Review form (★) Copy of Deed / Legal Description (★) CA Dept. of Fish & W (★) Photographs 	
	5/1////
	P # 113 F00: \\ \\ \ \ \ \
(X) Statement of Variance Findings	PLU # 113 Fee: \$247.00
() Statement of Variance Findings () Statement of Intended Use (ALCC) () Dependency Relationship Statement	Note: This fee will apply to the application fee if the application is submitted within six (6)

BY: DANIELLE Crider PHONE NUMBER: (559) 1000 - 91009

Referral Letter #_

DATE: 1/22/18

NOTE: THE FOLLOWING REQUIREMENTS MAY ALSO APPLY: (X) SITE PLAN REVIEW
() BUILDING PLANS

(¥) COVENANT (¥) MAP CERTIFICATE (X) PARCEL MAP

) BUILDING PERMITS (X) FINAL MAP) WASTE FACILITIES PERMIT () FMFCD FEES) SCHOOL FEES

(N) ALUC or ALCC () OTHER (see reverse side)

Rev 12/14/18 F226 Pre-Application Review

OVER.....

Legend

City Sphere of Influence

CLAYTOR

Miles

ADAMS

POL

1.8

0.45 0.9

RECORDING REQUESTED BY:

Old Republic Title Company

Escrow No.: 1411007701-93

APN: 025-041-37S

When Recorded Mail Document and Tax Statements to:

C & A Farms, LLC 1306 W. Herndon Ave., Ste. #101 Fresno, CA 93711

FRESNO County Recorder Paul Dictos, C.P.A. DOC-2016-0144959-00 Acct 8002-Old Republic Title CONCORD Friday, OCT 21, 2016 08:00:00 Tt! Pd \$1,337.00 Rcpt # 0004640688 APR/R7/1-3

SPACE ABOVE THIS LINE IS FOR RECORDER'S USE

Corporation Grant Deed

The undersigned grantor(s) declare(s): Documentary Transfer Tax is \$1,320.00

(X) computed on full value of property conveyed, or

() computed on full value less of liens and encumbrances remaining at time of sale.

(X) Unincorporated area: () City of

FOR A VALUABLE CONSIDERATION, receipt of which is hereby acknowledged, BRAR Holdings Inc.

hereby GRANT(S) to C & A Farms, LLC, a California Limited Liability Company

that property in Unincorporated area of Fresno County, State of California, described as follows: See "Exhibit A" attached hereto and made a part hereof.

RECORDING REQUESTED BY:

Old Republic Title Company

Escrow No.: 1411007701-DB

APN: 025-041-37S

When Recorded Mail Document and Tax Statements to:

C & A Farms, LLC 1306 W. Herndon Ave., Ste. #101 Fresno, CA 93711 This document has been electronically recorded. Sea The attached cover page for recording impordation

SPACE ABOVE THIS LINE IS FOR RECORDER'S USE

Corporation Grant Deed

The undersigned grantor(s) declare(s): Documentary Transfer Tax is \$1,320.00

(X) computed on full value of property conveyed, or

computed on full value less of liens and encumbrances remaining at time of sale.

(X) Unincorporated area:

() City of

FOR A VALUABLE CONSIDERATION, receipt of which is hereby acknowledged, BRAR Holdings Inc.

hereby GRANT(S) to C & A Farms, LLC, a California Limited Liability Company

that property in Unincorporated area of Fresno County, State of California, described as follows: See "Exhibit A" attached hereto and made a part hereof.

Date: October 18, 2016
In Witness Whereof, said corporation has caused its corporate name and seal to be affixed hereto and this instrument to be executed by its duly authorized officers.
BRAR Holdings Inc., a California Corporation
By:
A notary public or other officer completing this certificate verifies only the identity of the individual who signed the document to which this certificate is attached, and not the truthfulness, accuracy, or validity of that document.
State of County of Walk of Defore me, a Notary Public, personally appeared State of County of Co
I certify under PENALTY OF PERJURY under the laws of the State of California that the foregoing paragraph is true and correct.
WITNESS my hand and official seal. Signature: G. ROCK NOTARY PUBLIC - CALIFORNIA COMMISSION # 2043653 FRESNO COUNTY My Comm. Exp. October 30, 2017

(Seal)

(Typed or Printed)

Name:

EXHIBIT A

The land referred to is situated in the unincorporated area of the County of Fresno, State of California, and is described as follows:

The Southeast Quarter of the Northwest Quarter of Section 24, Township 14 South, Range 18 East, Mount Diablo Base and Meridian, in the County of Fresno, State of California, according to the Official plat thereof.

Excepting therefrom an undivided 1/2 interest in and to all oil, gas and other hydrocarbons and minerals now or at any time hereafter situate therein and thereunder, together with all easements and rights necessary or convenient for the production, storage and transportation thereof and the exploration and testing of the said real property and also the right to drill for, produce and use water from said real property in connection with drilling or mining operations thereon, as reserved in the deed from George Schneider and Mary Schneider, husband and wife, to Rollo R. Shamp and Beulah E. Shamp, husband and wife, as joint tenants, dated January 24, 1940, recorded March 27, 1946, in Volume 2366, Page 178, as Document No. 24602.

Also excepting therefrom an undivided 1/4th interest in and to all oil, gas and other hydrocarbons and minerals now or at any time hereafter situate therein and thereunder, together with all easements and rights necessary or convenient for the production, storage and transportation thereof and the exploration and testing of the said real property and also the right to drill for, produce and sew water from the said real property in connection with drilling or mining operations thereon, as reserved in the deed from Rollo R. Shamp and Beulah E. Shamp, husband and wife to Harley L. Scott and Ruth Scott, his wife, as joint tenants, dated July 12, 1951, recorded July 27, 1951, in Book 3047 Page 2 of Official Records, Document No. 41323.

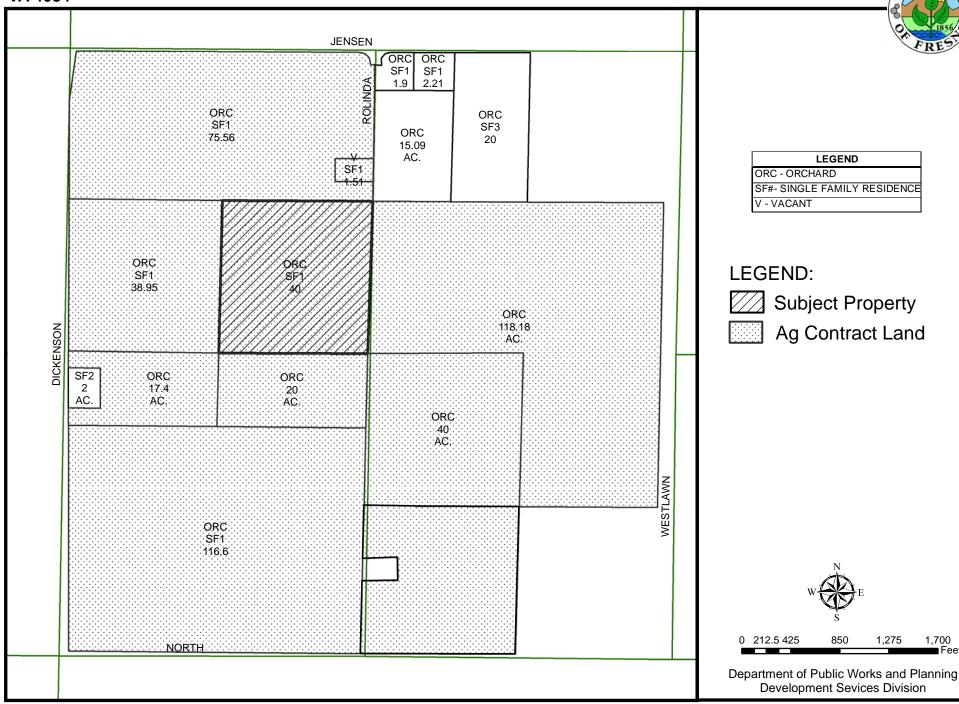
"Notwithstanding the aforementioned exceptions, it is the intention of the Grantor herein to convey any and all remaining oil, gas and other hydrocarbons and minerals which Grantor may hold in and to said land to the Grantee herein."

APN: 025-041-37

VA 4084

EXISTING LAND USE MAP





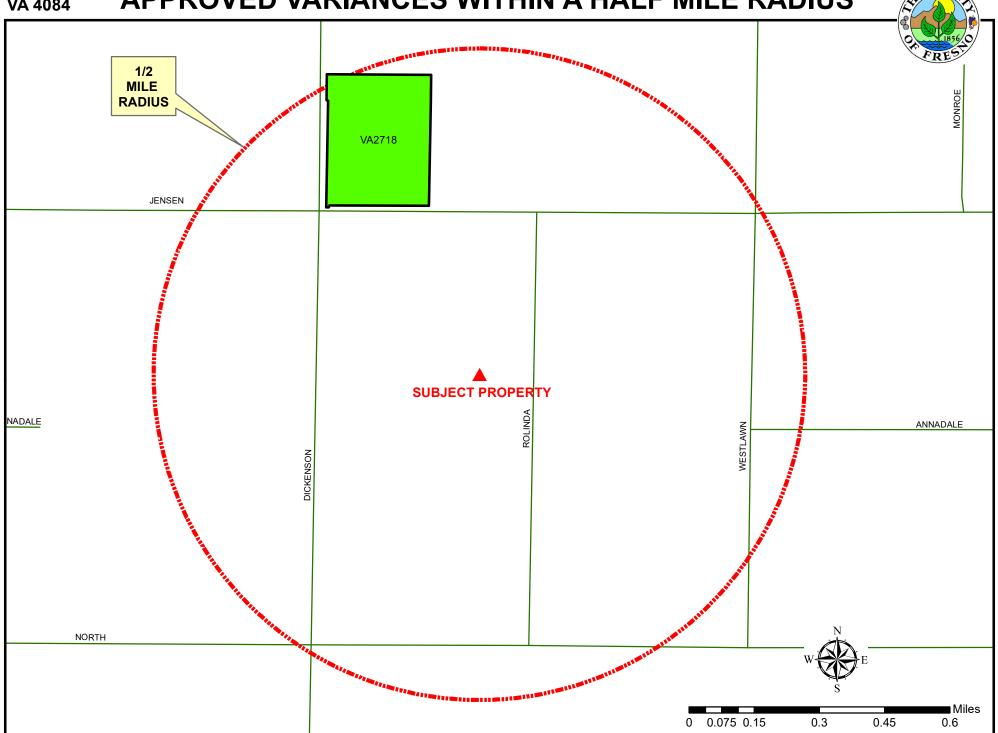
3,500

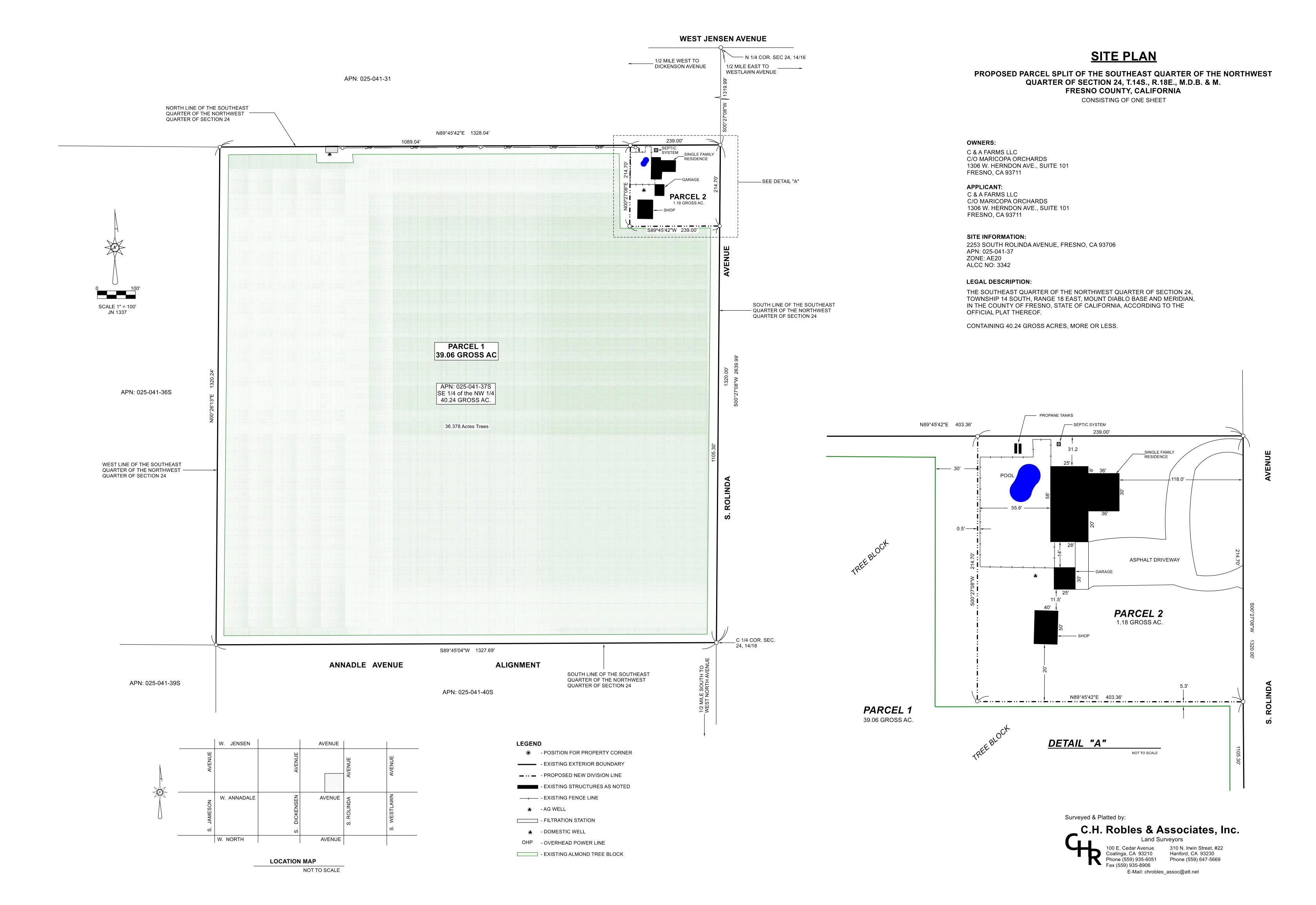
7,000

CENTRAL

CENTRA

VA 4084 APPROVED VARIANCES WITHIN A HALF MILE RADIUS





Pre-Application Review No. 39639 (APN 25-041-37S)

Finding No. 1 (Exceptional of Extraordinary Circumstances)

The subject parcel is located in an area of Fresno County that is planned and zoned for agricultural uses. The property that is the subject of this Variance request is primarily developed with almond trees, a single-family home, and several outbuildings. The proposed variance, if approved, would provide the owner with the ability to subdivide the subject site and create two parcels, one with 1.18 acres, and one with 39.06 acres. Currently, the 40-acre parcel could be divided into two parcels, both with 20 acres. If the requested variance is approved and a Parcel Map is approved the applicant will record a covenant on the entire property to eliminate the possibility of future division into smaller parcels. All of the "domestic" improvements are on the 1.18 acres (future "Residential Parcel") that is proposed for division from the 39.06 acre "Agricultural Parcel". Generally, other agricultural properties do not record a covenant to protect against future division of the property. This fact makes this Variance / Division proposal unique in this area.

Finding No. 2. (Preservation of a Substantial Property Right)

The applicants' request to divide the 40-acre property into two parcels is not unique to this area. Within one mile of the subject site, there are 10 (ten) examples of small $(1.0-2.0\,\mathrm{acres})$ parcels adjacent to agricultural properties. If the requested variance is approved, the property owner will enjoy a right that is possessed by other nearby property owners under like conditions and having the same zoning classification.

Finding No. 3 (Public Welfare)

The applicants' proposal to apply for and obtain a variance and to divide the property will not be detrimental to the public welfare or injurious to property in the vicinity. All of the improvements (sewer, water, PG&E, septic system, water well) on the proposed "1.15-acre Residential Parcel" are existing and no additional improvements are planned at this time.

Finding No. 4: (General Plan)

The proposal for a variance to provide the basis for a future mapping process is consistent with the General Plan. This proposal will not result in agricultural land to be removed from production nor will it serve to stimulate such activity. The applicants' commitment to hold the 39.06 acres as one parcel and take away the possibility of future land division actually helps the viability of the surrounding agricultural area. Therefore, the proposed variance is consistent with the Fresno County General Plan



2. ELEVATION LOOKING WEST FORM ROLINDA STREET



3. ELEVATION LOOKING WEST FORM ROLINDA STREET



4. ELEVATION LOOKING WEST FORM ROLINDA STREET



5. ELEVATION LOOKING WEST FORM ROLINDA STREET



8. ELEVATION LOOKING NORTH FORM ROLINDA STREET



11. ELEVATION LOOKING NORTH FORM ROLINDA STREET



16. ELEVATION LOOKING NORTH



17. ELEVATION LOOKING EAST



18. ELEVATION LOOKING EAST



22. ELEVATION LOOKING NORTH