

County of Fresno

DEPARTMENT OF PUBLIC WORKS AND PLANNING STEVEN E. WHITE, DIRECTOR

DATE: February 3, 2020

TO: Department of Public Works and Planning, Attn: Steven E. White, Director

Department of Public Works and Planning, Attn: Bernard Jimenez, Assistant Director

Department of Public Works and Planning, Attn: John R. Thompson, Assistant

Director

Development Services and Capital Projects, Attn: William M. Kettler, Division

Manager

Development Services and Capital Projects, Attn: Chris Motta, Principal Planner Development Services and Capital Projects, Current Planning, Attn: Marianne

Mollring, Senior Planner

Development Services and Capital Projects, Policy Planning, ALCC,

Attn: Mohammad Khorsand, Senior Planner

Development Services and Capital Projects, Zoning & Permit Review, Attn: Daniel

Gutierrez/James Anders

Development Services and Capital Projects, Site Plan Review, Attn: Hector Luna Development Services and Capital Projects, Building & Safety/Plan Check, CASp,

Attn: Dan Mather

Development Engineering, Attn: Laurie Kennedy, Grading/Mapping

Road Maintenance and Operations, Attn: John Thompson/Nadia Lopez

Design Division, Transportation Planning, Attn: Mohammad Alimi/Dale Siemer/Brian

Spaunhurst/Gloria Hensley

Water and Natural Resources Division, Attn: Glenn Allen, Division Manager; Roy **Jimenez**

Department of Public Health, Environmental Health Division, Attn: Deep Sidhu/

Steven Rhodes

Agricultural Commissioner, Attn: Melissa Cregan

U.S. Fish and Wildlife Service, San Joaquin Valley Division,

Attn: Matthew Nelson, Biologist

CA Regional Water Quality Control Board, Attn: Dale Harvey

CALTRANS, Attn: Dave Padilla

CA Department of Fish and Wildlife, Attn: Craig Bailey, Environmental Scientist & R4CEQA@wildlife.ca.gov

State Water Resources Control Board, Division of Drinking Water, Fresno District, Attn: Jose Robledo, Caitlin Juarez

CA Department of Toxic Substance Control (CEQA unit), Attn: Dave Kereazis Picayune Rancheria of the Chukchansi Indians, Attn: Heather Airey/Cultural Resources Director

Santa Rosa Rancheria Tachi Yokut Tribe, Attn: Ruben Barrios, Tribal Chairman/ Hector Franco, Director/Shana Powers, Cultural Specialist II

Table Mountain Rancheria, Attn: Robert Pennell, Cultural Resources Director/Kim Taylor, Cultural Resources Department/Sara Barnett, Cultural Resources Department

San Joaquin Valley Unified Air Pollution Control District (PIC-CEQA Division),

Attn: PIC Supervisor

Westside Subbasin GSA, Attn: Kiti Buelna Campbell, P.E. at kcampbell@wwd.ca.gov

Westlands Water District, Attn: Russ Freeman, Jose Gutierrez, Katarina Campbell

Westside Resource Conservation District, Attn: Sarge Green

Fresno County Fire Protection District, Attn: Jim McDougald, Division Chief

FROM: Thomas Kobayashi, Planner

Development Services and Capital Projects Division

SUBJECT: Initial Study Application No. 7798 and Classified Conditional Use Permit Application

No. 3668

APPLICANT: Apco - Ettner, Inc.

DUE DATE: February 18, 2020

The Department of Public Works and Planning, Development Services and Capital Projects Division is reviewing the subject application proposing to amend CUP 2085 to allow expansion of an existing fertilizer operation on a 5.02-acre parcel in the AE-20 (Exclusive Agricultural, 20-acre minimum parcel size) Zone District.

The Department is also reviewing for environmental effects, as mandated by the California Environmental Quality Act (CEQA) and for conformity with plans and policies of the County.

Based upon this review, a determination will be made regarding conditions to be imposed on the project, including necessary on-site and off-site improvements.

We must have your comments by <u>February 18, 2020</u>. Any comments received after this date may not be used.

NOTE - THIS WILL BE OUR ONLY REQUEST FOR WRITTEN COMMENTS. If you do not have comments, please provide a "NO COMMENT" response to our office by the above deadline (e-mail is also acceptable; see email address below).

Please address any correspondence or questions related to environmental and/or policy/design issues to me, Thomas Kobayashi, Planner, Development Services and Capital Projects Division, Fresno County Department of Public Works and Planning, 2220 Tulare Street, Sixth Floor, Fresno, CA 93721, or call (559) 600-4224 or email TKobayashi@FresnoCountyCA.gov.

IK
G:\4360Devs&Pln\PROJSEC\PROJDOCS\CUP\3600-3699\3668\ROUTING\CUP 3668 Routing Ltr.doc

Activity Code (Internal Review): 2440

Enclosures

Fresno County Department of Public Works and Planning

Date Received: 1/22/20

CUP3668 45*7748*

MAILING ADDRESS:

Department of Public Works and Planning Development Services and Capital Projects Division 2220 Tulare St., 6th Floor Fresno, Ca. 99721

LOCATION:

Southwest corner of Tulare & "M" Streets, Suite A

Street Level

Fresno Phone: (559) 600-4497

APPLICATION FOR:	DESCRIPTION OF PROPOSED USE OR REQUEST:
Pre-Application (Type) Amendment Application Amendment to Text I for 2 nd Residence Conditional Use Permit Determination of Merger Variance (Class)/Minor Variance Agreements Site Plan Review/Occupancy Permit ALCC/RLCC No Shoot/Dog Leash Law Boundary General Plan Amendment/Specific Plan/SP Amendment) Time Extension for	Amending the CUP to allow expansion of existing fentilizer gametic
PLEASE USE FILL-IN FORM OR PRINT IN BLACK INK. Answer all questions compand deeds as specified on the Pre-Application Review. Attach Copy of Deed, LOCATION OF PROPERTY: Wat side of for any street address: 21 9 5 6 6 50 0	including Legal Description. Aug. 1 M+. Whitwey July
APN: (2 50/130/04 5 Parcel size:	Section(s)-Twp/Rg: S T S/R E owner, or authorized representative of the owner, of
This had 0 (0 (2) PO Box 338 Owner (Print or Type) APCO-ET+NEQ, INC 5588 N Palmane Applicant (Print or Type) Address Can	Five Points 4 93624 Gresno 93704 559-2693303
Representative (Print or Type) Address City CONTACT EMAIL:	r Zip Phose
OFFICE USE ONLY (PRINT FORM ON GREEN PAPER) Application Type / No.: (UP 3/4/5 (Newdown)) Fee: \$2,284.5 Application Type / No.: Fee: \$ -847.0 Application Type / No.: Fee: \$ -848.0 Application Type / No.: Fee: \$	SD WATER: Yes / No Agency: CO SEWER: Yes / No Agency:
STAFF DETERMINATION: This permit is sought under Ordinance Section: Related Application(s): Zone District: AE-20 Parcel Size: 5.02 00845	Sect-Twp/Rg: T S/R E APN # APN # APN #



Development Services and Capital Projects Division

Mall Ta: GUILLERINO'S CONSTRUCTION 41826 ROAD 92 DINIJBA, CA 93618 Email Ta WILLYALVARADO (alsiseigi oisa). Nici

COMMENTS: FOR PROPOSED CONTAINMENT FOUNDATION FOR FUTURE TANKS. [PC #19-0230]

Pre-Application Review

gent of Public Works and Planning

FREST	WILLYALVARADO WISBCGLOBALNET	NUMBER: APPLICANT:	19-107248 WILLY ALVARADO
	Tabbase Contraction	J PHONE:	559-318-0104
PROPERTY LOCATION: 21	929 S. LASSEN AVE., FIVE PO	DINTS, CA 93624	
APN: 050 - 130 - 04S	aloc: No X Yes#	VIOLATION NO	aria da Awar d
CNEL: No X Yes (level) L	.OW WATER: No X Yes \	MITHIN 14 MILE OF CITY: N	o <u>N/A Yes</u>
ZONE DISTRICT: AE-20 ; S		IOMESITE DECLARATION	REQ'D.: No X Yes
LOT STATUS:			
Zoning: () Conforms;	(X) Legal Non-Conforming Id	st; () Deed Review Reg'o	(see Form #236)
Merger: May be subjec	t to merger: No <u>X</u> Yes 2	'M#Initiated	In process
Map Act: () Lot of Rec. Map;	() On '72 rolls; (X) Other <u>Fermit I</u>	<u>fisiory ;</u> () Deeds Reg'd (ses l	amı (236)
SCHOOL FEES: No Yes X DISTRIC	l': <u>Grandale Uniffed l'ouster Aces 5,40m</u>	KIIK ACTORNO AMBIJANG SUNTE	<u>Миличу Рекові (Ласла): 102 — 108. </u>
FMFCD FEE AREA: (X) Outside	· () District No.:	FLUUD FKUNE: N	2
PROPOSAL AMEND CUP 2085	\$Komilia kalinda kilasanininininin	/=/9/WE2/US#/MG/22/3///E/4≡	CUTERAINT.

GENERAL PLAN POLICIES: ,	PROCEDU	<u>RES AND FEES:</u>
AND USE DESIGNATION: Aucteu Hugal	()GPA:	()MINOR VA:
COMMUNITY PLAN:	()AA;	(X)HD: \$ 992.00 (K)AG COMM: \$193.00
REGIONAL PLAN:	_ (X)CUP:\\\\\\\\\\\\\\\\\\\\\\\\\\\\\\\\\\\\	
SPECIFIC PLAN:	_ ()DRA:	- ()ALCC:
SPECIAL POLICIES:	()VA:	(X ISPER : 15 5/101.00
SPHERE OF INFLUENCE:	(()Vlot. (35%):
NNEX REFERRAL (LU-G17/MOU):	(_ ()Other:
	Filing	Fee: \$ 7,370,156
COMMENTS:	Pre-Application Total County Fil	Fee: - \$247.00 ing Fee: \$17,023.50

<u>FILING REQUIREMENTS:</u>

(X) Land Use Applications and Fees.

(人) This Pre-Application Review form (X) CA Dept. of Fish & Wildlife (CDFW):(\$50) (\$50+\$2,354,75) ()() Copy of Deed / Legal Description (Separate check to Fresno County Clerk for pass-thre to CDFW. (X) Photographs Must be paid prior to IS closure and prior to setting hearing date.)) Letter Verifying Dood Review (火) IS Application and Fees* * Upon review of project materials, an Initial Study (IS) with fees may be required. (K) Site Plans - 4 copies (folded to 8.5"X11") + 1 - 8.5"x11" reduction (🔾) Floor Plan & Elevations - 4 copies (folded to 8.5"X11") + 1 - 8.5"x11" reduction (X) Project Description / Operational Statement (Typed) Statement of Variance Findings Statement of Intended Use (ALCC)) Dependency Relationship Statement) Resolution/Letter of Release from City of

					4									

Referral Letter#

NOTE: THE FOLLOWING REQUIREMENTS MAY ALSO APPLY:

) COVENANT) MAP CERTIFICATE) PARCELMAP J FINAL MAP) FWFCO FEES

) ALUG OF ALCC

BY Thomas holosines

IX) SITE PLAN REVIEW (%) BUILDING PLANS

🗃 BUILDING PERMITS) WASTE FACILITIES PERMIT) SCHOOL FEES

) OTHER (see reverse side)

OTHER FILING FEES:

(Separate check to Southern San Joaquin Valley Info. Center)

() Archaeological Inventory Fee: \$75 at time of filing

PLU#113

Fee: \$247.00

Note: This fee will apply to the application fee if the application is submitted within six (6) months of the date on this misipt.

RECEIVED

JAN 4 9 2020

DEPARTMENT OF PUBLIC WORKS DENTLOPMENT SERVICES CANSICA DENTLOPMENT SERVICES CANSICA

ofen ...

Rev 12/14/15 F226 Pre-Application Review



Proposed Project: Ame No

Project Location: 2

Project Address: _ Sine

Assessor's Parcel No. 050

Section/Township/Range: <u>050/130/</u>

5.

6.

j.

INSTRUCTIONS

RECEIVED COUNTY OF FRESNO

JAN 2 3 2020

County of Fresno

OFFICE USE ONLY

IS No. 7798

OVER.....

Project

DEPARTMENT OF PUBLIC WORKS AND PLANNING DEVELOPMENT SERVICES DIVISION

Answer all questions completely. An incomplete form may delay processing of your application. Use additional paper if necessary and attach any supplemental

DEPARTMENT OF PUBLIC WORKS AND PLANNING STEVEN E. WHITE, DIRECTOR

INITIAL STUDY APPLICATION

information to this form. Attach an operational statement if appropriate. This No(s). application will be distributed to several agencies and persons to determine the potential environmental effects of your proposal. Please complete the form in a Application Rec'd.: legible and reproducible manner (i.e., USE BLACK INK OR TYPE). GENERAL INFORMATION Phone/Fax_ 1. Applicant: AYC 2. Mailing Address: 5 Phone/Fax: 3.

8. Parcel Size:

10.	Land Conservation Contract No. (If applicable):
11.	What other agencies will you need to get permits or authorization from:
	LAFCo (annexation or extension of services) CALTRANS Division of Aeronautics Water Quality Control Board Other SJVUAPCD (Air Pollution Control District) Reclamation Board Department of Energy Airport Land Use Commission
12.	Will the project utilize Federal funds or require other Federal authorization subject to the provisions of the National Environmental Policy Act (NEPA) of 1969? Yes No
	If so, please provide a copy of all related grant and/or funding documents, related information and environmental review requirements.
13.	Existing Zone District ¹ : AE-20
14.	Existing General Plan Land Use Designation ¹ :
	VIRONMENTAL INFORMATION
15.	Present land use: Ag Fef, I we Refa, I Describe existing physical impropenents including buildings, water (wells) and sewage facilities, roads, and lighting. Include a site plan or map showing these improvements:
	Describe the major vegetative cover: VA
	Any perennial or intermittent water courses? If so, show on map:
	Is property in a flood-prone area? Describe: Nation
	it winds word antial school atc):
<i>16.</i>	Describe surrounding land uses (e.g., commercial, agricultural, residential, school, etc.):
	North: Forman
	South: All
	East: MI
	West:

W	hat l	and use	e(s) in the area may impact your project?:	None
Tr	ansp	ortatio	n:	
N	OTE	: The	information below will be used in determining to also show the need for a Traffic Impact Study (raffic impacts from this project. The TIS) for the project.
Α.	<i>p</i>	Vill add	litional driveways from the proposed project site Yes No	be necessary to access public roads?
В.	I	aily tro	iffic generation:	
		I.	Residential - Number of Units Lot Size Single Family Apartments	=NA
		II.	Commercial - Number of Employees Number of Salesmen Number of Delivery Trucks Total Square Footage of Building	
		III.	Describe and quantify other traffic generation	on activities:
<i>D</i>	escri	be any	source(s) of noise from your project that may a <u>j</u>	ffect the surrounding area:
D	escri	be any	source(s) of noise in the area that may affect yo	our project: No42
D	escri	ibe the j	probable source(s) of air pollution from your pr	oject: None

24.	Anticipated volume of water to be used (gallons per day)2: No Change
25.	Proposed method of liquid waste disposal: (V) septic system/individual () community system ³ -name L
26.	Estimated volume of liquid waste (gallons per day)2: No Change
27.	Anticipated type(s) of liquid waste: po charge
28.	Anticipated type(s) of hazardous wastes ² : None
29.	Anticipated volume of hazardous wastes ² : None
30.	Proposed method of hazardous waste disposal ² :
<i>31</i> .	Anticipated type(s) of solid waste:
32.	Anticipated amount of solid waste (tons or cubic yards per day):
33.	Anticipated amount of waste that will be recycled (tons or cubic yards per day):
34.	Proposed method of solid waste disposal:
<i>35</i> .	Fire protection district(s) serving this area: Fresho County
<i>36</i> .	Has a previous application been processed on this site? If so, list title and date:
37.	Do you have any underground storage tanks (experient tanks)? Yes No No
38.	If yes, are they currently in use? Yes No_WA
То	THE BEST OF MYKNOWLEDGE, THE FOREGOING INFORMATION IS TRUE.
	1-15-70
Si	GNATURE

(Revised 12/14/18)

¹Refer to Development Services and Capital Projects Conference Checklist
²For assistance, contact Environmental Health System, (559) 600-3357
³For County Service Areas or Waterworks Districts, contact the Resources Division, (559) 600-4259

NOTICE AND ACKNOWLEDGMENT

INDEMNIFICATION AND DEFENSE

The Board of Supervisors has adopted a policy that applicants should be made aware that they may be responsible for participating in the defense of the County in the event a lawsuit is filed resulting from the County's action on your project. You may be required to enter into an agreement to indemnify and defend the County if it appears likely that litigation could result from the County's action. The agreement would require that you deposit an appropriate security upon notice that a lawsuit has been filed. In the event that you fail to comply with the provisions of the agreement, the County may rescind its approval of the project.

STATE FISH AND WILDLIFE FEE

State law requires that specified fees (effective January 1, 2020: \$3,343.25 for an EIR; \$2,406.75 for a Mitigated/Negative Declaration) be paid to the California Department of Fish and Wildlife (CDFW) for projects which must be reviewed for potential adverse effect on wildlife resources. The County is required to collect the fees on behalf of CDFW. A \$50.00 handling fee will also be charged, as provided for in the legislation, to defray a portion of the County's costs for collecting the fees.

The following projects are exempt from the fees:

- 1. All projects statutorily exempt from the provisions of CEQA (California Environmental Quality Act).
- 2. All projects categorically exempt by regulations of the Secretary of Resources (State of California) from the requirement to prepare environmental documents.

A fee exemption may be issued by CDFW for eligible projects determined by that agency to have "no effect on wildlife." That determination must be provided in advance from CDFW to the County at the request of the applicant. You may wish to call the local office of CDFW at (559) 222-3761 if you need more information.

Upon completion of the Initial Study you will be notified of the applicable fee. Payment of the fee will be required before your project will be forwarded to the project analyst for scheduling of any required hearings and final processing. The fee will be refunded if the project should be denied by the County.

Applicant's Signature

/_/5_ ZO

Date

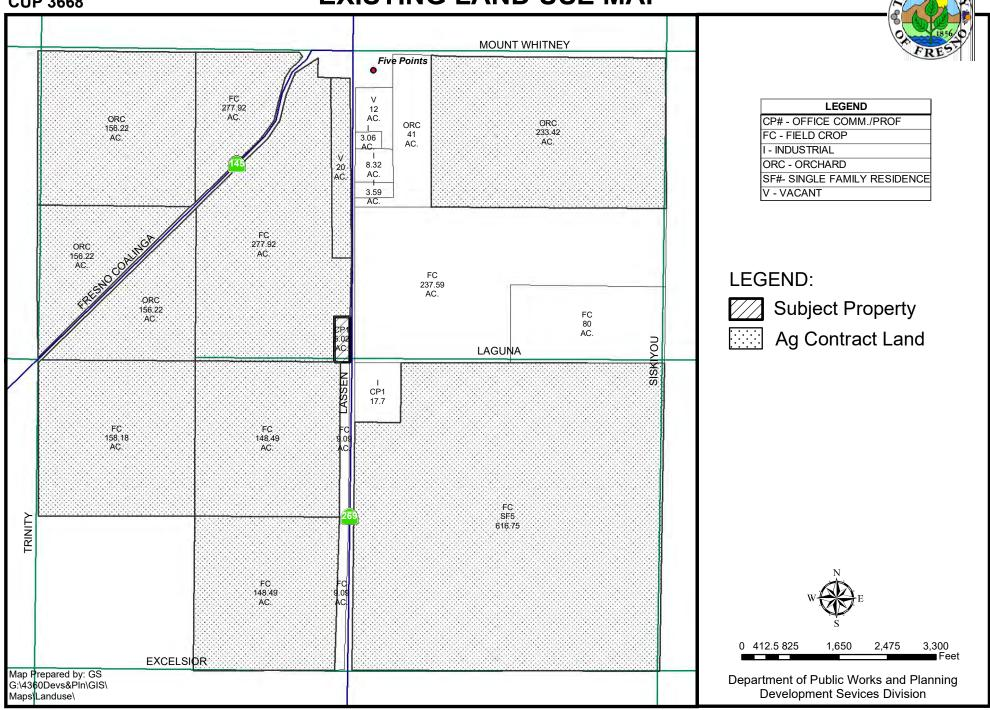
G:\\4360Devs&Pln\PROJSEC\PROJDOCS\TEMPLATES\IS-CEQA TEMPLATES\Initial Study App. Dotx

2/23/2018

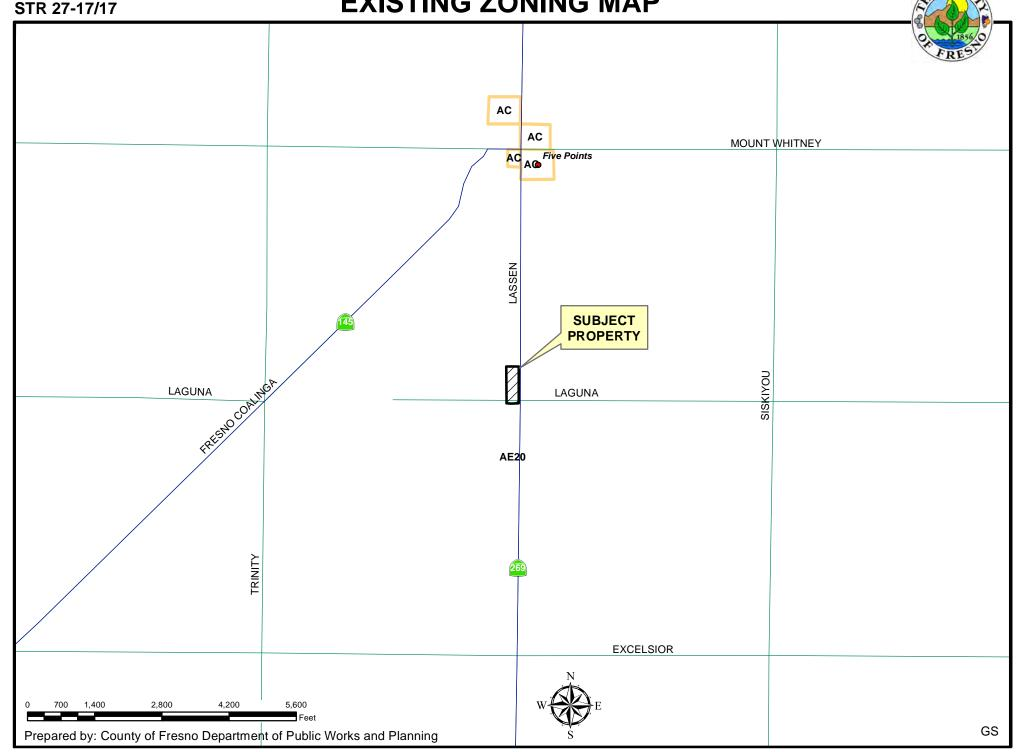
Note - Assessor's Block Numbers Shown in Ellipses

Assessor's Parcel Numbers Shown in Circles

EXISTING LAND USE MAP



EXISTING ZONING MAP



RECEIVED
JAN 2 3 2020

DEPARTMENT OF PUBLIC WORKS AND PLANNING DEVELOPMENT SERVICES DIVISION

Delaware The First State

Page 1

I, JEFFREY W. BULLOCK, SECRETARY OF STATE OF THE STATE OF
DELAWARE, DO HEREBY CERTIFY THE ATTACHED IS A TRUE AND CORRECT
COPY OF THE CERTIFICATE OF AMENDMENT OF "CROP PRODUCTION
SERVICES, INC.", CHANGING ITS NAME FROM "CROP PRODUCTION
SERVICES, INC." TO "NUTRIEN AG SOLUTIONS, INC.", FILED IN THIS
OFFICE ON THE TWENTY-EIGHTH DAY OF JUNE, A.D. 2018, AT 2:11
O'CLOCK P.M.

AND I DO HEREBY FURTHER CERTIFY THAT THE EFFECTIVE DATE OF THE AFORESAID CERTIFICATE OF AMENDMENT IS THE FIRST DAY OF JULY, A.D. 2018.

A FILED COPY OF THIS CERTIFICATE HAS BEEN FORWARDED TO THE NEW CASTLE COUNTY RECORDER OF DEEDS.

TANYS OF THE PROPERTY OF THE P

Authentication: 202996141

Date: 07-02-18

State of Delaware Secretary of State Division of Corporations Delivered 02:11 PM 06/28/2018 FILED 02:11 PM 06/28/2018 SR 20185421339 - File Number 3678416

CERTIFICATE OF AMENDMENT TO CERTIFICATE OF INCORPORATION

Crop Production Services, Inc., a corporation organized and existing under and by virtue of the General Corporation Law of the State of Delaware (the "Corporation"),

DOES HEREBY CERTIFY:

FIRST: That the Board of Directors ("Board") by unanimous written consent, adopted a resolution proposing and declaring advisable the following amendment to the Certificate of Incorporation of the Corporation:

RESOLVED, that the Certificate of Incorporation of the Corporation be amended by changing Article I thereof so that, as amended, such Article shall be and read as follows:

"ARTICLE I

<u>NAME</u>

The name of the corporation is Nutrien Ag Solutions, Inc. (referred to hereinafter as the "Corporation")."

SECOND: That in lieu of a meeting and vote of stockholders, the stockholders have given unanimous written consent to such amendment in accordance with the provisions of Section 228 of the General Corporation Law of the State of Delaware.

THIRD: That the aforesaid amendment was duly adopted in accordance with the applicable provisions of Sections 242 and 228 of the General Corporation Law of the State of Delaware.

FOURTH: That this Certificate of Amendment of the Certificate of Incorporation shall be effective as of July 1, 2018.

IN WITNESS WHEREOF, said Crop Production Services, Inc. has caused this certificate to be signed this 31st day of May, 2018.

CROP PRODUCTION SERVICES, INC.

Name: Michael Frank

Title President

Recorded in Official Records, Madera County
REBECCA MARTINEZ

Madera County Recorder
Public

Doc#:

2009034666

10/09/2009 12:18 PM

Titles: 1	Pages: 5
Fees	20.00
Taxes	0.00
<u>Other</u>	0.00
PAID	\$20.00

RECORDING REQUESTED BY

After Recording Return To: Faegre & Benson LLP Attn: Kristin A. Jameson 2200 Wells Fargo Center 90 South Seventh Street Minneapolis, MN 55402 RECEIVED
JAN 2 3 2020

DEPARTMENT OF PUBLIC WORKS
AND PLANNING
DEVELOPMENT SERVICES DIVISION

Prepared By: Peter C. Schaub; Reference: PS #70310

Faegre & Benson LLP, 3200 Wells Fargo Center, 1700 Lincoln Street, Denver, CO 80203-4532

CERTIFICATE OF MERGER

Delaware

PAGE 1

The First State

I, JEFFREY W. BULLOCK, SECRETARY OF STATE OF THE STATE OF DELAWARE, DO HEREBY CERTIFY THE ATTACHED IS A TRUE AND CORRECT COPY OF THE CERTIFICATE OF MERGER, WHICH MERGES:

"CROP PRODUCTION SERVICES, INC.", A DELAWARE CORPORATION,
"WESTERN FARM SERVICE, INC.", A DELAWARE CORPORATION,

WITH AND INTO "UAP DISTRIBUTION, INC." UNDER THE NAME OF "CROP PRODUCTION SERVICES, INC.", A CORPORATION ORGANIZED AND EXISTING UNDER THE LAWS OF THE STATE OF DELAWARE, AS RECEIVED AND FILED IN THIS OFFICE THE TWENTY-NINTH DAY OF DECEMBER, A.D. 2008, AT 6:55 O'CLOCK P.M.

AND I DO HEREBY FURTHER CERTIFY THAT THE EFFECTIVE DATE OF THE AFORESAID CERTIFICATE OF MERGER IS THE FIRST DAY OF JANUARY, A.D. 2009, AT 2:05 O'CLOCK A.M.

3678416 8100M

090887219

You may verify this certificate online at corp.delaware.gov/authver.shtml

Jeffrey W. Bullock, Secretary of State

AUTHENTICATION: 7549931

DATE: 09-25-09

State of Delaware Secretary of State Division of Corporations Delivered 06:55 PM 12/29/2008 FILED 06:55 PM 12/29/2008 SRV 081235623 - 3678416 FILE

STATE OF DELAWARE CERTIFICATE OF MERGER

WESTERN FARM SERVICE, INC.
a Delaware corporation
and
CROP PRODUCTION SERVICES, INC.
a Delaware corporation
with and into
UAP DISTRIBUTION, INC.
a Delaware corporation

Pursuant to Section 251 of the Delaware General Corporation Law (the "DGCL"), UAP Distribution, Inc., a Delaware corporation (the "Corporation"), hereby certifies the following information relating to the merger of Western Farm Service, Inc., a Delaware corporation ("WFS") and Crop Production Services, Inc., a Delaware corporation ("CPS"), with and into the Corporation (the "Merger"):

FIRST: The names of the constituent corporations in the Merger (the "Constituent Corporations") and their states of incorporation are as follows:

Name State

Western Farm Service, Inc. Delaware

Crop Production Services, Inc. Delaware

UAP Distribution, Inc. Delaware

SECOND: The Agreement and Plan of Merger, dated as of December 19, 2008 (the "Merger Agreement"), between the Corporation, WFS and CPS, setting forth the terms and conditions of the Merger, has been approved, adopted, certified, executed and acknowledged by each of the Constituent Corporations in accordance with the provisions of Section 251 of the DGCL.

THIRD: The name of the surviving corporation in the Merger is UAP Distribution, Inc.

FOURTH: The Certificate of Incorporation of the Corporation shall be amended so that the paragraph setting forth the name of the corporation shall read as follows:

The name of the corporation shall be Crop Production Services, Inc.

FIFTH: The executed Merger Agreement is on file at the office of the surviving corporation located at 7251 West 4th Street, Greeley, Colorado 80634.

SEXTH: A copy of the Merger Agreement will be furnished by the surviving corporation, on request and without cost, to any stockholder of either of the Constituent Corporations.

SEVENTH: This Certificate of Merger, and the Merger provided for herein, shall become effective at 2:05 a.m., Bastern time on January 1, 2009.

[Remainder of page left blank; signature page follows.]

IN WITNESS WHEREOF, the surviving corporation has caused this Certificate of Merger to be executed by an anthorized officer as of this 13th day of December, 2008.

UAP DISTRIBUTION, INC.

Name: Richard L. Gearheard


Title: President & Chief Executive Officer

RECORDING REQUESTED BY WHEN RECORDED MAIL TO:

WESTERN FARM SERVICE, INC. 3075 CITRUS CIRCLE, SUITE 195 WALNUT CREEK, CA 94598

MAIL TAX STATEMENTS TO:

WESTERN FARM SERVICE, INC. 3705 W. BEECHWOOD AVE. P. O. BOX 1168 FRESNO, CA 93715



THE UNDERSIGNED DECLARES
DOCUMENTARY TRANSFER TAX - NONE MERGER OF COMPANIES ONLY

QUITCLAIM DEED

THIS DEED dated December 19, 1988, by WESTERN FARM SERVICE, INC., a Delaware corporation, who obtained title as MELVILLE E. WILLSON COMPANY, a California corporation, hereby grants to WESTERN FARM SERVICE, INC., a Delaware corporation, with offices at 3075 Citrus Circle, Suite 195, Walnut Creek, CA 94598 the following described premises located in the County of Madera, State of California:

A parcel of land all in Section 34, Township 11 south, Range 17 east, M.D.B.&M., bounded and described as follows:
Beginning at a point on the north line of the said Section 34, which bears south 88° 48' west 91.5 feet from the northeast corner of the said Section 34, thence following the said north line of the said Section 34, south 88° 48' west 822.1 feet, thence south 1° 12' east 538 feet, more or less, to the northwesterly right-of-way line of the Southern Pacific Railroad's Winery Spur, thence following said right-of-way line north 55° 12' east 820 feet, and north 57° 36' east 162.6 feet to the point of beginning.

MELVILLE E. WILLSON COMPANY, a California corporation, being formerly merged with and into Western Farm Service, Inc., a Delaware corporation, the surviving corporation, as per the attached document.

EXECUTED as of the date first herein specified.

WESTERN FARM SERVICE, INC.

(Formerly-Melville E. Willson Goupany)

President

Acciet Gernatar

BOOK 2098 PAGE 472



OPERATIONAL STATEMENT for Nutrien AG Solutions, Five Point, CA

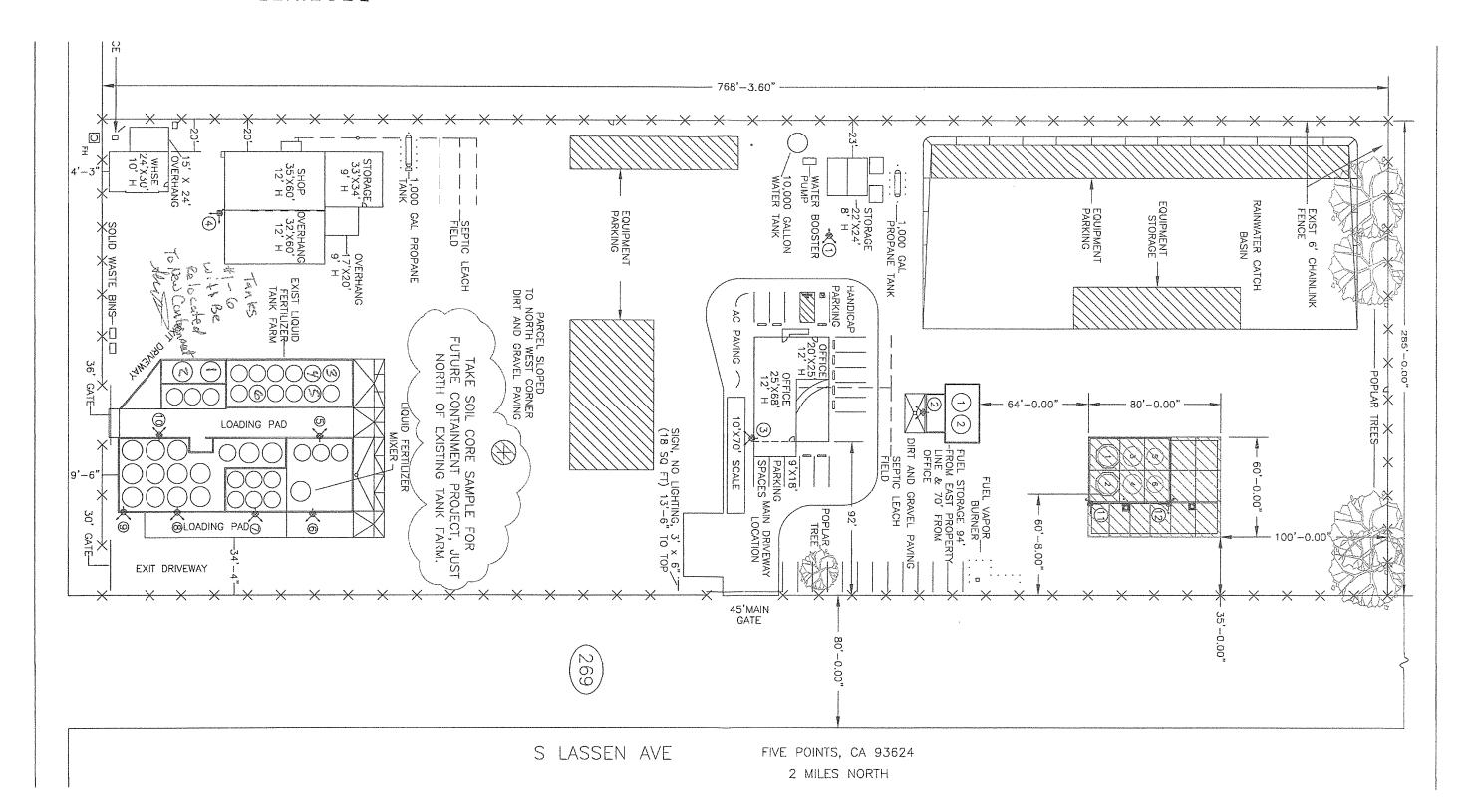
DEPARTMENT OF PUBLIC WORKS AND PLANNING DEVELOPMENT SERVICES DIVISION

August 26, 2019

- Retail Fertilizer and Pesticide Applicator increase liquid fertilizer and pesticide storage.
- 2. Operational time: Monday thru Friday 7:00 AM to 5:00 PM.
- 3. Average 10 customer per day.
- Number of employees: current: 27, future: no change, average 40-50 hours/ week, no caretaker on site.
- 5. Thirty delivery trucks, making deliveries throughout the day.
- 6. Access to the site: Public road, Lassen AVE.
- Twenty-five parking spaces for employees and customer. The parking spaces are asphalt and gravel/dirt.
- 8. All goods are delivered to the customer. Some products are blended on site and others are manufactured at other locations.
- 9. Fertilizer and Pesticide storage tanks, liquid fertilizer blender and liquid tankers for delivery.
- 10. Fertilizer and Pesticide are storage in tanks constructed of steel, stainless steel, Polyethene and fiberglass. Two-hundred-and-fifty-gallon tote tanks are used for the delivery of small quantities.
- 11. The use causes no noise, glare, dust or odor.
- 12. The only solid waste produced is cardboard and garbage generated by the office and shop operation. The solid waste is collected in the solid waste bins and removed by the contracted solid waste collection service.
- 13. Approximately 20,000 gallons of water is used per day for liquid fertilizer blending and equipment wash down.
- 14. There will be no proposed changes in advertising. An existing 3' x 6' sign is located on the East edge of the parcel next to the main entrance gate.

- 15. Existing buildings will remain and a new concrete containment structure for the storage of liquid fertilizers and pesticides will be constructed. The containment structure will not be covered.
- 16. The new containment structure will be used to store liquid fertilizer and pesticides that are presently stored in the existing tank farm.
- 17. Outdoor lighting will be used for normal operations of the new containment structure during winter hours and evening for safety and security purposes.
- 18. Existing landscaping and a 6' chain link fence will remain.

RECEIVED



J.O. Site. Preparation
Based on Geotechnical Report by BSK ASSOCIATES, Date 12/27/18, Project Number G18-318-10F

- It is recommended that the concette drive and planned adjacent to the containment shouldne be some recovered to at least 12 increa being presentation and appears the property of the proposed of the proposed and property of the proposed and property of the proposed and property being contained to the proposed and property being contained to the depth required to remove All and bottom of the proposed and property being contained and property of the property of
- to a membra of sel percent reserve component para to its passenses.

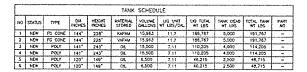
 1.3. It is recommend that sets once he below by the controctes to ensure that the horizontal and varied attent of the over-recoverion and composition conform that the control of the Canada control of the C
- 1.5 Find grading shot product a pod reary o alob on grade which is amoubt, planes of COUNDAT STOCK WILL from ord relations to criticily 6th the final-ed pod (leftor the aggregate base is constructed to critical states of the construction of the country of the c
- 1.6 The containment structure and concrete drive area should be underlain by a minimum of 6 inches of Cottons Close 2 aggregate base. The aggregate base should be composed to a any density of ct least 95 percent of the maximum by density as determined by ASTM Test Mathad 07257.

2.0 Engineered Fill A.U. Engineer.Co. J. Fill.
2.1. Sity send, Expression index (E) < 20, w3 as suitable for use as fill moterial below. The recommended appreptie betw to support the structural bada, provided they are free of registed. New York in Jeruser by seekly), mote, devotin, and suitable provided they are suitable provided they are suitable provided to the provided they are suitable provided they are suitable provided to 50% reviews comparation. The existing applied provided moteration of suitable for use as supplement 30.8 a solar other than these considered in this report on encountered, DSA Associates should be notified to provide other resourcementations.</p>

2.3 imported 19 and, if required for the project, should be non-complex, non-early product in nature and contain except fire project material (baddet) to add a cutting. Tend? facility trenches with the following acceptance critical recommendations:

Percent Possing J-In-D Slaves
Percent Possing 10. 4 20rd
Percent Possing 10. 4 20rd
Percent Possing 10. 4 20rd
Possing 10. 5 20

2.4 Indian and Imported professed fit was should be blood in lones lift, appointment). If order both or lies, individue-conditioned to alloying convenient minimal contents, and corrected to a try, durpity of at least 65 percent of the maximum content, and corrected to a try, durpity of at least 65 percent of the income professed to the second to the proposed contrate parameter and professed to the proposed contrate parameter and professed to the proposed of the proposed professed professe



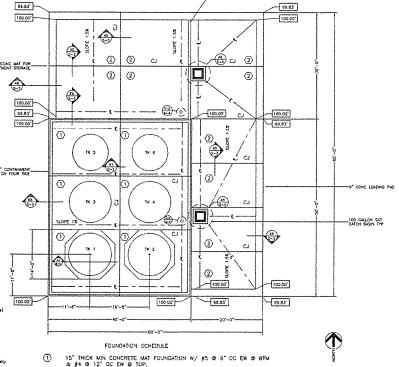


	TABLE 1 - SOILS		
	DESCRIPTION OF VERIFICATION AND INSPECTION WORK	INSPECTIO	N FREQUENCY
3.	VERIFY MATERIALS BELOW FOOTINGS ARE ADEDUATE TO ADMEYE THE DESIGN BEARING CAPACITY.	-	PERIODIC
2.	VERFY EXCAVATIONS ARE EXTENDED TO PROPER DEPTH AND HAVE REACHED PROPER MATERIAL.	-	PERIODIC
3.	PERFORM CLASSIFICATION AND TESTING OF CONTROLLED FILL MATERIALS.	-	PERIODIC
4.	VERIFY USE OF PROPER MATERIALS, DENSITIES AND LIFT THOCKESS DURING PLACEMENT AND COMPACTION OF CONTROLLED FILE.	-	CONTINUOUS
5.	PRIOR TO PLACEMENT OF CONTROLLED FILL, OBSERVE SUBGRADE AND VERFY THAT THE STE HAS BEEN PREPARED PROPERLY.	-	PERIODIC

	TABLE 2 - CONCRETE		
	DESCRIPTION OF VERRICATION AND INSPECTION WORK	INSPECTION FREQUENCY	REFERENCE STANDARD
1.	INSPECTION OF REINFORCING STEEL AND PLACEMENT.	PERXIDIC	ACT 316: CH 20, 55.2, 55.3, 56.61- 26.6.3
2.	INSPECT BOLTS TO BE INSTALLED IN CONCRETE PRIOR TO AND ELEMENT OF CONCRETE.	PERICEIC	ACI 318: CH 17.8.2
3.	VERFTONG USE OF APPROVED DESIGN MIX.	PERIODIC	ACI 318: CH 19, 26.4.3 26.4.4
4.	PROR TO CONCRETE PLACEMENT, FABRICATE SPECIMENTS FOR STREAM ITS, PERFORM SLUAP AND AIR CONTENT TESTS. AND ETITEMENT THE AIR TEMPERATURE OF THE CONCRETE.	CONTINUOUS	ASTN G 172 ASTM C31, ACI 318: CH 26.4,26.12
5.	INSPECTION OF CONCRETE PLACEMENT FOR PROPER APPLICATION TECHNIQUES.	CONTINUOUS	ACI 318: CH 26.5.3- 26.5.5

BASIS OF DESIGN: CBC 2016 OR PER LOCAL JURISDICTION AND AMENDMENTS

B. DEAD LOADWEIGHT OF TANKS

E. SERMIC LIAG.

(1) RESC CATEGORY = 1 (CBC TARLE 1604.5)
= 1.175
= 1 = 0.390
= 50 = 0.50
= 1 = 0.00

(3) STC LASS = 0

(4) BACIC SESSIAL-FORCE RESISTING SYSTEM FLAT BUTTON TANKET

RECEIVED COUNTY OF FRESHO

JAN 2 3 2020

S & R SPECIALTY EQUIPMENT CO INC P.O. BDX 505 - B30 JEPSEN AVE CORCORAN, CA 93212 (559) 992-4191 FAX (559) 992-8341

NUTRIEN AG SOLUTIONS, FIVE POINTS, CA CONTAINMENT STRUCTURE AND TANK FOUNDATION



Oxeigned	Project NO 1602
1.0.	1/8" = 1'-0"
Checked	Drawing NO
Reviewed	S-1
Uqte Z/14/19	

COORDINATE FINISHED ELEV AND STRUCTURE LOCATION WITH OWNER BEFORE CONSTRUCTION.

CONTROL JOINT - SEE AT & A5/S-3

2. SEE DWG 5-4 FOR TANK PEDESTAL LOCATION AND ELEV.

9" THICK CONCRETE MAT FOUNDATION W/ #4 @ 12" OC EW CTR'D IN MAT.

DEPARTMENT OF PUBLIC WORKS AND PLANNING DEVELOPMENT SERVICES DIVISION















