

# County of Fresno

DEPARTMENT OF PUBLIC WORKS AND PLANNING STEVEN E. WHITE, DIRECTOR

## Planning Commission Staff Report Consent Agenda Item No. 1 May 19, 2022

| SUBJECT:       | Vesting Tentative Tract Map No. 5393 - Time Extension  |  |
|----------------|--|--|
|                | Grant a one-year discretionary time extension to exercise Vesting<br>Tentative Tract Map No. 5393, which authorizes a Planned Unit<br>Development consisting of 275 single-family residential lots, two<br>commercial lots, two undesignated lots, and other out lots on<br>approximately 224-acres in the R-1-B(c) (Single-Family Residential,<br>12,500 square-foot minimum parcel size, Conditional), R-1(c)<br>(Single-Family Residential, 6,000 square-foot minimum parcel size,<br>Conditional), R-2(c) (Low Density Multiple-Family Residential,<br>6,600 square-foot minimum parcel size), C-M(c) (Commercial and<br>Light Manufacturing), C-1(c) (Neighborhood Shopping Center), and<br>R-E(c) (Recreational District, 2.0-acre minimum parcel size) Zone<br>Districts. |  |
| LOCATION:      | The subject property is located within the Millerton New Town<br>Specific Plan, south of Millerton Road between the Brighton Crest<br>Subdivision and the Friant Kern Canal, approximately 2.5 miles<br>east of the unincorporated community of Friant (APN: 300-542-23,<br>26, and 35) (Sup. Dist. 5).  |  |
| OWNER:         | Assemi Group   |  |
| APPLICANT:     | Jeffrey T. Roberts   |  |
| STAFF CONTACT: | Marissa Parker, Planner<br>(559) 600-9669  |  |
|                | David Randall, Senior Planner<br>(559) 600-4052  |  |

#### **RECOMMENDATION:**

- Approve the second one-year time extension for Vesting Tentative Tract Map No. 5393; and
- Direct the Secretary to prepare a Resolution documenting the Commission's action.

#### EXHIBITS:

- 1. Location Map
- 2. Land Use Map
- 3. Zoning Map
- 4. Tentative Tract Map No. 5393
- 5. Planning Commission Resolution dated May 8, 2008 (Complete Staff Report available at the following link: <u>www.co.fresno.ca.us/PlanningCommission</u>
- 6. Time Extension Request Letter

#### **ENVIRONMENTAL DETERMINATION:**

The subject property is located within the boundaries of the Millerton New Town Specific Plan. An Environmental Impact Report (EIR) and Mitigation Measures & Monitoring Program Matrix was certified as having been prepared and considered by the decision-making body in accordance with the California Environmental Quality Act (CEQA) when the Specific Plan was adopted in 1984. Several additional environmental studies have been prepared in the interim.

An Environmental Assessment (Initial Study No. 5310) was prepared for Vesting Tentative Tract Map No. 5393 under the provisions of CEQA, resulting in the determination that the previously certified EIR and Addendum for the Millerton New Town Specific Plan remain adequate for the project. Section 15162(b) of the CEQA Guidelines states that once an EIR and/or Mitigated Negative Declaration has been certified for a project, no subsequent EIR or Mitigated Negative Declaration shall be prepared unless: 1) substantial changes are proposed to the project; 2) substantial changes occur with respect to the circumstances under which the project is undertaken; or 3) new information of substantial importance is presented which was not known and could not have been known at the time the previous Mitigated Negative Declaration was adopted.

Staff has not received any comments or information that the circumstances noted in the above Conditions are present. Therefore, it has been determined that no further CEQA documentation is required for the subject proposal.

#### PUBLIC NOTICE:

Notices were sent to 11 property owners within 1320 feet of the subject property, exceeding the minimum notification requirements prescribed by the California Government Code and County Zoning Ordinance.

#### **PROCEDURAL CONSIDERATIONS:**

The State Subdivision Map Act provides that prior to the expiration of a Tentative Map, a subdivider is entitled to file a "Final Map" for recording with the County if it conforms to the approved Tentative Map and certain mandatory requirements. Except for special circumstances specified in the Map Act, a Tentative Map expires two years after its approval unless extensions

are granted by the local agency. Such extensions may not exceed a total of six years. Under the terms of the Fresno County Subdivision Ordinance, time extensions may be granted by the Planning Commission upon application by the subdivider prior to the expiration date. Starting in 2008, the State of California passed five separate Bills to give subdividers time extensions for Tentative Maps that met certain criteria.

These Bills are:

- 1) Senate Bill (SB) 1185 approved 2008, Map Act Section 66452.21, granted an automatic one-year time extension.
- 2) Assembly Bill (AB) 333 approved 2009, Map Act Section 66452.22, granted an automatic two-year time extension.
- 3) Assembly Bill (AB) 208 approved 2011, Map Act Section 66452.23, granted an automatic two-year time extension.
- 4) Assembly Bill (AB) 116 approved 2013, Map Act Section 66452.24, granted an automatic two-year time extension.
- 5) Assembly Bill (AB) 1303 approved 2015, Map Act Section 66452.25, granted an automatic two-year time extension.
- 6) Assembly Bill (AB) 2973 approved 2018, Map Act Section 66452.26, granted a discretionary two-year time extension provided the project meets the requirements related to project approval date and time extension filing date according to Section 66452.25 of the Subdivision Map Act.

Granting an extension of a Tentative Map is discretionary, although the Planning Commission's discretion is limited to questions of time. The Commission cannot condition the grant of extension unless the Applicant agrees to such additional conditions. If the Applicant does not agree to such additional conditions, the Commission may deny the extension if it finds, based on the evidence, that the project will be injurious to public health, safety, or general welfare if the additional conditions are not imposed.

#### **BACKGROUND INFORMATION:**

On May 8, 2008, the Planning Commission approved Vesting Tentative Tract Map No. 5393, Classified Conditional Use Permit No. 3113 and Site Plan Review No. 7654, authorizing the development of an approximately 224-acre Planned Unit Development consisting of 275 single-family residential lots.

Prior to staff's determination that the Tentative Map would expire on May 8, 2010, a series of legislative time extension were passed, approving automatic time extensions for Tentative Map 5393, resulting in a new expiration date of May 8, 2019. Subsequently, a two-year time extension was approved by the Board of Supervisors in accordance with Section 66452.26 of the Subdivision Map Act (AB 2973), on September 10, 2019. The current request is to allow a one-year discretionary time extension. The Applicant filed the subject request on April 1, 2022

| Action                          | Approval<br>Date | Usable<br>Life | Expiration<br>Date |
|---------------------------------|------------------|----------------|--------------------|
| Tentative Map Approved          | 5/8/2008         | 2              | 5/8/2010           |
| AB 1185 (effective 2008)        | Auto             | +1             | 5/8/2011           |
| AB 333 (effective 2009)         | Auto             | +2             | 5/8/2013           |
| AB 208 (effective 2011)         | Auto             | +2             | 5/8/2015           |
| AB 116 (effective 2013)         | Auto             | +2             | 5/8/2017           |
| AB 1303 (effective 2015)        | Auto             | +2             | 5/8/2019           |
| 1st PC Time Extension           | 3/29/2018        | +1             | 5/8/2020           |
| AB 2973 (required Board action) | 8/6/2019         | +2             | 5/8/2021           |

#### ANALYSIS/DISCUSSION:

Tentative Tract Map No. 5393 was originally approved on May 8, 2008, concurrently with Classified Conditional Use Permit (CUP) No. 3113, based on a determination that the required CUP findings could be made. Attached (EXHIBIT 5) is a copy of the original Subdivision Review Committee Report and Staff Report with Planning Commission Resolution and Board of Supervisors Report. According to the Applicant, the subject request is necessary to allow additional time to complete a new comprehensive Infrastructure Plan and Phased Development Plan for the project.

The current time extension request was routed to the same agencies that reviewed the original project and previous time extension. None of those agencies identified any change in circumstances or the need for additional conditions and did not express any concerns with the proposed extension of time.

#### **PUBLIC COMMENT:**

None

#### CONCLUSION:

Staff believes the second one-year time extension for Vesting Tentative Tract Map No. 5393 should be approved, based on the factors cited in the analysis above. Approval of this time extension will extend the expiration date to May 8, 2023.

#### PLANNING COMMISSION MOTIONS:

#### **Recommended Motion** (Approval Action)

- Move to approve the second one-year time extension for Vesting Tentative Tract Map No. 5393; and
- Direct the Secretary to prepare a Resolution documenting the Commission's action.

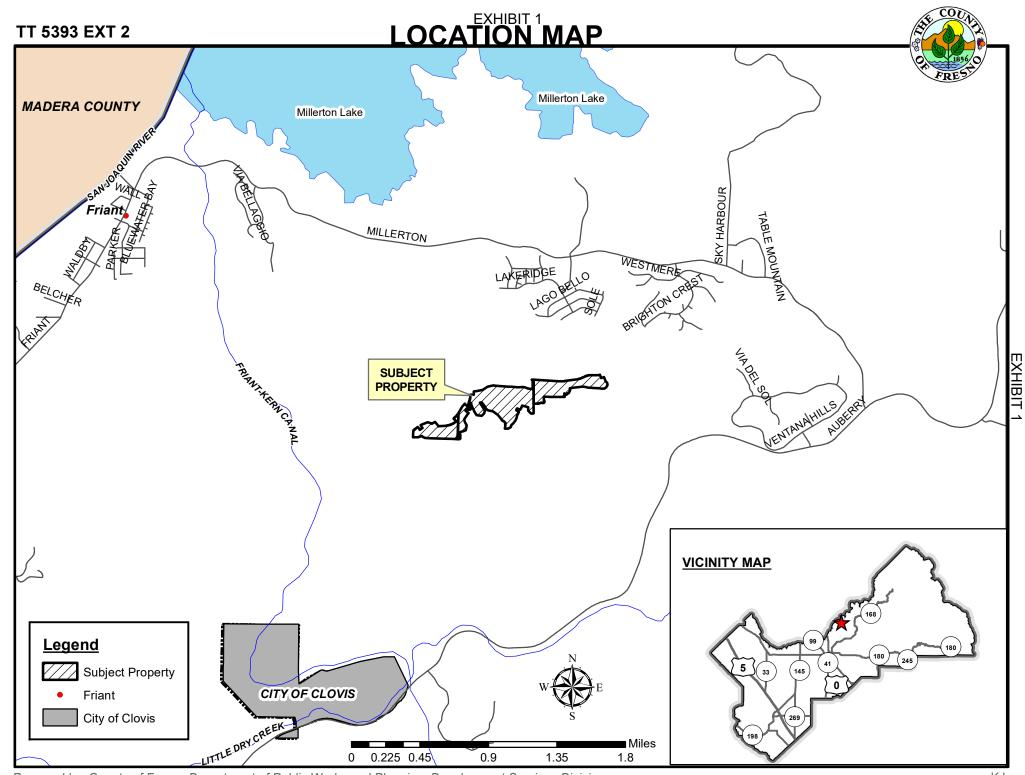
#### Alternative Motion (Denial Action)

• Move to deny the second one-year time extension request for Vesting Tentative Tract Map No. 5393 (state reasons how approval of the time extension request would pose a health and safety issue to the residents of the subdivision or the immediate community, or both; or state

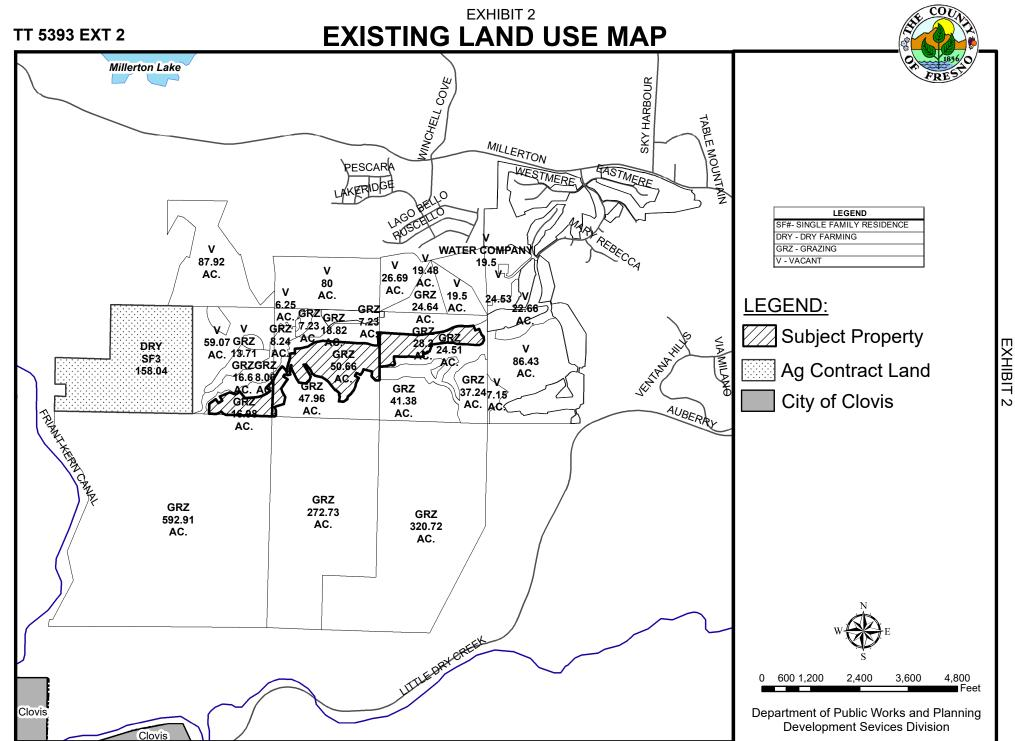
how denial of the time extension request is required to comply with State or Federal law); and

• Direct the Secretary to prepare a Resolution documenting the Commission's action.

MP:jp G:\4360Devs&PIn\PROJSEC\PROJDOCS\TT\5300-5399\5393\EXT 2\SR\TT 5393 EXT 2 - SR.docx

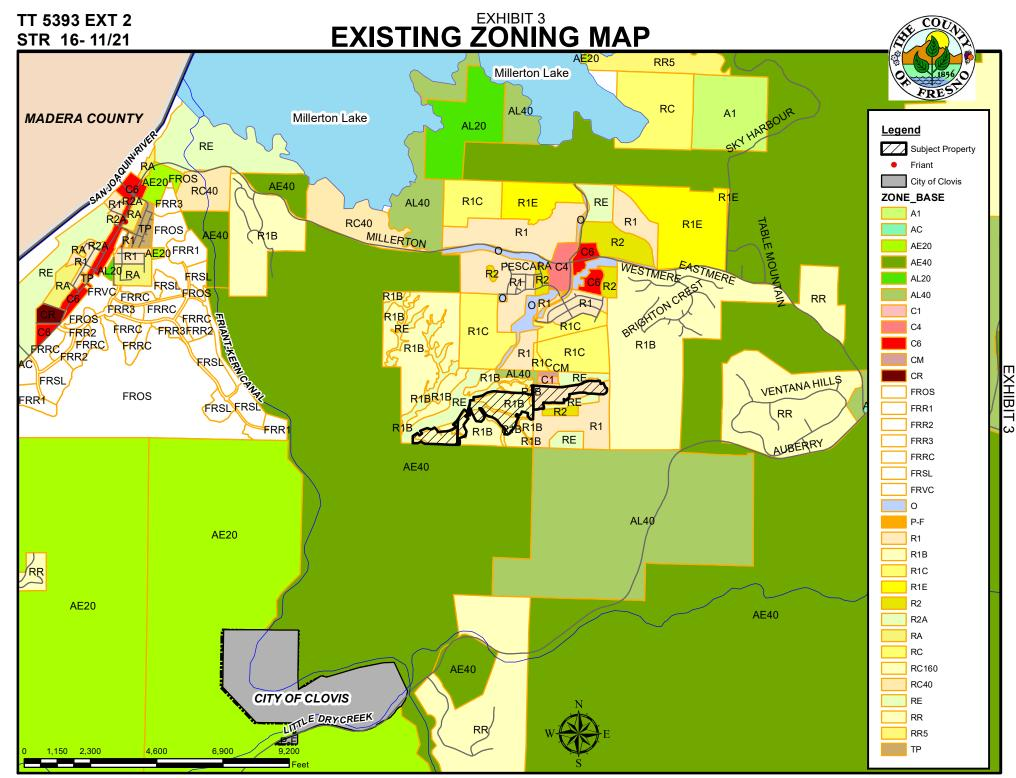


Prepared by: County of Fresno Department of Public Works and Planning, Development Services Division



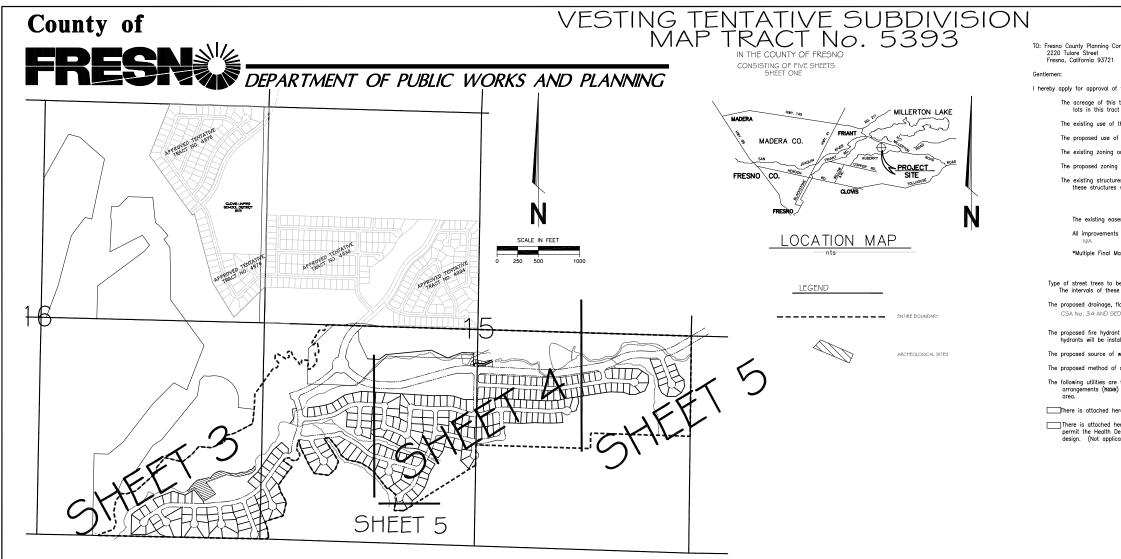
Prepared by: County of Fresno Department of Public Works and Planning, Development Services Division

KJ



Prepared by: County of Fresno Department of Public Works and Planning, Development Services Division

## **EXHIBIT 4**



#### LEGAL DESCRIPTION

Person descent for the section for the sectin for the section for the section for the section

#### OGETHER WITH

TOUCTLEW WIT: Perclama of Section 15 and Section 15 and Section 15 and section 15 there with the 30 and y of Freens. State of Callfornia, being more particularly described as follows: Beging at the southeast corner of the south 40° Of 50° Kest, a distance of 132.07 feet; thence North 55° 37° 22° East, a distance of 132.09 feet; thence South 39° 15° 24° East, a distance of 132.00 feet; thence South 39° 15° 24° East, a distance of 132.07 feet; thence South 39° 15° 24° East, a distance of 132.07 feet; thence South 30° 15° 44° East, a distance of 132.07 feet; thence South 30° 15° 44° East, a distance of 132.07 feet; thence South 30° 15° 44° East, a distance of 132.07 feet; thence South 30° 15° 44° East, a distance of 132.07 feet; thence South 42° 05° East, a distance of 10° East, a distance of 132.07 feet; thence South 42° 05° East, a distance of 10° East, a d TOGETHER WITH:

That portion of the Southeast quarter of Section 15, Township 11 South, Range 21 East, Mount Diable Base and Maridian, Freeno County, according to the United States Government Plat, described as follows: Beginning at the Nothwest corner of the Southeast quarter of said Section 15, there (States Covernment Plat, described as follows: to a point on the West line of the Southeast quarter of said Section 15; therea (States) and Maridian, Freeno County, according to the United States Government Plat, described as follows: to a point on the West line of the Southeast quarter of said Section 15; therea (States) and Maridian, Freeno North 88' 33' 36" West a distance of 1,329.13 ft to a point on the West line of the Southeast quarter of said Section 15; therea (States) and Maridian and Maridian as a distance of 1,329.13 ft to a point on the West line of the Southeast quarter of said Section 15; therea (States) and Maridian as a distance of 1,329.13 ft to a point on the West line of the Southeast quarter of said Section 15; a distance of 1,329.87 feet to the Point of Beginning. TOGETHER WITH:

That portion of the Southeast quarter of Section 15, Township 11 South, Range 21 East, Mount Diablo Base and Meridian, Freson County, according to the United States Government Plat, described as follows: Beginning at the Northeast corner of the Southeast quarter of said Section 15; thence South 0017 36" West; adjustance of 1,215.24 feet; thence North 88'37 31" West a distance of 1,404.01 feet; thence North 00'26' 07" East a distance of 1,213.40 feet to a point on the North line of the Southeast quarter of said Section 15; thence South 88'37" 54" East; along said North line of the Southeast quarter of Section 10, a distance of 1,409.7 feet to the Southeast quarter of said Section 15; thence South 88'37" 54" East; along said

, the record owner of) shown on the Tentative Ma examined the map and co Commission for considerat



| SUBDIVIDER'S STATEMENT  |                                    |                   |                 |
|---|------------------------------------|-------------------|-----------------|
|   | Tract No.                          | 5393              |                 |
| mmission  | Date                               | 2/20/0            | <u> </u>        |
| mmaarUff  |                                    |                   |                 |
|   |                                    |                   |                 |
| the other of Testallies Testal Man  |                                    |                   |                 |
| the attached Tentative Tract Map.   | 279 TOTAL (<br>RESIDENTIAL         | 275 SINGLE F      | AMILY           |
| tract is223.96± There will<br>; with a minimum lot size of                | 6,946                              | square            | feet.           |
| this property isIDLE  |                                    |                   |                 |
| this property is  | AL.                                |                   |                 |
| on this property isAL-40, R-1   | -B, RE, CM, CI, R-                 | -2 AND R-1        |                 |
|   | 3, RE, CM, C1, R-2                 |                   |                 |
|   |                                    |                   | TIES            |
| will REMAIN AS IS IN OUTLOTS  | F \$ G.                            |                   |                 |
|   |                                    |                   |                 |
| ements on this property include   | AS SHOWN                           |                   |                 |
| will conform to County Standards with                                     | the following except               | tions:            |                 |
| ne will be recorded from this Task "                                      | Map                                |                   |                 |
| aps will be recorded from this Tentative                                  | мар.                               |                   |                 |
|   |                                    |                   |                 |
| e planted areAS PER OPERA<br>e trees will bePER COUNTY R                  | TIONAL STATEMENT<br>EQUIREMENTS    | fee               | et.             |
| ood control measures and method of st                                     |                                    | is:               |                 |
| DIMENTATION BASIN   |                                    |                   |                 |
| t and water flow will conform to County<br>Illed at intervals of          | Standards. Fire                    |                   |                 |
| illed at intervals of   | OUNTY REQUIREME                    | NTS               | feet.           |
| water supply isCSA No. 34   |                                    |                   |                 |
| sewage disposal isCSA No.   | 34                                 |                   |                 |
| to be provided ELECTRICAL<br>(have not) been made with utility comp       | CATV, PROPANE                      | and telephoi      | NE              |
| (nave not) been made with durity comp                                     | Junies serving this                |                   |                 |
| reto a copy of the restrictive convenents                                 | s to be recorded.                  |                   |                 |
| ereto sufficient Log of Borings and Perco                                 | plation tests to                   |                   |                 |
| epartment to make a determination rega<br>able when sewers are proposed). | rdıng lot size and                 |                   |                 |
|   |                                    |                   |                 |
|   | 0                                  |                   |                 |
| Signature of Agent  | Signature of Eng                   |                   | 1APD            |
| Name A. BEN EWELL, JR.  | Name PROVOS                        |                   | INNU            |
| THE CLARKSFIELD COMPANY, INC  |                                    | RING GROUP        |                 |
| Address 4 <u>66 W. FALLBROOK , # 10</u> 1                                 |                                    |                   |                 |
| City <u>FRESNO Phone</u> <u>437-1990</u>                                  | City FRESNO P                      | hone <u>449-2</u> | 2700            |
|   |                                    |                   |                 |
| OWNER'S CERTIFICATE   |                                    |                   |                 |
|   |                                    |                   |                 |
| ) (have an option or contract to purcha                                   | , hereby certi<br>se) the property | ify that I        |                 |
| lap of Tract No.<br>onsent to its submission to the Fresno                | County Planning                    | that I have       |                 |
| tion.   |                                    |                   |                 |
|   |                                    |                   |                 |
|   | Signature                          |                   |                 |
|   | Name                               |                   |                 |
|   | Address                            |                   | —               |
|   | City                               | Phone             | —               |
|   |                                    |                   |                 |
|   |                                    |                   |                 |
|   |                                    |                   |                 |
|   |                                    |                   |                 |
| THE CLARKSFIELD   | COMPANY.                           | INC.              | SCALE           |
|   | ,                                  |                   | 1"=400'         |
| IN THE COUNTY   |                                    |                   | DRAWN BY<br>GFL |
| FRESNO COUNTY   |                                    |                   | REVISED         |
| THE MASTERS COLLECTIC<br>VESTING  |                                    | TON LAKE          | NE VIJEU        |
| TENTATIVE TRACT   |                                    | 5393              |                 |
| DESIGN ENGINEER_DAVID MCGLASSON   | MAI 110.                           |                   | SHEET           |
| DATE 4/28/2008 L.S. LICENSE NO.   | 6968                               |                   |                 |
| Date Revised  |                                    |                   |                 |
| Approval  |                                    |                   | 5 SHEETS        |
|   |                                    |                   |                 |

# Π EXHIBIT 4



# Inter Office Memo

- DATE: May 8, 2008
- TO: Board of Supervisors
- FROM: Planning Commission

SUBJECT: RESOLUTION NO. 12104 - INITIAL STUDY APPLICATION NO. 5310, VESTING TENTATIVE TRACT MAP APPLICATION NO. 5393, CLASSIFIED CONDITIONAL USE PERMIT APPLICATION NO. 3113 AND SITE PLAN REVIEW APPLICATION NO. 7654

- APPLICANT: The Clarksfield Company, Inc. OWNER: The Clarksfield Company, Inc.
- REQUEST: Allow a planned unit development consisting of 275 single-family residential lots, two commercial lots, two lots for future use, and other outlots on approximately 224acres in the R-1-B(c) (Single-Family Residential, 12,500 square-foot minimum parcel size, Conditional), R-1(c) (Single-Family Residential, 6,000 square-foot minimum parcel size, Conditional), R-2(c) (Low Density Multiple Family Residential, 6,600 square-foot minimum parcel size), C-M(c) (Commercial and Light Manufacturing), C-1(c) (Neighborhood Shopping Center), R-E(c) (Recreational District, 2-acre minimum parcel size) Districts.
- LOCATION: The subject property is located within the Millerton New Town Specific Plan, south of Millerton Road between the Brighton Crest Subdivision and the Friant-Kern Canal, approximately 2.5 miles east of the unincorporated community of Friant. (SUP. DIST. 5) (APN: 300-540-16, 17, 22, 23, 37, 69, 71, 84, 91, 93, 94, 95, & 96).

### PLANNING COMMISSION ACTION:

At its hearing of May 8, 2008, the Commission considered the Subdivision Review Committee Report and Staff Report and testimony (summarized in Exhibit "A").

A motion was made by Commissioner Gill and seconded by Commissioner Woolf to adopt the Mitigated Negative Declaration prepared for the project; adopt the recommended findings of fact in the Subdivision Review Committee Report and Staff Report; and approve Vesting Tentative Tract Application No. 5393 including approval of the exception requests regarding cul-de-sac length and traffic circle (roundabout) and associated Site Plan Review Application No. 7654; and approve Classified Conditional Use Permit Application No. 3113, subject to the conditions listed in Exhibit "B".

This motion passed on the following vote:

- VOTING: Yes: Commissioners Gill, Woolf, Abrahamian, Goodman, Milligan, Niswander, Yancey, Yates
  - No: None

Absent: Commissioner Acree

Abstain: None

ALAN WEAVER, DIRECTOR Department of Public Works and Planning Secretary-Fresho County Planning Commission

By: 🕅

Bernard Jimenez, Manager Development Services Division

BJ:jm G:\4360Devs&PIn\PROJSEC\PROJDOCS\TT\5393\Reso.doc

- NOTES: 1. The Planning Commission action is final unless appealed to the Board of Supervisors within 15 days of the Commission's action.
  - 2. The approval of the Tentative Tract Map will expire two years from the date of approval unless a final map is recorded in accordance with the Fresno County Subdivision Ordinance. When circumstances beyond the control of the applicant do not permit compliance with this time limit, the Commission may grant a time extension request. Application for such extension must be filed with the Department of Public Works and Planning before the expiration of the Tentative Tract Map.

Attachments

## EXHIBIT "A"

| C               | Initial Study Application No. 5310<br>Tentative Tract Map Application No. 5393<br>lassified Conditional Use Permit Application No. 3113<br>Site Plan Review Application No. 7654  |
|-----------------|---|
| Staff:          | The Fresno County Planning Commission considered the Subdivision Review Committee Report and Staff Report dated May 8, 2008, and heard a summary presentation by staff.   |
| Applicant:      | The applicant's representative concurred with the Subdivision<br>Review Committee Report and Staff Report and the recommended<br>conditions. He described the project and offered the following<br>information to clarify the intended use: |
|                 | <ul> <li>The tract will receive water from Millerton Lake via Place of Use<br/>Contracts.</li> </ul>  |
|                 | <ul> <li>Millerton New Town is allocated 3,000 acre feet annually. The<br/>subject tract will use approximately 500 acre feet annually.</li> </ul>  |
|                 | <ul> <li>County Service Area No. 41 will treat and deliver the domestic water to the proposed tract.</li> </ul>   |
|                 | <ul> <li>Clustering of development is proposed in order to avoid<br/>wetlands, existing creeks, and sloped terrain in the area.</li> </ul>  |
| Others:         | No other individuals presented information in support of or in opposition to the project.   |
| Correspondence: | No letters were presented to the Planning Commission in support of<br>or in opposition to the application.  |

G:\4360Devs&PIn\PROJSEC\PROJDOCS\TT\5393\Reso.doc

#### EXHIBIT "B"

#### Conditions of Approval

Initial Study Application No. 5310 Tentative Tract Map Application No. 5393 Site Plan Review Application No. 7654

#### A. <u>MARINA DRIVE:</u>

- 1. Shall be developed as four-lane divided roadway, in a 106-foot right-ofway, through the commercial area and government center. South of the commercial area and government center, Marina Drive shall be constructed as a two-lane undivided 35 mph design speed public road in an 84-foot right-of-way with provisions for the future addition of two travel lanes when traffic volumes warrant. Development of Marina shall be in accordance with Figure 7 of the Millerton Specific Plan.
- The proposed roundabout shall be developed in accordance with U.S. Department of Transportation Publication No. FHWA-RD-00-067, except that the roundabout shall be surfaced with an impervious surface approved by the Director of the Department of Public Works and Planning.
- 3. The proposed roundabout and its transitions shall be maintained by CSA 34 regardless of the future maintenance entity for Marina Drive.
- 4. Left-turn lanes shall be provided on Marina Drive at all intersections.
- The applicant shall provide a 15-foot wide landscaped setback along both sides of Marina Drive within the boundaries of the proposed subdivision. No structures or advertising signs shall be allowed within the setback, except for temporary real estate or directional signs.
- 6. Thirty-foot by thirty-foot corner cutoffs shall be provided at all intersections.
- A Class III bicycle path (Bike Route) shall be provided having a minimum paved width of five feet along each side of the roadway and signed for no on-street parking.
- 8. An emergency access easement shall be provided from the east end of the road to connect with a public road.

#### B. <u>SAUBRICE AVENUE</u>:

1. Shall be developed as a Collector road in accordance with Figure SP1-8 of the Millerton Specific Plan.

#### C. <u>INTERIOR ROADS</u>:

- 1. Shall be developed in accordance with the Millerton Specific Plan.
- 2. Shall be constructed to a 25 M.P.H. local residential street standard as shown in Figure SP1-8 of the Millerton Specific Plan. The 25 M.P.H. design speed requires the interior roads to have a minimum centerline curve radius of 230 feet.
- 3. Twenty-foot by twenty-foot corner cutoffs shall be provided at all intersections of all interior roads. Adequate sight distance shall be provided at all intersections based upon a 25 M.P.H. design speed for the interior streets.
- 4. Roads shall intersect at approximately 90-degree angles.
- 5. A County Standard B-2 cul-de-sac shall be provided at the end of all culde-sac roads.
- 6. All cul-de-sac roads shall have a maximum length of 500 feet with a fire hydrant at the end of the street.
- 7. All cul-de-sac streets in excess of 300 feet in length require a fire hydrant installed at the end of the street.
- 8. Street and regulatory signs and markings shall be included in the design in accordance with County Standards.
- 9. Engineered plans for the road improvements shall be submitted to the County of Fresno for review and approval. The initial submittal shall include a soils report which shall identify a recommended traffic index, Rvalue, and pavement structural section. If significant cuts and fills are involved, subsequent R-values shall be obtained for sub-grade after completion of earthwork operations.
- 10. Direct access to each lot shall be certified by a licensed civil engineer.

### D. DRAINAGE AND EROSION CONTROL:

1. Provisions shall be made to maintain natural drainage throughout the development in a manner that will not significantly change the existing drainage characteristics of those parcels adjacent to the development.

- 2. Additional runoff generated by the development including full residential build-out of the subdivision shall be retained on-site within drainage ponds or approved pipe storage systems or other facilities acceptable to the Director of the Department of Public Works and Planning. Fresno County shall review and approve the Grading and Drainage Plan for the project.
- 3. A drainage study inclusive of both hydrology specific to the area (rational method will most likely not be appropriate due to excessive topography) and hydraulics will be needed to determine sizes and locations of culverts and/or relocated drainage channels.
- 4. Proposed basins in excess of eighteen inches in depth shall be fenced. Type of fencing shall be chain link or other form that would discourage public access.
- 5. If natural drainage swales are piped or rerouted, easements for the pipelines and/or channels and a maintenance organization to maintain them will be required. Said work will require that the applicant obtain a Stream Bed Alteration Agreement with the State Department of Fish and Game, and/or a Section 404 Permit from the US Army Corps of Engineers.
- 6. Liberal drainage easements and building setbacks shall be provided for all natural watercourses.
- 7. The centerline of all natural watercourses, dimensioned at the lot lines, shall be indicated on an additional map sheet.
- 8. The applicant shall obtain an NPDES permit prior to construction or grading activities. A Notice of Intent [NOI] shall be filed with the Regional Water Quality Control Board. A copy of this Notice shall be provided to the County prior to commencement of any grading activities.
- 9. The applicant shall develop a Storm Water Pollution Prevention Plan (SWPPP) and incorporate the plan into the construction improvement plans. The plan shall be submitted to the County prior to commencement of any grading activities.
- 10. Design of individual building pads with specific areas of grading for each lot shall be provided as part of the drainage improvement plans submitted for this development.

#### E. <u>MAINTENANCE</u>:

1. A Zone of Benefit in County Service Area 34 or other method acceptable to the Director of the Department of Public Works and Planning shall be provided for the maintenance of the new roads.

2. The subdivider will be required to secure the maintenance of the new roads for a period of two years after the acceptance thereof.

#### F. <u>FIRE PROTECTION</u>:

1. The design of the fire protection water system with location and number of fire hydrants together with the size of the water mains shall conform to County Standards and shall be approved by the Director of Public Works and Planning after consideration of the recommendations of the fire district having jurisdiction of the area.

#### G. <u>WATER SERVICE</u>:

- 1. The applicant's engineer shall provide a design for all elements of the system to the County for review and approval.
- 2. All proposed water facilities improvements shall be constructed in accordance with Fresno County Improvement Standards.
- 3. The Community Water System must be completed and accepted by the County prior to the issuance of building permits for residential/commercial construction.

#### H. <u>SEWER SERVICE</u>:

- 1. The applicant's engineer shall provide a design for all elements of the system to the County for review and approval.
- 2. All proposed sewer facilities improvements shall be constructed in accordance with Fresno County Improvement Standards.
- 3. The Community Sewer System must be completed and accepted by the County prior to the issuance of building permits for residential/commercial construction.

#### I. <u>UTILITIES:</u>

- 1. All utilities shall be placed underground in accordance with the provisions of the Subdivision Ordinance. Any existing utilities within this tract not in conformance with these requirements shall be removed or placed underground.
- 2. Any existing utilities within or adjacent to this tract not in conformance with these requirements shall be removed or placed underground.
- 3. A ten-foot wide public utility easement shall be dedicated along all lot boundaries located adjacent to any street located within the tract.

### J. <u>FLOOD WATER</u>:

- 1. A portion of the property is in Flood Zone A, an area determined to be within the 100-year floodplain per FEMA Firm Panel 1035 F. Work within designated flood zones shall conform to provisions established in County Ordinance Code Chapter 15.48, Flood Hazard Areas. The limits of inundation shall be shown on an additional map sheet.
- 2. Site specific grading plans, permits and elevation certificates may be required for individual lots lying within Zone A.
- 3. U.S.G.S. Quad Map "FRIANT" shows existing streams traversing the subject property. The centerline of all streams shall be shown on the map. The Quad map also shows an existing pond which should be shown on the map. Any development near a stream will require clearance including any necessary permits from the State Department of Fish and Game, State Department of Water Resources and the Army Corps of Engineers. These requirements apply for all work around drainage channels, including the proposed culverts shown along the well road.

### K. <u>STREET NAMES</u>:

1. The internal roads within the subdivision shall be named. The subdivider shall obtain approval of names from the Street Names Committee prior to the final map approval.

### L. <u>EMERGENCY ACCESS ROADS</u>:

- 1. Shall be contained within emergency access easements and improved to a standard to provide traversability for emergency equipment as determined by the Director of the Department of Public Works and Planning after consideration of the recommendations of the fire district having jurisdiction of the area. Crash gates shall be provided at the end of the easements.
- M. <u>SOILS</u>:
  - 1. A soils investigation report prepared in accordance with the County's Improvement Standards (Section II-H) shall be required with the submittal of the final map.

### N. <u>OUTLOTS:</u>

- 1. The use of all Outlots shall be designated on the recorded map.
- Ownership of all outlots shall be by CSA 34 for the benefit of all owners, as an undivided interest by all the lot owners, or by other method approved by the Director. No outlot shall be developed, except as allowed

by the Fresno County Zoning Ordinance, nor shall any outlot be divided or be encumbered by a mortgage or other lien as security for a debt without the prior written consent of the Board of Supervisors, and 66-2/3 percent of the owners and mortgages. The County is the intended beneficiary of this provision and shall have the right to enforce this provision by all available remedies, legal and equitable. This condition shall be included in a recorded covenant to run with the land.

#### O. OTHER CONDITIONS:

- 1. All conditions of Classified Conditional Use Permit Application No. 3113 shall be complied with.
- 2. Prior to recordation of the final map, a zone of benefit within County Service Area 34 shall be established for the project.
- 3. Prior to recordation of the final map, an agreement between the developer and the CSA shall be entered in which the developer is responsible for all costs associated with the operation, maintenance, and administration of the CSA until such time as these costs can be met by the CSA through assessments or fees. This agreement shall be recorded.
- 4. Prior to recordation of the final map, all services proposed to be provided by the CSA, the level of each service and the proposed rate of each service shall be identified in a Service Plan prepared by an engineer.
  - NOTE: In order to discourage the overuse of water, a tiered rate structure must be included for review and approval. The tiered rate structure must be significantly tiered to encourage water conservation.
- 5. Prior to recordation of the final map, the tiered rate structures for the use of water for domestic and landscape/irrigation purposes shall be submitted for review and approval. The tiered rate structure for landscape/irrigation water shall be significantly tiered to discourage overuse of landscape/irrigation water and shall also outline when the landscape/irrigation water shall be disconnected and the procedures to be implemented for disconnection and enforcement.
- 6. Prior to recordation of the final map, a preliminary budget shall be completed for the operation and maintenance of the CSA including contingencies and reserves. An estimate of these costs shall be prepared by the developer's engineer and will be subject to review by the County.
- 7. The water and wastewater facilities shall be designed and constructed in accordance with the approved Infrastructure Plans.

- 8. Prior to issuance of any building permit, the wastewater and water facilities shall be completed and accepted by the Resources Division of the Department of Public Works and Planning.
- 9. All rights to groundwater beneath the subdivision shall be dedicated to the County Service Area subject to development by the subdivider or his assignee.
- 10. All mitigation measures listed in the Mitigation Measures and Monitoring Program Matrix for the Millerton Specific Plan EIR (Exhibit 6) that are applicable to the proposed development shall be complied with unless the Fresno County Ordinance Code or Improvement Standards requires a higher standard, in which case the higher standard shall be met. Prior to any development, the applicant shall enter into an agreement with Fresno County for the purpose of reimbursing the County for all costs incurred by the County in complying with the mitigation and monitoring requirements of CEQA (Public Resources Code Section 21081.6). These costs shall include, but are not limited to, staff and consultant services.
- \*11. In the event that cultural resources are unearthed during grading or construction activity, all work shall be halted in the area of the find, and an archeologist shall be called to evaluate the findings and make any necessary mitigation recommendations. If human remains are unearthed during construction, no further disturbance is to occur until the Fresno County Coroner has made the necessary findings as to origin and disposition. If such remains are Native American, the Coroner must notify the Native American Commission within 24 hours.
- \*12. To mitigate potential noise impacts, noise-generating construction activities shall be limited to the hours of 7:00 a.m. to 6:00 p.m. Monday through Friday and 7:00 a.m. to 5:00 p.m. Saturday and Sunday.
- \*13. Prior to recordation of a final map, a funding mechanism shall be established through a community facilities district or districts under the Mello-Roos Community Facilities Act of 1982, or other appropriate funding mechanism to be determined by the County, to support cost for Sheriff's protection services to achieve a ratio of 2.0 sworn officers per 1,000 residents for the affected properties. In addition, the project proponents shall pay for any cost associated with the establishment of the referenced funding mechanism.
- \*14. The applicant shall comply with the Endangered Species Act. The applicant shall complete and submit a Biological Assessment and resulting Biological Opinion, which shall include Mitigation and Avoidance Measures for plants and animals and acceptable to the United States Fish and Wildlife Service.

\* MITIGATION MEASURE – Measures specifically applied to the project to mitigate potential adverse environmental effects identified in the environmental document. A change in the condition may affect the validity of the current environmental document, and a new or amended environmental document may be required.

### Conditions of Approval

#### Initial Study Application No. 5310 Classified Conditional Use Permit Application No. 3113

- 1. Development shall be in accordance with the site plan and project description as it pertains to property development standards, landscaping, fencing, lighting, circulation, grading, infrastructure, except as may be modified below.
- 2. The conditions of the Subdivision Review Committee Report for Vesting Tentative Subdivision Map No. 5393 shall be complied with.
- 3. This permit shall be tied to Vesting Tentative Subdivision Map No. 5393; if the tract is denied or expires, the Conditional Use Permit shall also expire.
  - NOTE: In accordance with Section 873 I of the Zoning Ordinance, a conditional use permit to authorize a tentative subdivision map automatically assumes the life span of the tract map.
- 4. For those areas zoned R-1(c) and R-1-B (c) Districts, all existing property development standards of R-1(c) and R-1-B (c) Districts listed in the Zoning Ordinance, shall apply except for the following deviations:

#### R-1(c) and R-1-B (c) Districts:

- 1. The minimum front and rear yard setbacks will be ten feet for a structure.
- 2. The minimum side yard setback will be five feet. <u>R-1-B(c) District:</u>
- 1. Lot Area: 7,500 square feet
- 2. Interior Lot Width: 60 feet
- 3. Corner Lot Width: 65 feet
- 4. Curved/Cul-de-Sac Street Frontage: 30 feet
- 5. Lot Depth: 100 feet
- 5. An Infrastructure Plan for water, sewer, and drainage that addresses the policies in Sections 806-07:5.01, 5.02, 5.03, and 5.04 of the Millerton Specific Plan, together with the terms of the Use and Allocation of Capacities and Reimbursement Agreement dated January 29, 1991, shall be adopted by Fresno County prior to approval of a Final Map. All appropriate infrastructures required for this project by the approved Infrastructure Plan shall be constructed and accepted by County Service Area No. 34 prior to issuance of building permits.
- 6. The California Department of Transportation (Caltrans) also reviewed the project and indicated that the existing mitigation measure within the Millerton Specific

Plan (No. 2.j) identifies that a pro-rata share of for improvements to the State Route (SR) 41/Friant Road interchange is to be paid through an impact fee based on the amount of dwelling units per approved tract. Based on the proposed 275 lots the applicant shall pay impact fees in the amount of \$107,205 prior to recording final map. The agency had no additional comments to offer.

- 7. All mitigation measures listed in the Mitigation Measures and Monitoring Program Matrix for the Millerton Specific Plan EIR (Exhibit 6) that are applicable to the proposed development shall be complied with unless the Fresno County Ordinance Code or Improvement Standards requires a higher standard, in which case the higher standard shall be met. Prior to any development, the applicant shall enter into an agreement with Fresno County for the purpose of reimbursing the County for all costs incurred by the County in complying with the mitigation and monitoring requirements of CEQA (Public Resources Code Section 21081.6). These costs shall include, but are not limited to, staff and consultant services.
- \*8. The applicant shall comply with the Endangered Species Act. The applicant shall complete and submit a Biological Assessment and resulting Biological Opinion, which shall include Mitigation and Avoidance Measures for plants and animals and acceptable to the United States Fish and Wildlife Service.
- \*9. In the event that cultural resources are unearthed during grading or construction activity, all work shall be halted in the area of the find, and an archeologist shall be called to evaluate the findings and make any necessary mitigation recommendations. If human remains are unearthed during construction, no further disturbance is to occur until the Fresno County Coroner has made the necessary findings as to origin and disposition. If such remains are Native American, the Coroner must notify the Native American Commission within 24 hours.
- \*10. To mitigate potential noise impacts noise-generating construction activities shall be limited to the hours of 7:00 a.m. to 6:00 p.m. Monday through Friday and 7:00 a.m. to 5:00 p.m. Saturday and Sunday.
- \*11. Prior to recordation of a final map, a funding mechanism shall be established through a community facilities district or districts under the Mello-Roos Community Facilities Act of 1982, or other appropriate funding mechanism to be determined by the County, to support cost for Sheriff's protection services to achieve a ratio of 2.0 sworn officers per 1,000 residents for the affected properties. In addition, the project proponents shall pay for any cost associated with the establishment of the referenced funding mechanism.

G:\4360Devs&PIn\PROJSEC\PROJDOCS\TT\5393\Reso.doc

#### **Jeff Roberts**

Subject:

Request for Extension of Time: (Tentative Tract No. 5393)

March 14<sup>th</sup>, 2022

Dear Mr. Shaw,

Thanks you for the discission regarding Tentative Tract No. 5393. It is my understanding that the Tentative Tract approval will expire on 5-08-2022 unless an "extension of time" is approved by the County of Fresno.

As I believe that you are aware, our Company very recently acquired the property that includes TTM No. 5393. We are in the process of assessing the required improvement conditions that we imposed with the approval of this map and are looking at the costs involved with the completion of the improvements. Our company is in ongoing and active discussions with the County / CSA 34 regarding the water and sewer systems that will serve this project area and is in the process of constructing a portion of the infrastructure needed to serve the entire area. In addition, the company is processing applications associated for the locations that will receive the application of tertiary treated effluent (Beneficial Re-Use Areas) and this may affect the development of this land.

Therefore, I am requesting that an "Extension of Time" be granted by the County for Tract No. 5393.

Please feel free to contact me if you have any questions. Thank you



Jeffrey T. Roberts | Entitlement Director T: (559) 440-8308 |M: (559)288-0688 |F: (559) 436-1659 |X:308 E: jroberts@assemigroup.com W: www.assemigroup.com 1396 W. Herndon Ave., Ste. 110, Fresno, CA 93711