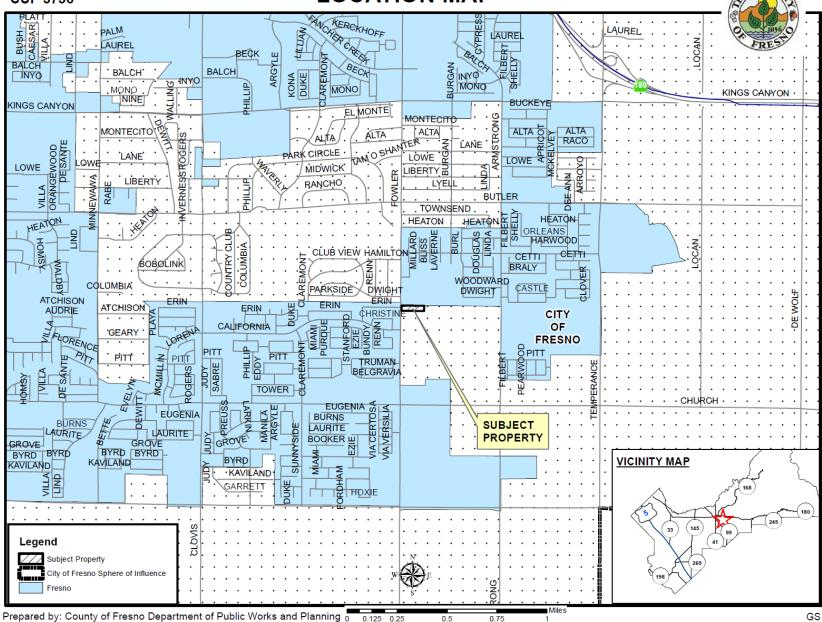


# DEPARTMENT of PUBLIC WORKS and PLANNING DEVELOPMENT SERVICES DIVISION



## **LOCATION MAP**



EUGENIA

**BURNS** 

CHURCH

BUNDY

VIA MANZI

590

1,180

1,770

2,360

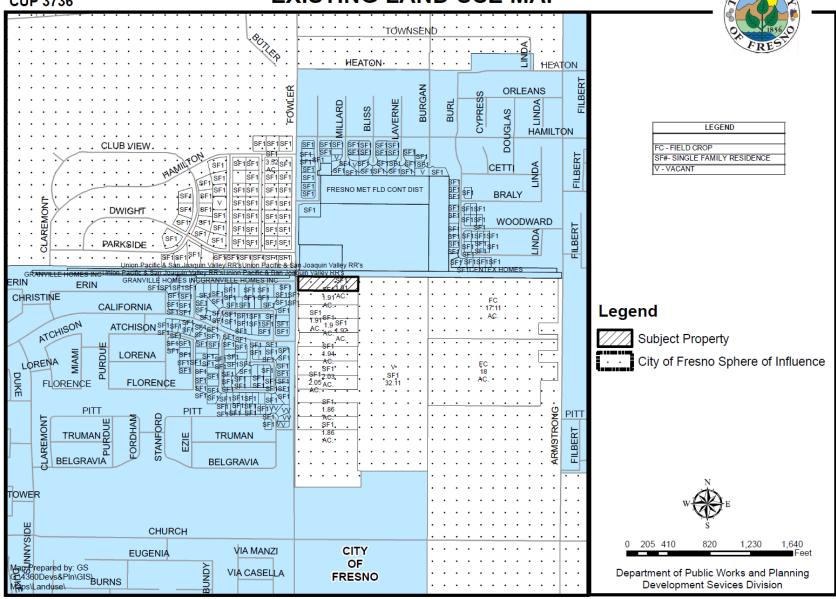
VIA CASEL

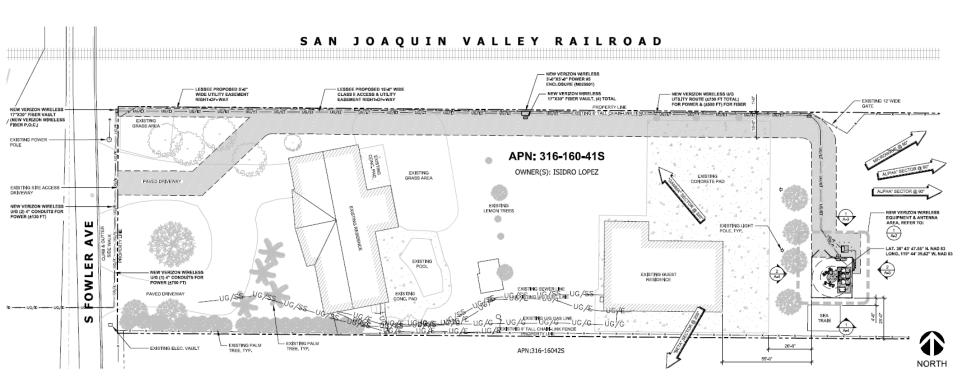
R1A R1AH

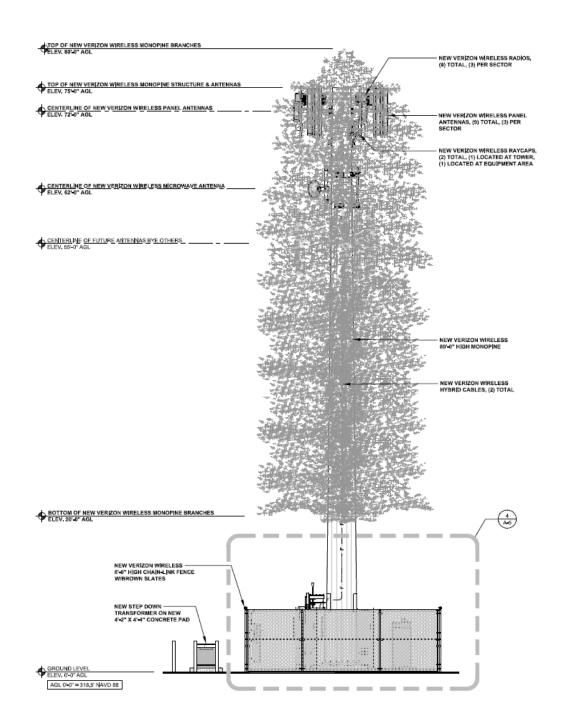
R1B

Fresno

### **EXISTING LAND USE MAP**











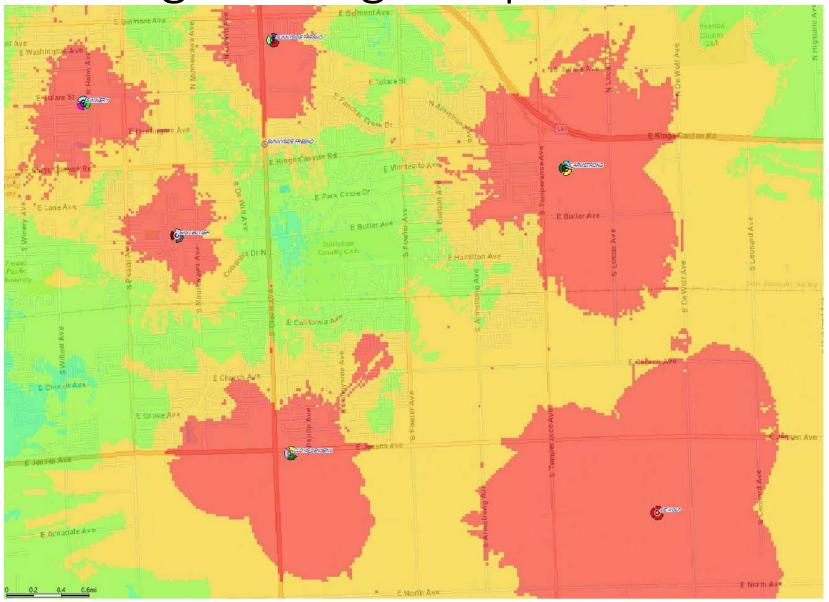




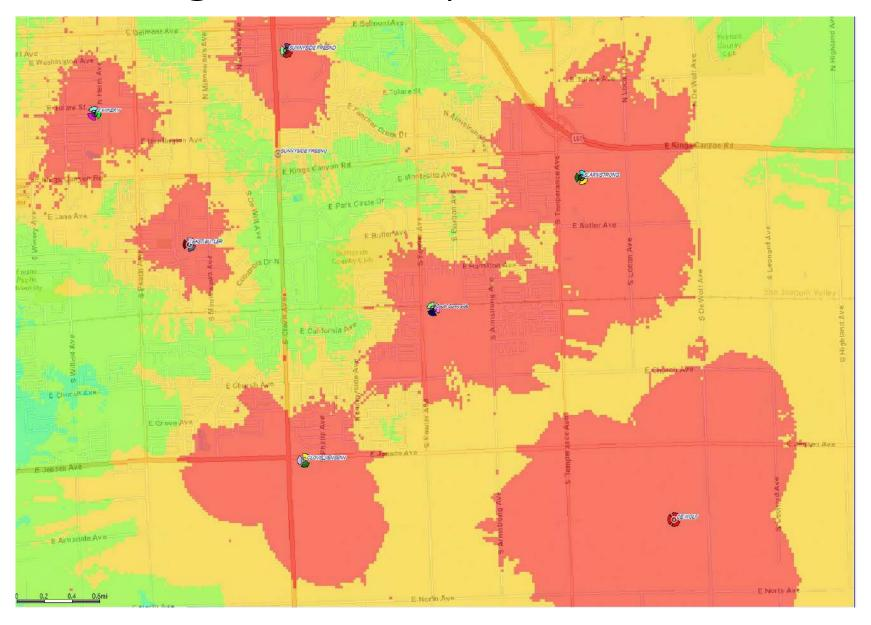




Existing Coverage Map



# Coverage with Proposed Tower



Findings	Description	Findings Met
1	Size and shape of parcel is adequate.	YES
2	Streets and highways are adequate for use.	YES
3	No adverse effect on neighborhood.	YES
4	General Plan consistency.	YES
5	Conditions necessary for public health, safety, and general welfare.	YES

# **PLANNING COMMISSION MOTIONS:**

#### **Recommended Motion** (Approval Action)

- Move to determine the required Findings can be made and move to approve Unclassified Conditional Use No. 3736, subject to the Conditions of Approval and Project Notes listed in Exhibit 1; and
- Direct the Secretary to prepare a Resolution documenting the Commission's action.

## **<u>Alternative Motion</u>** (Denial Action)

- Move to determine that the required Findings cannot be made and move to deny Unclassified Conditional Use No. 3736; and
- Direct the Secretary to prepare a Resolution documenting the Commission's action.

### **Recommended Conditions of Approval and Project Notes:**

See Exhibit 1