

Inter Office Memo

ATTENTION: FOR FINAL ACTION OR MODIFICATION TO OR ADDITION OF CONDITIONS, SEE FINAL BOARD OF SUPERVISORS' ACTION SUMMARY MINUTES.

- DATE: August 29, 2019
- TO: Board of Supervisors
- FROM: Planning Commission
- SUBJECT: RESOLUTION NO. 12794 INITIAL STUDY APPLICATION NO. 7561 and UNCLASSIFIED CONDITIONAL USE PERMIT APPLICATION NO. 3629

APPLICANT/ OWNER:

County of Fresno

- REQUEST: Allow a County of Fresno-operated Regional Environmental Compliance Center, with office, classroom, sanitary facilities, warehouse, collection structure, and hazardous materials storage containers on 2.67 acres of County-owned property in the City of Fresno's IL (Light Industrial) Zone District.
- LOCATION: The project site is located on the southwest corner of Dan Ronquillo Drive and S. West Avenue, within the city limits of the City of Fresno (310 S. West Avenue, Fresno) (SUP. DIST. 1) (APN 458-060-72).

PLANNING COMMISSION ACTION:

At its hearing of August 29, 2019, the Commission considered the Staff Report, County Staff and public testimony (summarized in Exhibit A).

A motion was made by Vice-Chairman Lawson and seconded by Commissioner Burgess to determine the required Findings could not be made, based on an inability to make Finding 3, in that the project could impact neighboring properties, and deny Unclassified Conditional Use Permit No. 3629.

This motion passed on the following vote:

VOTING: Yes: Commissioners Lawson, Burgess, Abrahamian, Chatha, Ede, Eubanks and Hill

No: Commissioners Delahay, Vallis

Absent: None

Abstain: None

STEVEN E. WHITE, DIRECTOR Department of Public Works and Planning Secretary-Fresno County Planning Commission

By:

William M. Kettler, Manager Development Services and Capital Projects Division

WMK:ksn

G:\4360Devs&PIn\ADMIN\BOARD\Board Items\2010-2019\2019\10-22-19\CUP 3629 Appeal\Attachment A CUP 3629 Reso.doc

<u>EXHIBIT A</u>

L	Initial Study Application No. 7561 Inclassified Conditional Use Permit Application No. 3629
Staff:	The Fresno County Planning Commission considered the Staff Report dated August 29, 2019, and heard a summary presentation by staff.
Applicant:	A staff member of the Department of Public Works and Planning Resources Division, representing the project, concurred with the Staff Report and the recommended Conditions. She described the project and offered the following information to clarify the intended use:
	• A County of Fresno subcontractor (Stericycle) will operate the Environmental Compliance Center because they have staff certified to handle household hazardous waste; Stericycle operates the current household hazardous waste collection facility at the American Avenue Landfill.
	 We will accept household hazardous waste in original containers, which will be isolated by type, sealed in drums, and taken off site to appropriate disposal facilities.
	 The Center will be LEED (Leadership in Energy and Environmental Design) certified, environmentally friendly, and will be a zero-energy facility.
	• We will collect items such as bleach, ammonia, detergent, paint, used motor oil, batteries, and antifreeze in order to remove them from the traditional waste stream; these items can no longer be disposed of at landfills and require special handling.
Others:	One other individual presented information in support of the application, stating that the educational component of the project would teach children about the waste stream, it would be a convenient location for customers to drop off household hazardous waste, and as a representative of the City of Fresno, the City is in support of the proposed facility.
	Two individuals presented information in opposition to the application, describing concerns with the project not reflecting the design standards of the business park, safety of a nearby school, declining property values, odor and fumes, and that the use would attract the homeless.
Correspondence:	One letter was presented to the Planning Commission in opposition to the application, citing concerns with traffic, the nature of a household hazardous waste collection center being incompatible with a business park, industrial park design standards, property values, and crime.

MM:ksn G:\4360Devs&PIn\ADMIN\BOARD\Board Items\2010-2019\2019\10-22-19\CUP 3629 Appeal\Attachment A CUP 3629 Reso.doc

RESOLUTION NO. 12794

EXHIBIT "B"

ATTACHMENT TO AGENDA ITEM

FISCAL IMPACT STATEMENT

Unclassified Conditional Use Permit Application No. 3629

Listed below are the fees collected for the land use applications involved in this Agenda Item:

Total Face Collected	¢ 45 000 00
Initial Study Application:	5,151.00 ³
Health Department Review:	992.00 ²
Unclassified Conditional Use Permit Application:	\$ 9,123.00 ¹

Total Fees Collected

\$ <u>15,266.00</u>

¹ Includes project routing, coordination with reviewing agencies, preparation and incorporation of analysis into Staff Report.

² Review of proposal by the Department of Public Health, Environmental Health Division to provide comments.

³ Review proposal to provide appropriate California Environmental Quality Act (CEQA) analysis and include documentation to prepare a Mitigated Negative Declaration.

ATTACHMENT B



County of Fresno

DEPARTMENT OF PUBLIC WORKS AND PLANNING STEVEN E. WHITE, DIRECTOR

Planning Commission Staff Report Agenda Item No. 3 August 29, 2019

SUBJECT: Initial Study Application No. 7561 and Unclassified Conditional Use Permit (CUP) Application No. 3629

Allow a County of Fresno-operated Regional Environmental Compliance Center, with office, classroom, sanitary facilities, warehouse, collection structure, and hazardous materials storage containers on 2.67 acres of County-owned property in the City of Fresno's IL (Light Industrial) Zone District.

LOCATION: The project site is located on the southwest corner of Dan Ronquillo Drive and S. West Avenue, within the city limits of the City of Fresno (310 S. West Avenue, Fresno) (SUP. DIST. 1) (APN 458-060-72).

OWNER/APPLICANT: County of Fresno

STAFF CONTACT: Marianne Mollring, Senior Planner (559) 600-4569

Chris Motta, Principal Planner (559) 600-4227

RECOMMENDATION:

- Adopt the Mitigated Negative Declaration prepared for Initial Study (IS) Application No. 7561; and
- Approve Unclassified Conditional Use Permit (CUP) No. 3629 with recommended Findings and Conditions; and
- Direct the Secretary to prepare a Resolution documenting the Commission's action.

EXHIBITS:

- 1. Mitigation Monitoring, Conditions of Approval and Project Notes
- 2. Location Map
- 3. Existing Zoning Map
- 4. Existing Land Use Map
- 5. Site Plans and Elevations
- 6. Applicant's Operational Statement
- 7. Summary of Initial Study Application No. 7561
- 8. Draft Mitigated Negative Declaration

SITE DEVELOPMENT AND OPERATIONAL INFORMATION:

City of Fresno Light Industrial	
	No change
City of Fresno IL (Light Industrial)	No change
2.67 acres	No change
Vacant	A 2.67-acre Regional Environmental Compliance Center (Solid Waste Transfer Station) for Household Hazardous Waste collection, including an education center
None	One (1) 20' x 34' Modular office with restroom facilities Up to four (4) 8' x 40' Hazardous Materials storage containers (two units initially) equipped with explosion relief panels, dry chemical fire suppression system, interior lighting and secondary containment system Up to two Hazardous Materials storage tanks
	2.67 acres Vacant

Criteria	Existing	Proposed
		(one unit initially) for collection and storage of used automotive oil (500- gallon capacity)
		Up to two (2) mobile modular 12' x 20' Hazardous Materials containers (one initially), with explosion relief panels and fire suppression systems
		Up to two (2) Hazardous Materials storage tanks (one unit initially) for collection and storage of antifreeze (300-gallon capacity)
		One (1) 45' x 50' permanent metal roof structure (drive-through) equipped with skylights, fluorescent task lighting, photovoltaic panels, and a fire suppression system serving the unloading and collection area
		Up to four (4) 8' x 40' storage units (Seatrain) (two units initially) to store E-waste and Universal waste
		Up to four (4) 6' x 4' automobile battery storage units (one unit initially)
		One (1) 60' x 40' Warehouse facility
		One (1) 60' x 40' Education center
Nearest Residence	Approximately one half-mile east of the proposed facility	No change
Surrounding Development	Industrial development and vacant industrial land	No change

Criteria	Existing	Proposed
Operational Features	None	Regional Environmental Compliance Center (Solid Waste Transfer Station) for Household Hazardous Waste collection
Employees	None	10 maximum (full- and part-time)
Customers	None	Approximately 170 per week
Traffic Trips	None	 Customer trips – 170 (round trips per week) by 2025 Large hauler – 1 to 3 per month Maintenance vehicles – 1 to 3 per month Employee trips – 10 (round trips) per week
Lighting	Street lights	Street lights and interior security lights
Hours of Operation	N/A	Monday – Saturday from 7:30 a.m. to 5:00 p.m.

EXISTING VIOLATION (Y/N) AND NATURE OF VIOLATION: N

ENVIRONMENTAL ANALYSIS:

An Initial Study was prepared for the project by County staff in conformance with the provisions of the California Environmental Quality Act (CEQA). Based on the Initial Study, staff has determined that a Mitigated Negative Declaration is appropriate. A summary of the Initial Study is included as Exhibit 7.

Notice of Intent of Mitigated Negative Declaration publication date: May 22, 2019.

PUBLIC NOTICE:

Notices were sent to 33 property owners within 1,320 feet of the subject parcel, exceeding the minimum notification requirements prescribed by the California Government Code and County Zoning Ordinance.

PROCEDURAL CONSIDERATIONS:

An Unclassified Conditional Use Permit (CUP) may be approved only if four Findings specified in the Fresno County Zoning Ordinance, Section 873-F are made by the Planning Commission.

The decision of the Planning Commission regarding an Unclassified CUP Application is final, unless appealed to the Board of Supervisors within 15 days of the Commission's action.

As the property is located within the city limits of the City of Fresno, but under ownership of the County, land use permit processing has occurred per Section 865 of the Fresno County Zoning Ordinance (Compliance) which in part states: "The provisions of this Division shall apply to all buildings, improvements, lots and premises owned, leased, operated or controlled by the County or any department thereof, or by any other government agency excepting the Federal or State Governments." Therefore, the County has processed this project through an Unclassified Conditional Use Permit Application. The Fresno County Zoning Ordinance (Section 853.B.7, 14) provides for Government Buildings through an Unclassified Conditional Use Permit process, while Section 853.B.14 of the Ordinance permits public utilities, public services, structures, uses and buildings through an Unclassified Conditional Use Permit. The parcel is located in the City of Fresno's IL (Light Industrial) Zone District, which is similar to the County of Fresno's M-1 (Light Manufacturing) Zone District.

BACKGROUND INFORMATION:

The current County of Fresno Environmental Compliance Center/Household Hazardous Waste Collection Facility is located within the existing American Avenue Landfill and must be relocated to provide more capacity at the Landfill. The proposed new facility will be located on a 2.67-acre parcel in the City of Fresno at the southwest corner of Dan Ronquillo Drive and S. West Avenue, in the Dan Ronquillo Industrial Park.

The County of Fresno proposes to site, construct and operate a 2.67-acre permanent Regional Environmental Compliance Center (to be permitted as a solid waste transfer station) to provide a safe and convenient means for Fresno County residents and small quantity business generators to dispose of household hazardous waste items not allowed for regular disposal at a sanitary landfill. These household hazardous waste items consist of small quantities of a variety of materials that are the by-products of the operation and maintenance of a place of residence (or small business) and which exhibit one or more of the following characteristics: toxicity, ignitability, reactivity and corrosivity.

In addition to accepting and managing household hazardous waste items brought to the facility by residential and business participants, the facility will:

- Operate a Reuse Center (for the distribution of useable household products brought to the facility);
- Be a certified used oil and automotive fluids collection center;
- Be a designated sharps collection point;
- Be a battery collection point; and
- Have a Paint Care Program for the recycling of acceptable paints.

Additionally, a variety of off-site programs will be operated out of the facility, allowing household waste items to be collected and brought back to the facility for consolidation and management. Off-site programs may include, but are not limited to:

- A Door-to-Door Program, to serve the homebound and the infirm;
- A Mobile Program, to provide periodic temporary collection events, primarily at locations outside of the Fresno-Clovis Metropolitan Area; and

• A Drop-off Program, utilizing local businesses within Fresno County to collect various types of Universal Waste (UW).

Recyclable solid wastes will be sent to an appropriate recycling facility and non-recyclable solid wastes will be shipped off site for disposal at an approved landfill.

Approval of this application will require a Site Plan Review (Section 874 of the Fresno County Zoning Ordinance). Through the Site Plan Review process, the staff will make certain that prior to occupancy being granted for the proposed use, on-site and off-site improvements have been constructed according to the property development standards of the Zone District.

<u>Finding 1</u>: That the site of the proposed use is adequate in size and shape to accommodate said use and all yards, spaces, walls and fences, parking, loading, landscaping, and other features required by this Division, to adjust said use with land and uses in the neighborhood

	Current Standard:	Proposed Operation:	Is Standard Met (y/n)
Setbacks	Front yard – 15 feet Side yard – none Rear yard - none (City of Fresno - Front – 15 feet from rear edge of sidewalk; side, street-side, and rear – no requirement)	Dan Ronquillo Drive – 15 feet (frontage) to fence, 80 feet to structures S. West Avenue – 18 feet to fence, 23 feet to structures (east street- side) Rear and west side – five feet to fence, greater than 40 feet to structures	Yes
Parking	One parking stall per two employees	12 stalls (2 ADA)	Yes
Lot Coverage	No requirement (City of Fresno - Floor Area Ratio 1.5)	Less than 0.5	Yes
Height	75 feet (City of Fresno - 60 feet)	Less than 25 feet	Yes
Space Between Buildings	No requirement	N/A	N/A
Wall Requirements	No requirement	N/A	N/A

	Current Standard:	Proposed Operation:	Is Standard Met (y/n)
Septic Replacement Area	Municipal sewer service	Municipal sewer service	Yes
Water Well Separation	Municipal water service	Municipal water service	Yes

Reviewing Agency/Department Comments Regarding Site Adequacy:

Zoning Section of the Fresno County Department of Public Works and Planning: The parcel is located in the City of Fresno and is in the "IL" (Light Industrial) Zone District, which is similar to the County of Fresno "M-1" (Light Manufacturing) Zone District.

Site Plan Review Unit of the Fresno County Department of Public Works and Planning:

- Any proposed driveway should be a minimum of 24 feet and a maximum of 35 feet in width as approved by the Road Maintenance and Operations Division. If only the driveway is to be paved, the first 100 feet off of the edge of the ultimate right-of-way shall be concrete or asphalt.
- Any proposed gate that provides initial access to this site shall be set back from the edge of the road right-of-way a minimum of 20 feet or the length of the longest vehicle to enter the site, whichever is greater.
- The operational statement indicates the facility will employ up to ten (10) employees; a minimum of five (5) parking stalls shall be required.

City of Fresno Fire Department: The Fresno Fire Department requires the following:

- All private streets and driveways that are provided for common access and are required for Fire Department access shall be constructed to a minimum unobstructed width of 20 feet.
- Access shall be maintained with a minimum clear drive width of at least 20 feet. Additional clear widths may be required and shall be approved by the Fire Marshal (or designee). (FFD Development Policy 403.002)
- Turns in private drives for fire apparatus access shall have minimum 44-foot centerline turn radius.
- Gates for fire access are required to have a minimum clear opening width of 20 feet.
- Emergency vehicle access shall be designated by painting the curb red (top and side) and stenciling "FIRE LANE NO PARKING" in 3-inch white letters on the most vertical curb, at least every 50 feet. If no curb is present, a minimum 6-inch-wide red stripe shall be painted along the edge of the roadway with "FIRE LANE" in 3-inch white letters at least every 50 feet. (FFD Development Policy 403.005)
- Provide approved police/fire bypass lock ("Best" padlock model 21 B700 series or electric cylinder switch model 1W7B2) on drive access gate(s). All electrified gates shall

be equipped with the Best electric cylinder lock 1W7B2. A Knox padlock may not be used in place of the Best padlock model 21 B700. These locks can be purchased only through Sierra Lock & Glass, 1560 N. Palm Avenue, Fresno, CA 93728.

- Provide sign(s) (17" x 22" minimum) at all public entrance drives to the property which state "Warning Vehicles stopped, parked or left standing in fire lanes will be immediately removed at owner's expense 22658(a) California Vehicle Code Fresno Police Department 621-2300."
- The proposed on-site hydrant shall be equipped with an 8-inch main and a fire flow of 1500 GPM.
- Fire hydrants and access roads shall be installed, tested and approved, and shall be maintained serviceable prior to and during all phases of development. The 4½-inch outlet shall face the access lane

No other comments specific to the adequacy of the site were expressed by reviewing Agencies or Departments.

Analysis:

Staff review of the Site Plan demonstrates that the proposed development exceeds the minimum building setback requirements of the City of Fresno IL Zone District and the County's M-1 Zone District. A site plan review application and approval will be required as a Condition of Approval. The proposed facility fence will be set back approximately 15 feet from the northern property line and the structures approximately 80 feet (15 feet required) along Dan Ronquillo Drive; street side, side, and rear, no requirements.

Ample area is available on the property for traffic circulation, and site access will be from Dan Ronquillo Drive. The facility is designed for public traffic flow, allowing the queuing of 10 to 20 vehicles (depending on size) on site, with the collection area able to serve a minimum of two vehicles at one time. The site plan shows 12 parking spaces, of which two are ADA accessible, and a bus stop. Wrought iron fencing is proposed for the street frontages with slatted chain-link fencing on the other lot side and rear of site for security. Landscaping will be similar to adjacent industrial uses and will be drought tolerant to meet Model Water Efficiency Landscape Ordinance (MWELO) standards. The site design incorporates Low Impact Development (LID) and Leadership in Energy and Environmental Design (LEED) "green" design standards. As a Mitigation Measure, all outdoor lighting will be required to be hooded and directed so as not to shine toward adjacent properties and public streets.

Staff finds that the site is adequate in size and shape to accommodate the proposed use.

Recommended Conditions of Approval:

See Mitigation Measures, recommended Conditions of Approval, and Project Notes attached as Exhibit 1.

Conclusion:

Finding 1 can be made.

<u>Finding 2</u>: That the site for the proposed use relates to streets and highways adequate in width and pavement type to carry the quantity and kind of traffic generated by the proposed use

		Existing Conditions	Proposed Operation
Private Road	No	N/A	N/A
Public Road Frontage	Yes	Dan Ronquillo Drive S. West Avenue	No change
Direct Access to Public Road	Yes	Dan Ronquillo Drive S. West Avenue	Dan Ronquillo Drive
Road ADT	I	Approximately 600 ADT	At full buildout, the project will add approximately 185 round trips per week
Road Classification		Dan Ronquillo Drive – Local S. West Avenue – Local	No change
Road Width		Dan Ronquillo Drive – 42 feet curb-to-curb S. West Avenue – 42 feet curb-to-curb	No change
Road Surface		Asphalt concrete paving in good condition	No change
Traffic Trips			 Customer trips - 170 (round trips per week) by 2025 Large hauler – 1 - 3 per month Maintenance vehicles – 1 - 3 per month Employees – 10 per week (round trips)
Traffic Impact Study (TIS) Prepared	No	Local traffic	No TIS required by the County Design Division
Road Improvements Required		No	No change

Reviewing Agency/Department Comments Regarding Adequacy of Streets and Highways:

Road Maintenance and Operations Division of the Fresno County Department of Public Works and Planning: Dan Ronquillo Drive is not a County-maintained road. West Avenue is not a County-maintained road. Any work done within the City of Fresno right-of-way to construct a new driveway will require an encroachment permit from the City.

Design Division (Transportation) of the Fresno County Department of Public Works and Planning: No concerns with the proposal.

City of Fresno Traffic Operations: No concerns with the proposal.

No other comments specific to the adequacy of streets and highways were expressed by reviewing agencies or departments.

Analysis:

The project will utilize Dan Ronquillo Drive to access the property. The County Design Division and City of Fresno Traffic Operations review of the project did not require a Traffic Impact Study (TIS). Given the project will generate limited traffic, no additional road right-of-way or off-site street improvements are required for this proposal.

Based on the above information, staff believes that Dan Ronquillo Drive will be adequate to accommodate the proposed use.

Recommended Conditions of Approval: None

Conclusion:

Finding 2 can be made.

<u>Finding 3</u>: That the proposed use will have no adverse effect on abutting property and surrounding neighborhood or the permitted use thereof

Surrou	Surrounding Parcels				
	Size:	Use:	Zoning:	Nearest Residence:	
North	2.84 acres 1.38 acres 1.53 acres	Vacant Vacant Industrial	IL (City of Fresno Light Industrial Zone District)	N/A	
South	0.43 acres 4.18 acres	Municipal Well/Pump Vacant	IL (City of Fresno Light Industrial Zone District)	N/A	
East	5.4 acres	Industrial	IL (City of Fresno Light Industrial Zone District)	N/A	
West	1.3 acres 6.22 acres	Vacant Vacant	IL (City of Fresno Light Industrial Zone District)	N/A	

Reviewing Agency/Department Comments:

California Central Valley Regional Water Quality Control Board: The County of Fresno waste collection facility's (Facility) industrial activity appears to require coverage under the NPDES General Permit for Storm Water Discharges Associated with Industrial Activities, NPDES NO CAS000001, (2014-0057-DWQ) (Storm Water General Permit). Review of their Conditional Use Permit application indicates they are assembling, sorting, and distributing waste materials. The Facility's industrial activity is best described by Standard Industrial Classification (SIC) code 5093 (Scrap and Waste Materials), which requires coverage under the Storm Water General Permit.

The Facility may enroll into the Storm Water General Permit, or if applicable, submit a No Discharge Technical Report (signed by a California licensed professional engineer) with a Notice of Non-Applicability from coverage under the Storm Water General Permit.

Fresno Irrigation District (FID): FID does not own, operate or maintain any facilities located on the subject property. FID's Houghton No. 78 runs westerly along the north side of Nielsen Avenue, crosses Teilman Avenue approximately 1,700 feet northeast of the subject property, and crosses Nielsen Avenue approximately 1,300 feet northwest of the subject property. FID's Lower Dry Creek No. 77 runs southwesterly, crosses Nielsen Avenue approximately 2,300 feet northeast of the subject property, crosses Teilman Avenue approximately 1,500 feet southeast of the subject property, and crosses Whitesbridge Avenue approximately 1,300 feet south of the subject property.

Pacific Gas and Electric Company (PG&E): PG&E is the provider of distribution facilities throughout many of the areas within the state of California. Therefore, any plans that impact PG&E's facilities must be reviewed and approved by PG&E to ensure that no impact occurs which may endanger the safe operation of its facilities. Any proposed uses within the PG&E fee strip and/or easement may include a California Public Utility Commission (CPUC) Section 851 filing. This requires CPUC to render approval for a conveyance of rights for specific uses on PG&E's fee strip or easement.

Fresno County Department of Public Health, Environmental Health Division: The potential adverse impacts caused by this project could include (but are not limited to) storage of hazardous materials and/or wastes, water quality degradation, odors and vectors. The operator of a Regional Environmental Compliance Center shall submit, in person or by certified mail with return receipt requested, a Permanent Household Hazardous Waste Collection Facility Permit by Rule Notification (DTSC Form 1094B) (11/08) to the County of Fresno Department of Public Health, Environmental Health Division, CUPA Program. The notification shall be submitted a minimum of 45 days in advance of the planned commencement of operation.

Prior to occupancy, facilities proposing to use and/or store hazardous materials and/or hazardous wastes shall meet the requirements set forth in the California Health and Safety Code (HSC), Division 20, Chapter 6.95, and the California Code of Regulations (CCR), Title 22, Division 4.5. Any business that handles a hazardous material or hazardous waste may be required to submit a Hazardous Materials Business Plan Electronically pursuant to the HSC, Division 20, Chapter 6.95 (http://cers.calepa.ca.gov/ or https://www.fresnocupa.com/). For more information, please contact the local Certified Unified Program Agency (CUPA) at (559) 600-3271. The default State reporting thresholds that apply are: >55 gallons (liquids), >500 pounds (solids), >200 cubic feet (gases), or at the threshold planning quantity for extremely hazardous substances.

All hazardous waste shall be handled in accordance with requirements set forth in the California Code of Regulations (CCR), Title 22, Division 4.5. This Division discusses proper labeling, storage and handling of hazardous wastes.

Site Plan Review Unit (Development Services Division) of the Fresno County Department of Public Works and Planning:

- The operational statement indicates the facility will employ up to ten (10) employees; a minimum of five (5) parking stalls shall be required.
- Any proposed driveway should be a minimum of 24 feet and a maximum of 35 feet in width as approved by the Road Maintenance and Operations Division. If only the driveway is to be paved, the first 100 feet off of the edge of the ultimate right-of-way shall be concrete or asphalt.
- Any proposed gate that provides initial access to this site shall be set back from the edge of the road right-of-way a minimum of 20 feet or the length of the longest vehicle to enter the site, whichever is greater.
- A dust palliative should be required on all parking and circulation areas.
- Outdoor lighting should be hooded and directed away from adjoining streets and properties.
- All proposed signs require submittal to the Department of Public Works and Planning permits counter to verify compliance with the Zoning Ordinance.
- A Site Plan Review (SPR) should be required to ensure the proposed development's conditions of approval for CUP No. 3629 are satisfied, in addition to Zoning standards, traffic circulation, parking, ADA requirements, public safety, and lighting

Development Engineering Section of the Fresno County Department of Public Works and Planning: All survey monumentation – Property Corners, Section Corners, County benchmarks, Federal benchmarks and triangulation stations, etc. - within the subject area shall be preserved in accordance with Section 8771 of the Professional Land Surveyors Act and Section 6730.2 of the Professional Engineers Act.

Building and Safety/Plan Check Unit of the Fresno County Department of Public Works and Planning: Plans, permits and inspections will be required for all on-site construction improvements.

Grading and Mapping Unit of the Fresno County Department of Public Works and Planning: This project is located in Flood Zone X "shaded, 0.2% chance of an annual flood event", per FEMA FIRM Panel 2105H. Finished floor grades should be a minimum of 12 inches above the crown of the road or top of curb, whichever is highest. An Engineered Grading and Drainage Plan may be required to show how additional storm water runoff generated by the proposed development will be handled without adversely impacting adjacent properties.

Fresno Metropolitan Flood Control District (FMFCD): The proposed development shall pay drainage fees pursuant to the Drainage Fee Ordinance prior to issuance of building permits. The fee is estimated to be \$19,614.00.

- No on-site retention of storm water runoff is required, provided the developer can verify to the County of Fresno that runoff can be safely conveyed to the Master Plan inlets. The drainage and grading plan should be reviewed and approved by FMFCD, prior to approval by the County.
- In an effort to improve storm runoff quality, outdoor storage areas shall be constructed and maintained such that material that may generate contaminants will be prevented from contact with rainfall and runoff and thereby prevent the conveyance of contaminants in runoff into the storm drain system.
- The District encourages, but does not require, that roof drains from non-residential development be constructed such that they are directed onto and through a landscaped grassy swale area to filter out pollutants from roof runoff.
- Runoff from areas where industrial activities, product, or merchandise come into contact with and may contaminate storm water must be treated before discharging it off site or into a storm drain. Roofs covering such areas are recommended. Cleaning of such areas by sweeping instead of washing is to be required unless such wash water can be directed to the sanitary sewer system. Storm drains receiving untreated runoff from such areas shall not be connected to the District's system. Loading docks, depressed areas, and areas servicing or fueling vehicles are specifically subject to these requirements.

Council of Fresno County Governments, Airport Land Use Commission (ALUC): The project shall comply with the Fresno County Airport Land Use Consistency Plan Section 3.2.4, or page 3-9, regarding hazardous uses.

Fresno Mosquito Control District; U.S. Environmental Protection Agency; California Department of Toxic Substance Control; California Department of Resources Recycling and Recovery; and Fresno Unified School District: No comments.

No other comments specific to land use compatibility were expressed by reviewing agencies or departments.

Analysis:

The project is located in an industrial area. Surrounding parcels are developed with light industrial uses or are vacant. The nearest single-family residence is approximately one half-mile east of the proposed facility. The existing site is vacant.

The proposed Regional Environmental Compliance Center (Solid Waste Transfer Station) will occupy the entire 2.67-acre parcel. The recyclable household hazardous waste (HHW) collected at the site from County residents and small businesses will be reused or packaged and shipped to an off-site recycling facility; non-recyclable solid wastes will be transported to an off-site disposal facility. Equipment used during the facility operation includes: hazardous materials storage containers; recyclables storage trailer; used oil storage tank; antifreeze storage tank; roll-off bins; battery storage unit; emergency eyewash/shower station; and several storage modules for loading, sorting, and consolidation of HHWs.

The Applicant held a neighborhood meeting on May 14, 2019, at The Nielsen Conference Center, 3110 E. Nielson Avenue, Fresno. Notices were delivered to residents and businesses in the surrounding area and only one resident attended. The meeting was also attended by a representative from the City of Fresno, two representatives from Fresno EOC Recycling who helped with the door-to-door campaign, an employee of Mid Valley Waste, and County staff, who gave a presentation.

The Initial Study prepared for this project identified potential impacts related to aesthetics and cultural resources. Mitigation Measures are recommended to mitigate these impacts to less than significant levels, and have been accepted by the Applicant. The Mitigation Measure for aesthetics (lighting) requires that all lighting be hooded and directed in such a manner as not to produce glare upon adjacent roads and properties. The Mitigation Measure for cultural resources requires that in the event that cultural resources are unearthed during ground-disturbing activities, all work shall be halted in the area of the find. An Archeologist shall be called to evaluate the findings and make any necessary mitigation recommendations. If human remains are unearthed during ground-disturbing activities, no further disturbance is to occur until the Fresno County Sheriff-Coroner has made the necessary findings as to origin and disposition. All normal evidence procedures shall be followed by photos, reports, video, etc. If such remains are determined to be Native American, the Sheriff-Coroner must notify the Native American Commission within 24 hours.

Potential impacts related to Air Quality, Energy, Geology and Soils, Hydrology and Water Quality, Greenhouse Gas Emissions, Land Use and Planning, Hazards and Hazardous Materials, Noise, Public Services, Utilities and Service Systems, and Transportation have been determined to be less than significant.

An outdoor public address (sound amplification) system will be installed at the site and used intermittently to address customers, however, most direction will be by unamplified voice. The amplified system shall be used in conformance with County of Fresno and City of Fresno noise ordinances.

Based on the above information and with adherence to Mitigation Measures, Conditions of Approval, including the recommended Site Plan Review, and Project Notes as described above, staff believes this proposal will have no adverse effect on abutting properties and surrounding land uses.

Recommended Conditions of Approval:

See recommended Mitigation Measures and Conditions of Approval attached as Exhibit 1.

Conclusion:

Finding 3 can be made.

Finding 4: That the proposed development is consistent with the General Plan

Relevant Policies:	Consistency/Considerations:
General Plan Policy HS-B.1: Fire hazards should be	The project will adhere to fire
identified to reduce the risk to life and property.	protection requirements from the
	Fresno Fire Department, Building
	Code, and Fire Code which have

Relevant Policies:	Consistency/Considerations:
	been included as Project Notes. The project will incorporate fire suppression systems and alarms into its design.
General Plan Policy HS-B.10: The County shall ensure that existing and new buildings of public assembly incorporate adequate fire protection measures to reduce potential loss of life and property in accordance with State and local codes and ordinances.	The facility will be designed and constructed to meet the current Fire and Building Codes. Plan examination, permits, and inspections are required for the development of this project. The project will incorporate fire suppression systems and alarms into its design.
General Plan Policy HS-F.1: Facilities handling hazardous materials or wastes shall be designed, constructed and operated in accordance with applicable hazardous materials and waste management laws and regulation.	The project is consistent with this policy in that it would adhere to all the federal, state, and local laws for construction and operation of the facility. The project will comply with Hazardous Waste permitting, handling, and reporting requirements.
General Plan Policy PF-F.2: All new solid waste disposal sites and related facilities shall be located in areas where potential environmental impacts can be mitigated and the facilities are compatible with surrounding land uses subject to criteria a. b. c. and d.	With regard to Criteria "a", the proposal is not located within the conical surface area of an airport. With regard to Criteria "b", the proposal is not located on farmland, but in an existing industrial park.
Criteria PF-F.2 a. states that the solid waste facility shall not be located within the conical surface area as defined by the Federal Aviation Regulations. Criteria PF-F.2 b. states that the facility shall not be sited on productive agricultural land if less productive lands are available.	With regard to Criteria "c", the project site is located in an industrial park. The nearest residence is one half- mile to the east . With regard to Criteria "d", the project
Criteria PF-F.2 c. states that the facility shall be located in areas of low concentrations of people and dwellings. Criteria PF-F.2 d. states that the facility shall be located along or close to a major road system.	site is approximately 1,000 feet south of Nielson Avenue and 1,500 feet east of Roeding Drive, which are Collector streets. Access to SR 99 and SR 180 is approximately one half-mile to the northeast.
General Plan Policy PF-F.3: The County shall protect existing or planned solid waste facilities from encroachment by incompatible land uses that may be allowed through discretionary land use permits or changes in land use or zoning designations.	The project is within an industrial area, which is compatible with its use as a Household Hazardous Waste Collection Facility. Incompatible uses would not be able to develop in

Relevant Policies:	Consistency/Considerations:
	the City of Fresno Light Industrial Zone District.
General Plan Policy PF-F.6: County shall impose site development and operational conditions on new solid waste facilities in order to mitigate potential environmental impacts on existing and planned land uses in the area.	The proposed facility will be located within an industrial area. Through Mitigation Measures included in the Initial Study prepared for the project, included in Exhibit 1 of this report, and Conditions of Approval, potential environmental impacts on existing land uses in the area will be reduced to a less than significant level.
 General Plan Policy PF-F.9: The County shall support the development of accessible waste transfer stations for County residents, and require the following siting criteria for transfer/processing stations: a. Sites shall be of adequate size to accommodate proposed transfer/processing station operations and vehicle storage and should be of adequate size to provide for expansion to accommodate future shifts in resource recovery technology; 	The project will be an accessible Regional Environmental Compliance Center for receipt of Household Hazardous Waste, and is intended to serve the Fresno/Clovis Metropolitan Area and surrounding County of Fresno residents. The proposed site is located in an industrial area and has direct access to transportation corridors through the hierarchy of street networks.
 b. Transfer stations shall be located within designated commercial or industrial areas except where commercial and industrial lands are only limitedly available within the Sierra-North and Sierra-South Regional Plans. Landfills closed under appropriate closure regulations may be considered for transfer station sites; and 	
c. Transfer station sites with direct access to or in transportation corridors are preferable.	
 General Plan Policy LU-F.29: The County may approve rezoning requests and discretionary permits for new industrial development or expansion of existing industrial uses subject to conditions concerning the following criteria or other conditions adopted by the Board of Supervisors: a. Operational measures or specialized equipment to protect public health, safety, and welfare, and to reduce adverse impacts of noise, odor, vibration, smoke, noxious gases, heat and glare, dust and dirt, 	The project will comply with all laws and regulations required by the County of Fresno and Permitting Agencies. Off-street parking will be incorporated into the design consistent with approved parking standards. The operation will be limited by site size and will operate during daylight hours.

Relevant Policies:	Consistency/Considerations:		
combustibles, and other pollutants on abutting properties.			
 Provisions for adequate off-street parking to handle maximum number of company vehicles, salespersons, and customers/visitors. 			
c. Mandatory maintenance of non-objectionable use areas adjacent to or surrounding the use in order to isolate the use from abutting properties.			
 Limitations on the industry's size, time of operation, or length of permit. 			
General Plan Policy LU-F.30: The County shall generally require community sewer and water services for industrial development. Such services shall be provided in accordance with the provisions of the Fresno County Ordinance, or as determined by the State Water Quality Control Board.	The project will connect to the City of Fresno municipal water and sanitary sewer system.		
General Plan Policy LU-F.31: To the extent feasible, the County shall require that all industrial uses located adjacent to planned non-industrial areas or roads carrying significant nonindustrial traffic be designed with landscaping and setbacks comparable to the nonindustrial area.	The project is entirely within an industrial area, served by adequate local roads, and has been designed with compatible landscaping and setbacks to adjacent industrial uses and zoning requirements.		
General Plan Policy LU-F.32: Since access to industrial areas by way of local roads not designed for industrial traffic is generally inappropriate, the County may require facility design, traffic control devices, and appropriate road closures to eliminate this problem.	At the project site, Collector roads surround the industrial park and Local roads serve the interior circulation. The project has been designed to circulate traffic efficiently through the site.		
General Plan Policy LU-F.33: The County shall require that permanent parking facilities permitted within designated industrial areas be designed to be compatible with the surrounding land use patterns.	The project has incorporated adequate parking into the site design in accordance with approved parking standards.		

Reviewing Agency Comments:

Policy Planning Section of the Fresno County Department of Public Works and Planning: The subject parcel is located within the incorporated city limits of the City of Fresno, has Light Industrial City zoning, and is designated as Light Industrial in the City's General Plan. The subject parcel is not enrolled in the Williamson Act Program.

See the table above for a discussion of relevant General Plan policies.

No other comments specific to General Plan Policy were expressed by reviewing agencies or departments.

Analysis:

The site is located in the City of Fresno in an area designated by the City of Fresno General Plan for light industrial uses. The zoning is consistent with the General Plan designation and the use is allowed with a conditional use permit. The project will have a less than significant impact on land use as it has been designed in accordance with General Plan policies and City of Fresno zone district standards for Light Industrial uses.

Based on these factors, staff believes that the proposal is consistent with the General Plan.

Recommended Conditions of Approval:

See recommended Conditions of Approval attached as Exhibit 1.

Conclusion:

Finding 4 can be made.

PUBLIC COMMENT:

None.

CONCLUSION:

Based on the factors cited in the analysis, staff believes the required Findings for granting an Unclassified Conditional Use Permit can be made. Staff therefore recommends approval of Unclassified Conditional Use Permit No. 3629, subject to the Mitigation Measures, recommended Conditions of Approval, and Project Notes attached as Exhibit 1.

PLANNING COMMISSION MOTIONS:

Recommended Motion (Approval Action)

- Move to adopt the Mitigated Negative Declaration prepared for Initial Study Application No. 7561; and
- Move to determine the required Findings can be made and move to approve Unclassified Conditional Use Permit No. 3629, subject to the Mitigation Measures, Conditions of Approval and Project Notes listed in Exhibit 1; and
- Direct the Secretary to prepare a Resolution documenting the Commission's action.

Alternative Motion (Denial Action)

- Move to determine that the required Findings cannot be made (state basis for not making the Findings) and move to deny Unclassified Conditional Use Permit No. 3629; and
- Direct the Secretary to prepare a Resolution documenting the Commission's action.

Mitigation Measures, Recommended Conditions of Approval and Project Notes:

See attached Exhibit 1.

MM:ksn G:\4360Devs&PIn\PROJSEC\PROJDOCS\CUP\3600-3699\3629\SR\CUP 3629 SR.docx

Mitigation Monitoring and Reporting Program Initial Study application No. 7561/Unclassified Conditional Use Permit (CUP) Application No. 3629 (Including Conditions of Approval and Project Notes)

Mitigation Measure No.*	Impact	Mitigation Measure Language	Implementation Responsibility	Monitoring Responsibility	Time Span
1.	Aesthetics	All outdoor lighting shall be hooded and directed so as not to shine toward adjacent properties and public streets.	Applicant	Applicant/County of Fresno Public Works and Planning (PW&P)	During construction and operation
2.	Cultural Resources	In the event that cultural resources are unearthed during ground-disturbing activities, all work shall be halted in the area of the find. An Archeologist shall be called to evaluate the findings and make any necessary mitigation recommendations. If human remains are unearthed during ground disturbing activities, no further disturbance is to occur until the Fresno County Sheriff-Coroner has made the necessary findings as to origin and disposition. All normal evidence procedures shall be followed by photos, reports, video, etc. If such remains are determined to be Native American, the Sheriff-Coroner must notify the Native American Commission within 24 hours.	Applicant	Applicant/PW&P	During ground- disturbing activities and construction
		Conditions of Approval		l	
1.	Prior to permits, a Site Plan Review application shall be submitted to and approved by the Department of Public Works and Planning in accordance with Section 874 of the Fresno County Zoning Ordinance. Conditions of the Site Plan Review may include design of parking and circulation areas, access, on-site grading and drainage, fire protection, landscaping, signage, and lighting.				
2.	Development of the property shall be in accordance with the Site Plan, Floor Plans, Elevations, and Operational Statement approved by the Commission.				

*MITIGATION MEASURE – Measure specifically applied to the project to mitigate potential adverse environmental effects identified in the environmental document Conditions of Approval reference recommended Conditions for the project.

Notes		
The following Notes reference mandatory requirements of Fresno County or other Agencies and are provided as information to the project Applicant.		
1.	The project is a County-owned/operated facility within the City of Fresno. Per Section 865 of the County Zoning Ordinance, the facility is processed per County standards. The property is zoned IL (Light Industrial) in the City of Fresno, which is comparable to the M-1 (Light Manufacturing) Zone District in the County. The County's M-1 development standards will apply to this project.	

EXHIBIT 1

	Notes
2.	The project site is located within the Fresno Metropolitan Flood Control District (FMFCD) Drainage Boundary RR. Runoff generated by the development cannot be drained across property lines. An engineered Grading and Drainage plan may be required to show how additional storm water runoff generated by the proposed development will be handled without adversely impacting adjacent properties.
3.	 The Fresno County Department of Health, Environmental Health Division notes: The operator of the Regional Environmental Compliance Center shall submit, in person or by certified mail with return receipt requested, a Permanent Household Hazardous Waste Collection Facility Permit by Rule Notification (DTSC Form 1094B) (11/08) to the County of Fresno Department of Public Health, Environmental Health Division, CUPA Program. The notification shall be submitted a minimum of 45 days in advance of the planned commencement of operation. For additional information, the Applicant should contact Vincent Mendes, Supervising Environmental Health Specialist at (559) 600-3271. Prior to occupancy, facilities proposing to use and/or store hazardous materials and/or hazardous wastes shall meet the requirements set forth in the California Health and Safety Code (HSC), Division 20, Chapter 6.95, and the California Code of Regulations (CCR), Title 22, Division 4.5. Any business that handles a hazardous material or hazardous waste may be required to submit a Hazardous Materials Business Plan Electronically pursuant to the HSC, Division 20, Chapter 6.95 (http://cers.calepa.ca.gov/ or https://www.fresnocupa.com/). For more information, please contact the local Certified Unified Program Agency (CUPA) at (559) 600-3271. The default State reporting thresholds that apply are: >55 gallons (liquids), >500 pounds (solids), >200 cubic feet (gases), or at the threshold planning quantity for extremely hazardous substances. All hazardous waste shall be handled in accordance with requirements set forth in the California Code of Regulations (CCR), Title 22, Division 4.5. This Division discusses proper labeling, storage and handling of hazardous wastes.
4.	The California Central Valley Regional Water Quality Control Board notes that the project will require coverage under the NPDES General Permit for Storm Water Discharges Associated with Industrial Activities, NPDES NO CAS000001 (2014-0057-DWQ) (Storm Water General Permit). Review of the Conditional Use Permit application indicates they are assembling, sorting, and distributing waste materials. The Facility's industrial activity is best described by Standard Industrial Classification (SIC) code 5093 (Scrap and Waste Materials), which requires coverage under the Storm Water General Permit.
5.	 The Fresno Metropolitan Flood Control District requires the following: In an effort to improve storm runoff quality, outdoor storage areas shall be constructed and maintained such that material that may generate contaminants will be prevented from contact with rainfall and runoff and thereby prevent the conveyance of contaminants in runoff into the storm drain system. The District encourages, but does not require, that roof drains from non-residential development be constructed such that they are directed onto and through a landscaped grassy swale area to filter out pollutants from roof runoff. Runoff from areas where industrial activities, product, or merchandise come into contact with and may contaminate storm water must be treated before discharging it off site or into a storm drain. Roofs covering such areas are recommended. Cleaning of such areas by sweeping instead of washing is to be required unless such wash water can be directed to the sanitary sewer system. Storm drains receiving untreated runoff from such areas shall not be connected to the District's system. Loading docks, depressed areas, and areas servicing or fueling vehicles are specifically subject to these requirements. The Federal Clean Water Act and the State General Permits for Storm Water Discharges Associated with Construction and Industrial Activities (State General Permits) require developers of construction projects disturbing one or more acres, and discharges associated with industrial activity not otherwise exempt from National Pollutant Discharge Elimination System

	Notes
	 (NPDES) permitting, to implement controls to reduce pollutants, prohibit the discharge of waters other than storm water to the municipal storm drain system, and meet water quality standards. These requirements apply both to pollutants generated during construction, and to those which may be generated by operations at the development after construction. Pursuant to the District's Development Review Fee Policy, the subject project shall pay review fees for issuance of this Notice of Requirements (NOR) and any plan submittals requiring the District's reviews. The NOR fee shall be paid to the District by the Developer before the Notice of Requirement will be submitted to the County. The Grading Plan fee shall be paid upon first submittal. The proposed development shall pay drainage fees pursuant to the Drainage Fee Ordinance prior to issuance of a building permit at the rates in effect at the time of such issuance. The fee was estimated to be \$19,614.00 at the time of FMFCD review.
6.	The project shall comply with the Fresno County Airport Land Use Consistency Plan Section 3.2.4, or page 3-9, regarding hazardous uses.
7.	Plans, permits, and inspections will be required for all on-site construction improvements.
8.	 The Fresno County Department of Public Works and Planning, Development Engineering Section notes the following: Any work done within the City of Fresno right-of-way to construct a new driveway will require an encroachment permit from the City. The project site is located within the Fresno Metropolitan Flood Control District (FMFCD) Drainage Boundary RR. FMFCD should be consulted for their requirements, and any additional runoff generated by the development cannot be drained across property lines. An Engineered Grading and Drainage Plan may be required to show how additional storm water runoff generated by the proposed development will be handled without adversely impacting adjacent properties. This project is located in Flood Zone X "shaded, 0.2% chance of an annual flood event," per FEMA FIRM Panel 2105H. Finished floor grades should be a minimum of 12 inches above the crown of the road or top of curb, whichever is highest.
9.	 Fresno Irrigation District (FID) does not own, operate, or maintain any facilities located on the subject property. FID's Houghton No. 78 runs westerly along the north side of Nielsen Avenue, crosses Teilman Avenue approximately 1,700 feet northeast of the subject property, and crosses Nielsen Avenue approximately 1,300 feet northwest of the subject property. FID's Lower Dry Creek No. 77 runs southwesterly, crosses Nielsen Avenue approximately 2,300 feet northeast of the subject property, crosses Teilman Avenue approximately 1,500 feet southeast of the subject property, and crosses Wielsen Avenue approximately 2,300 feet northeast of the subject property, crosses Teilman Avenue approximately 1,500 feet southeast of the subject property, and crosses Whitesbridge Avenue approximately 1,300 feet south of the subject property.
10.	 Fresno Fire Department has the following requirements: All private streets and driveways that are provided for common access and are required for Fire Department access shall be constructed to a minimum unobstructed width of 20 feet. Access shall be maintained with a minimum clear drive width of at least 20 feet. Additional clear widths may be required and shall be approved by the Fire Marshal (or designee). (FFD Development Policy 403.002) Turns in private drives for fire apparatus access shall have minimum 44-foot centerline turn radius. Gates for fire access are required to have a minimum clear opening width of 20 feet.

	Notes
	 Emergency vehicle access shall be designated by painting the curb red (top and side) and stenciling "FIRE LANE NO PARKING" in 3-inch white letters on the most vertical curb, at least every 50 feet. If no curb is present, a minimum 6-inchwide red stripe shall be painted along the edge of the roadway with "FIRE LANE" in 3-inch white letters at least every 50 feet. (FFD Development Policy 403.005) Provide approved police/fire bypass lock ("Best" padlock model 21 B700 series or electric cylinder switch model 1W7B2) on drive access gate(s). All electrified gates shall be equipped with the Best electric cylinder lock 1W7B2. A Knox padlock may not be used in place of the Best padlock model 21 B700. These locks can be purchased only through Sierra Lock & Glass, 1560 N. Palm Avenue, Fresno, CA 93728. Provide sign(s) (17" x 22" minimum) at all public entrance drives to the property which state "Warning - Vehicles stopped, parked or left standing in fire lanes will be immediately removed at owner's expense - 22658(a) California Vehicle Code - Fresno Police Department 621-2300." The proposed on-site hydrant shall be equipped with an 8-inch main and a fire flow of 1500 GPM. Fire hydrants and access roads shall be installed, tested and approved, and shall be maintained serviceable prior to and during all phases of development. The 4½-inch outlet shall face the access lane.
11.	Any proposed uses within the Pacific Gas and Electric (PG&E) fee strip and/or easement may include a California Public Utility Commission (CPUC) Section 851 filing.
12.	 The Fresno County Department of Public Works and Planning, Site Plan Review Unit has the following comments: The operational statement indicates the facility will employ up to ten (10) employees; a minimum of five (5) parking stalls shall be required. Any proposed driveway should be a minimum of 24 feet and a maximum of 35 feet in width as approved by the Road Maintenance and Operations Division. If only the driveway is to be paved, the first 100 feet off of the edge of the ultimate right-of-way shall be concrete or asphalt. Any proposed gate that provides initial access to this site shall be set back from the edge of the road right-of-way a minimum of 20 feet or the length of the longest vehicle to enter the site, whichever is greater. A dust palliative should be required on all parking and circulation areas. Outdoor lighting should be hooded and directed away from adjoining streets and properties. All proposed signs require submittal to the Department of Public Works and Planning permits counter to verify compliance with the Zoning Ordinance. Site Plan Review (SPR) should be required to ensure the proposed development's Conditions of Approval for CUP No. 3629 are satisfied, in addition to Zoning standards, traffic circulation, parking, ADA requirements, public safety, and lighting.
13.	All survey monumentation – Property Corners, Section Corners, County benchmarks, Federal benchmarks and triangulation stations, etc. within the subject area shall be preserved in accordance with Section 8771 of the Professional Land Surveyors Act and Section 6730.2 of the Professional Engineers Act.
14.	Use of the sound amplification system shall comply with County of Fresno and City of Fresno noise ordinances.

LOCATION MAP CUP 3629

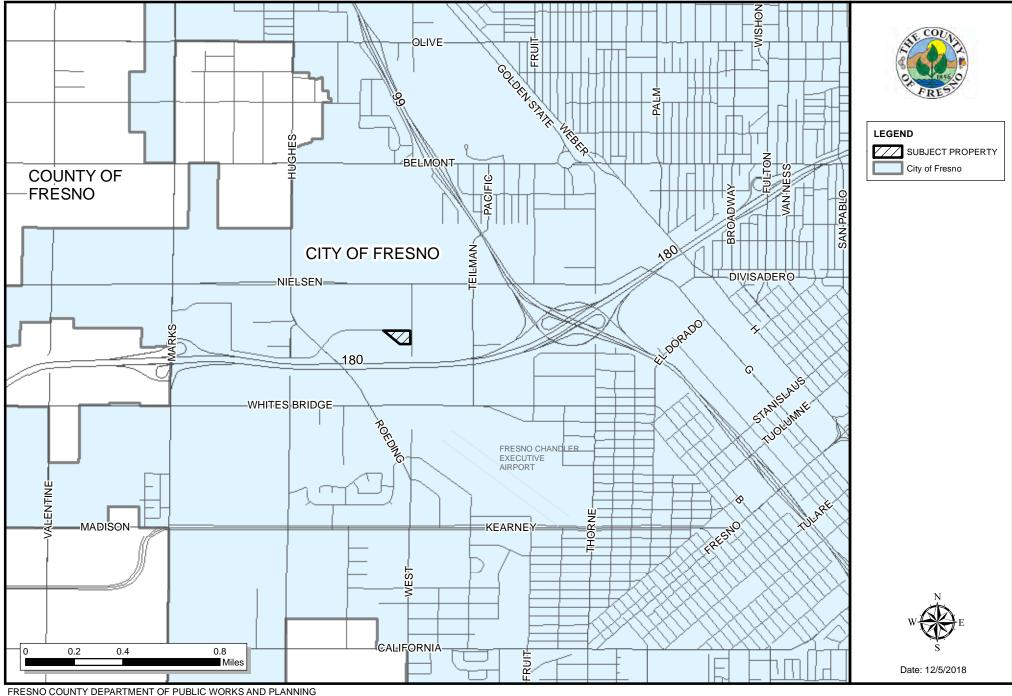
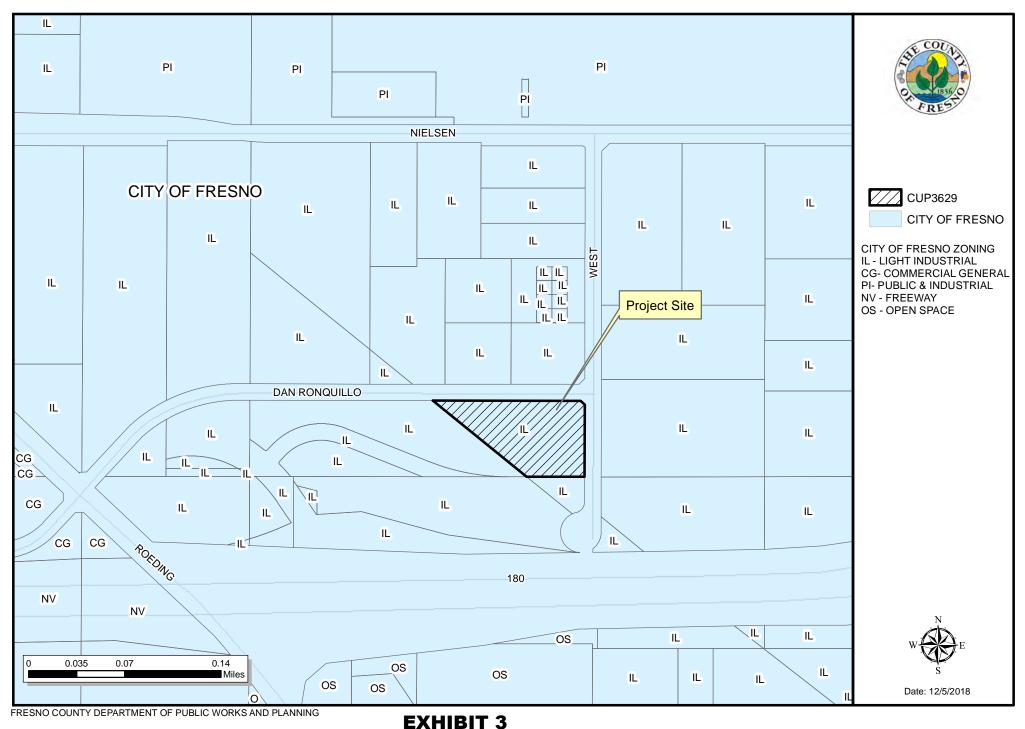


EXHIBIT 2

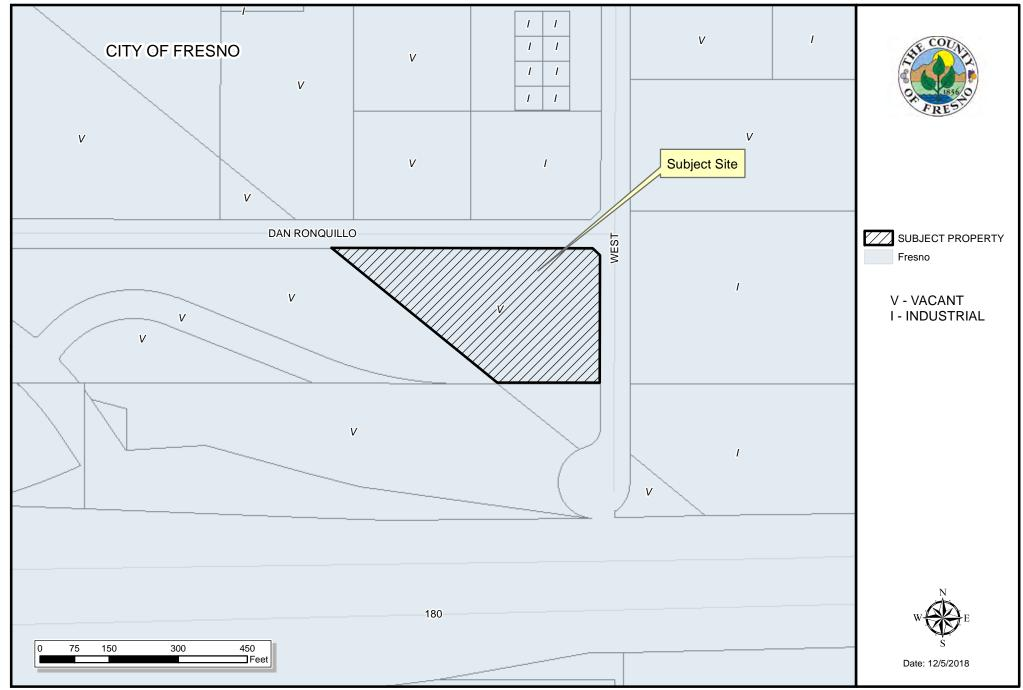
EXISTING ZONING

CUP 3629



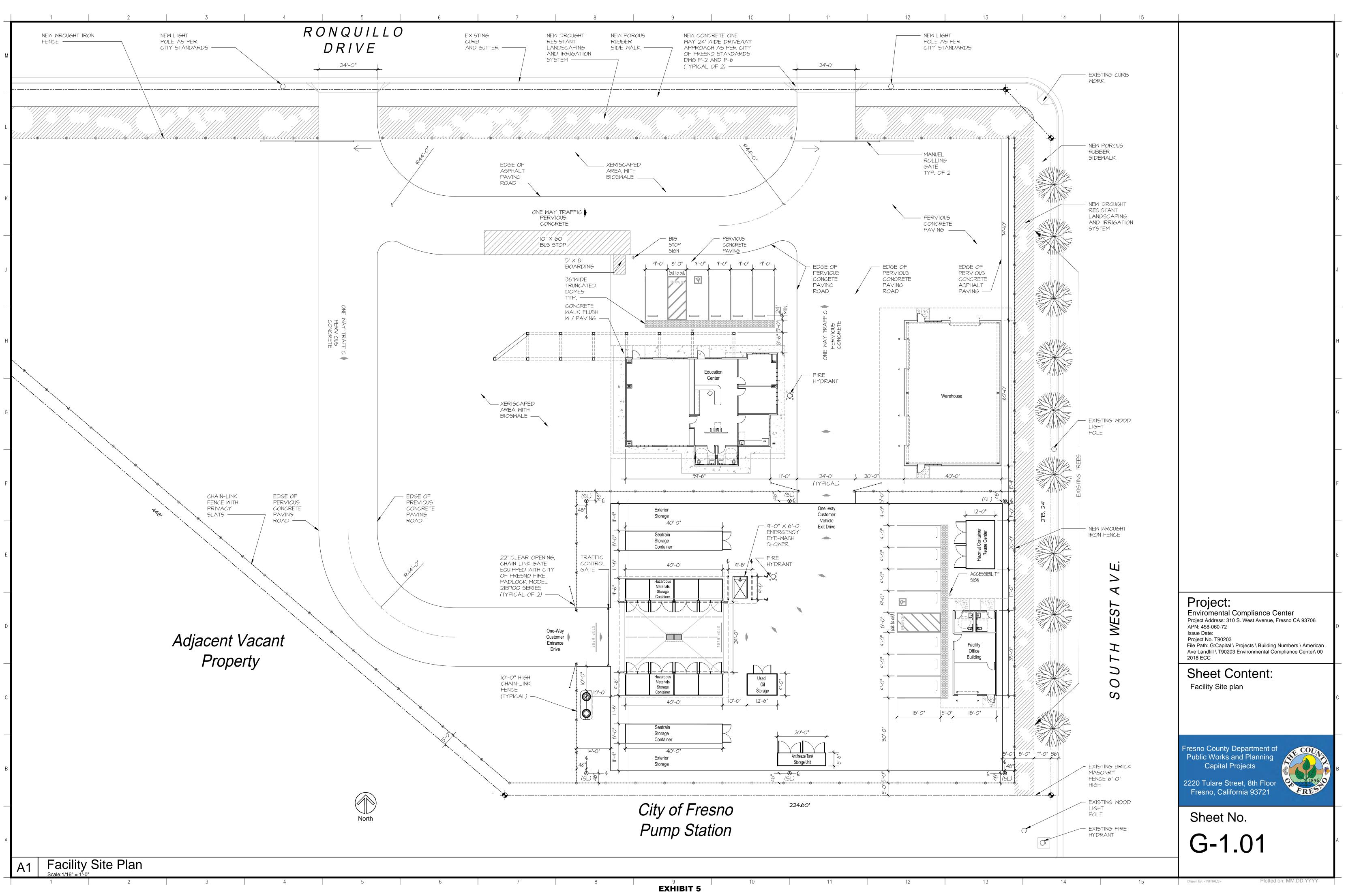
EXISTING LAND USE MAP

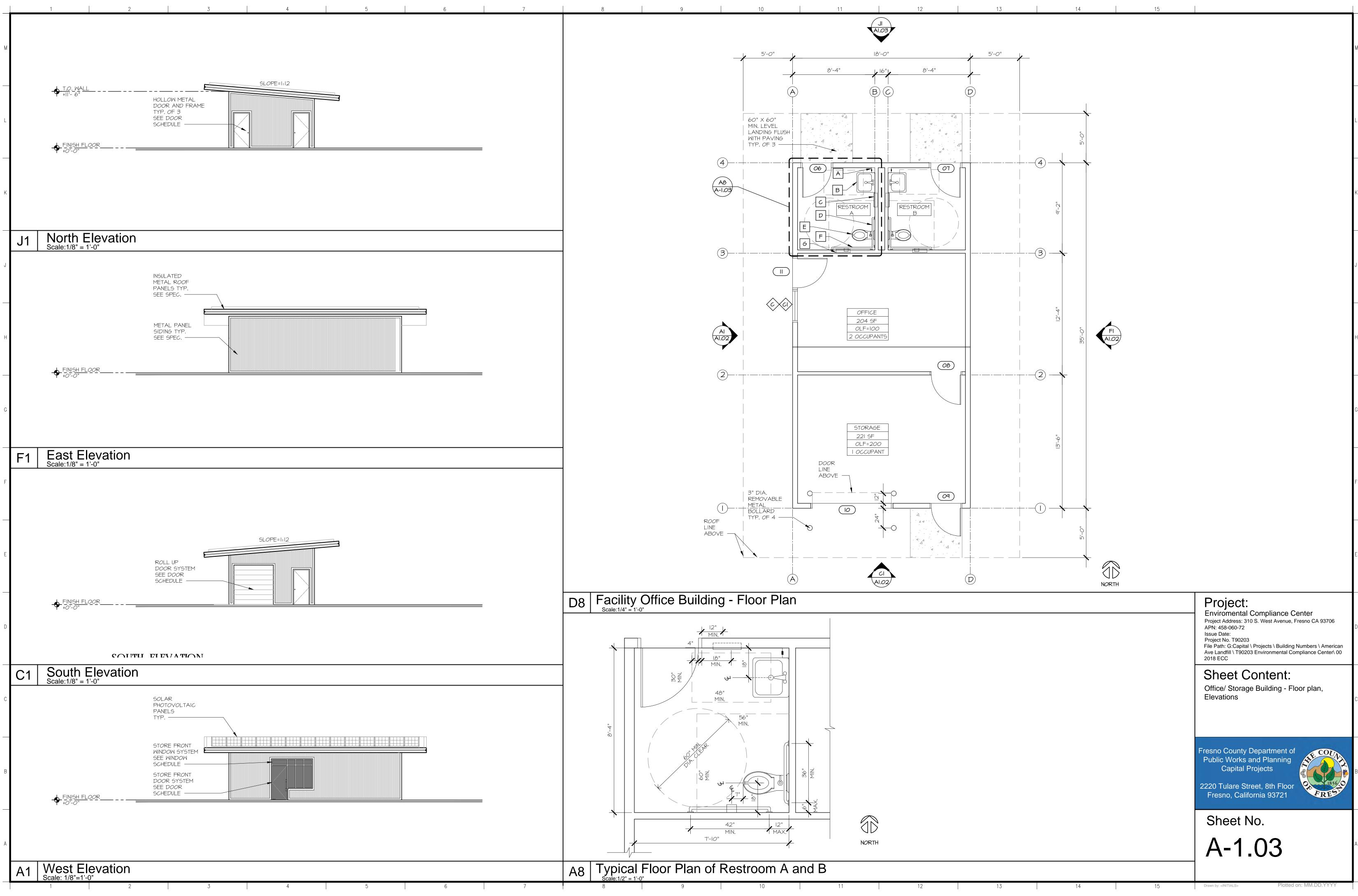
CUP 3629

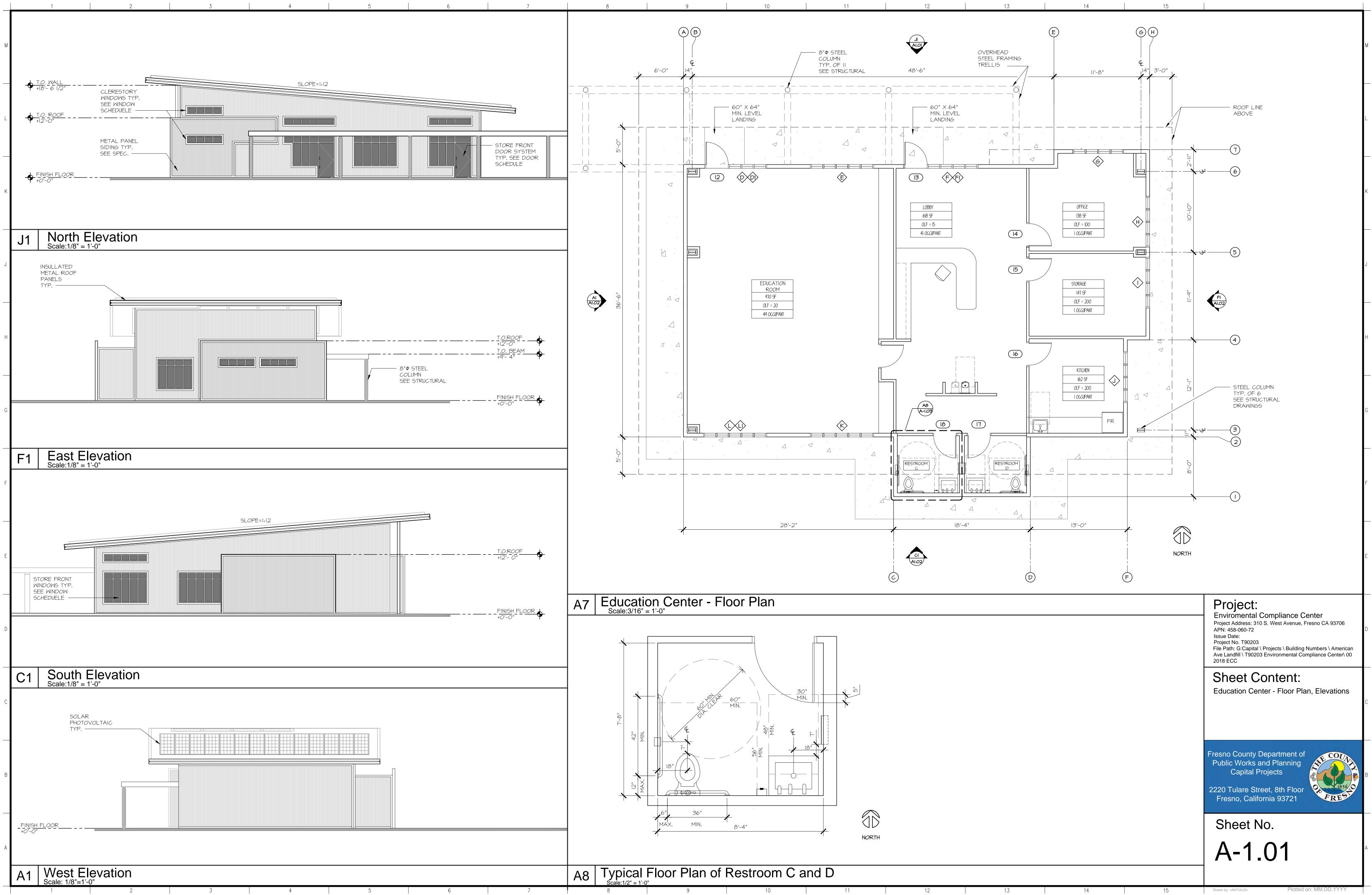


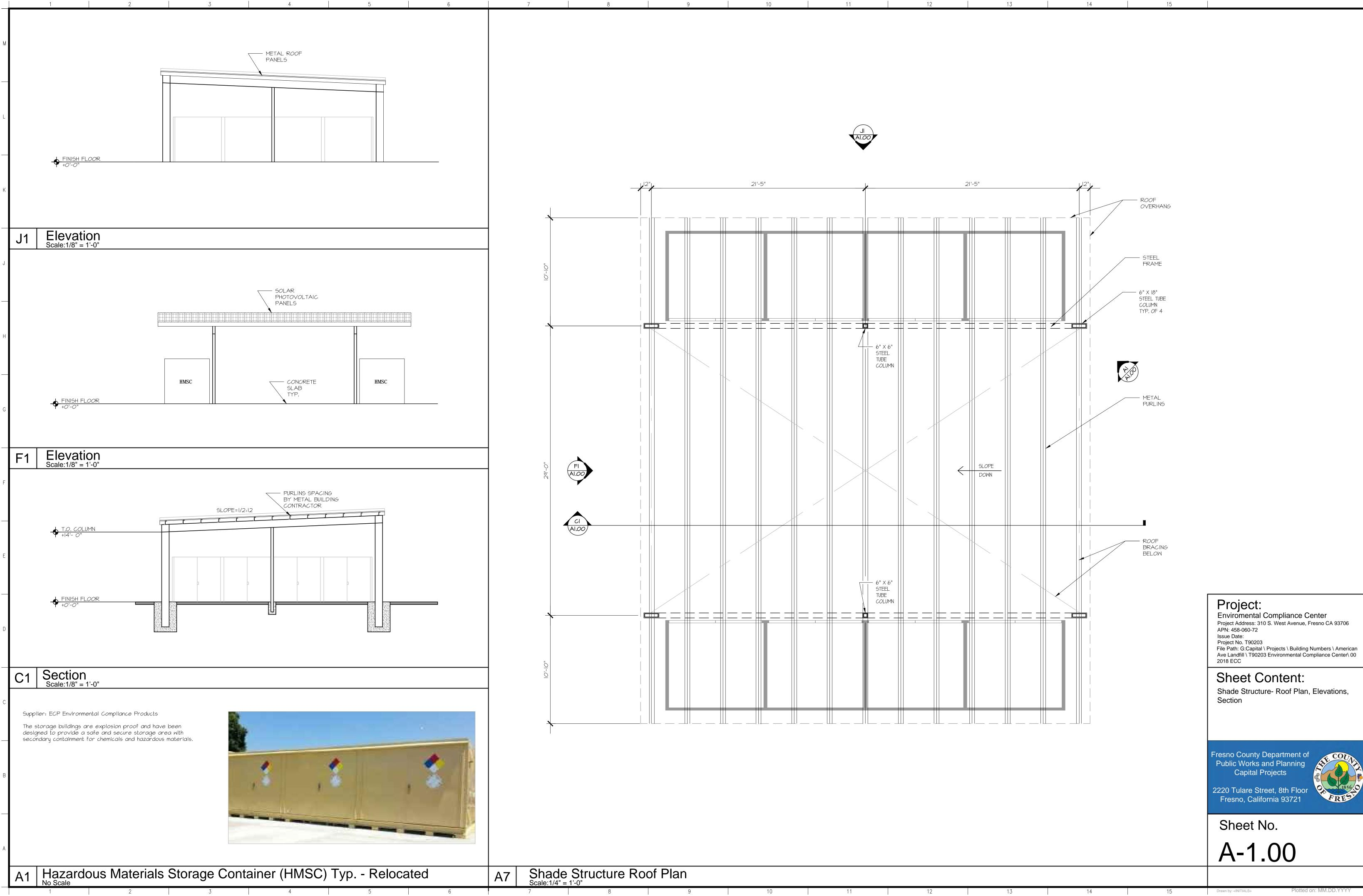
FRESNO COUNTY DEPARTMENT OF PUBLIC WORKS AND PLANNING

EXHIBIT 4



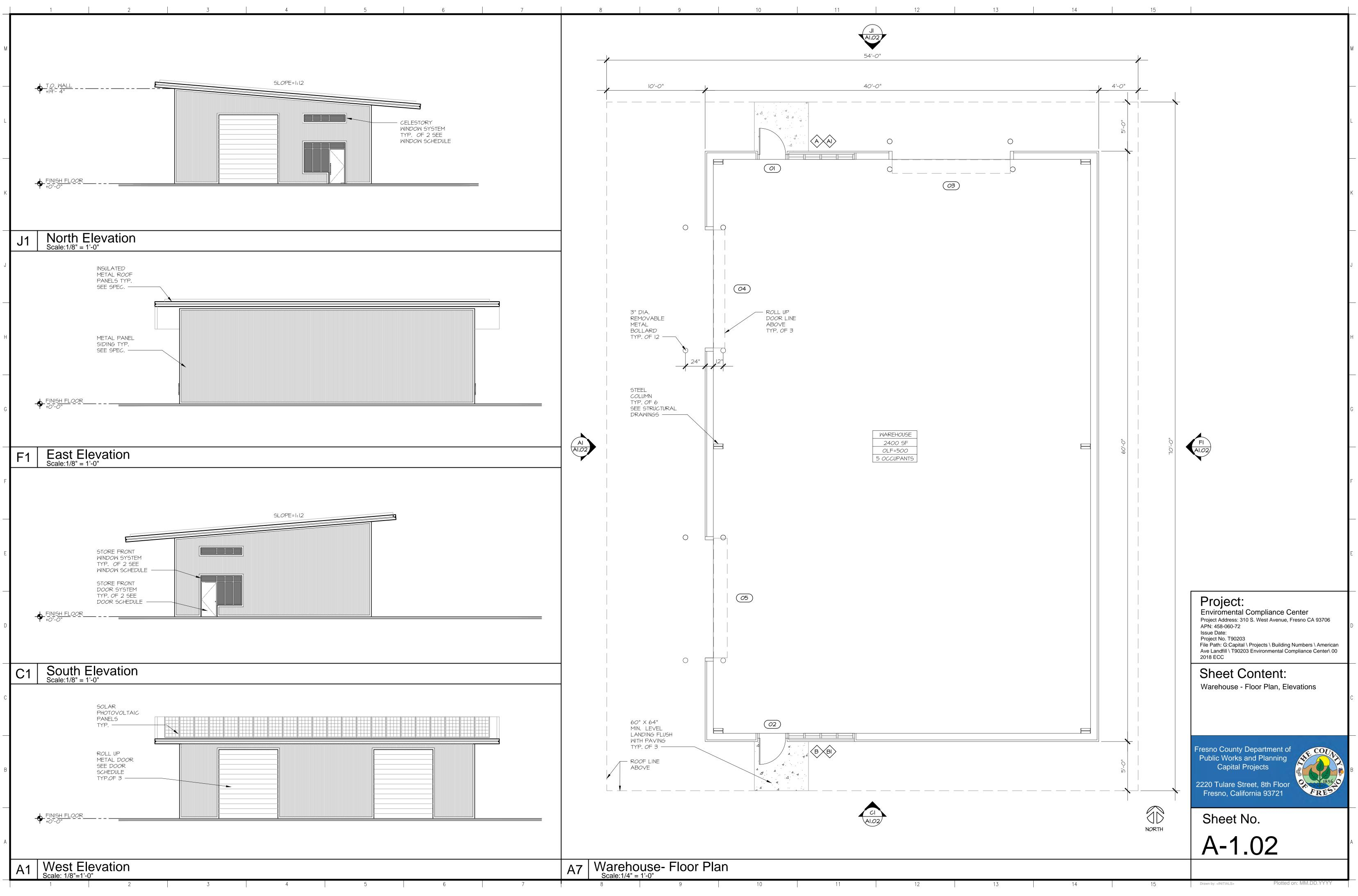






FRE

Plotted on: MM.DD.YYYY



PROJECT DESCRIPTION/OPERATIONAL STATEMENT: SITING, CONSTRUCTION AND OPERATION OF THE PERMANENT REGIONAL ENVIRONMENTAL COMPLIANCE CENTER TO SERVE RESIDENTS OF FRESNO COUNTY

Nature of Proposal/Operation (to be completed by June 2021)

The County of Fresno, proposes to site, construct and operate an approximately 20,000 square foot permanent regional Environmental Compliance Center (Center) within the metropolitan Fresno/Clovis area. The purpose of the Center is to provide a safe and convenient means for Fresno County residents (Residential Participants) and small quantity business generators (Business Participants) to dispose of household waste items not allowed for regular disposal.

These household waste items consist of:

"...small quantities of a variety of materials that are the by-products of the operation and maintenance of a place of residence and which exhibit one or more of the following characteristics: toxicity, ignitability, reactivity and corrosivity." (Health and Safety Code, section 25218)

With few exceptions, the majority of these household waste items accepted at the Center can be found in the average garage, under the kitchen sink, or for sale at a local "home store." The applicable State regulations also allow a business that generates small quantities of these items to utilize this center and participate in some of its programs, if that business is able to qualify as a Conditionally Exempt Small Quantity Generator (limited to generation of 27 gallons or 220 pounds of these materials monthly). For illustrative purposes only, a generic list of some of the most common items managed at the environmental compliance center appears in Table 1.

Table 1

Household Waste Items		Universal Wastes (UW)	
Cleaners & Polishes	Pool chemicals	VCR/DVD players	Printers
Automotive products (including batteries)	Hobby supplies (art supplies, photographic chemicals, etc.)	Household batteries (alkaline& rechargeable)	Compact fluorescent lamps (CFLs)
Paints & related materials	Medical sharps (needles & lancets)	Small electronic appliances	Cell phones & telephones
Thinners & solvents	Aerosol Cans	Fluorescent tubes	Radios
Adhesives	Treated Wood	Fax machines	Televisions
Aerosol products	Waste oil & oil filters	Copy machines	Computer monitors
Pesticides and fertilizers	Small tanks (BBQ gas, extinguishers)	Hair dryers, curling irons	Cordless battery- operated tools

In addition to accepting and managing household waste items brought to the Center by Residential and Business Participants, the Facility will:

- Operate a Reuse Center (for the distribution of useable household products brought to the Center);
- Serve as:
 - o A Certified Used Oil & Automotive Fluids Collection Center
 - A Designated Sharps Collection Point
 - A battery collection point; and
- Participate in the PaintCare Program for the recycling of acceptable paints.

Additionally, a variety of off-site programs will be operated out of the Center, allowing household waste items to be collected and brought back to the Center for consolidation and management. Off-site programs may include, but are not limited to:

- A Door-To-Door (DTD) Program, to serve the homebound and the infirm;
- A Mobile Program, to provide periodic temporary collection events, primarily at locations outside of the Fresno-Clovis Metropolitan Area; and
- A Drop-off Program, utilizing local businesses within Fresno County to collect various types of Universal Waste (UW).

As specified in the applicable regulations, some of the programs described above will be "Full-Service," dealing with all types of household waste items, and some programs will provide "Limited Service," dealing only with UW and/or specific waste streams such as sharps. Additional programs (such as that being developed for recycling solar panels, with an anticipated minimum amount of one pallet of approximately ten (10) panels per pallet accepted per month) may be added as applicable state regulatory requirements change and the county complies accordingly.

No household waste items will be buried at the proposed site; no household waste items will remain on the site when the Center is no longer operational. All household waste items that are brought to the Center will be sorted, consolidated, and shipped out to appropriate management/recycling facilities on a regular basis by properly licensed haulers throughout the life of the Center, in accordance with Title 22, Division 4.5, Chapter 22. The County has budgeted sufficient funds in Org. 9015 to meet State Closure/Financial Assurance Plan (Plan) requirements. The Plan for the Center will regulate and ensure that adequate funding is available for the removal of all household waste items from the Facility at closure.

Proposed Operational Time Limits

The Center is anticipated to operate within the following Hours/Days of Operation:

- Center open 12 months per year; operating Monday Saturday from 7:30 am to 5:00 pm
- Initially open to Residents Saturday from 9 am to 1 pm (except Holiday weekends), however, the days available for residential use will be amended as the participation level increases; open for Small Businesses on Friday and Saturday by scheduled appointment only, as with the residential program, as participation increases, the days available for use by Business Participants will be amended.

Number of Customers/Participants

At the current Center, the majority of program participants (Off-Site Participants) rarely visit the Center because of the large distance from the Fresno/Clovis Metropolitan Area. Their household waste items - mostly UW is collected at off-site locations throughout the County and transported to the Center by staff (Local Network Sites). Several factors unique to this Center are reflected in the Participant Count projections provided in Table 2. These factors include:

Participant Counts										
Participant Type	Mon	Tues	Wed	Thurs	Fri	Sat	Annual Total	Weekly Average		
Currently										
Residential	0	0	0	0	0	30-40	1,732	~35		
Business	0	0	0	0	0-1	0	26	~0.5		
Total Customers	0	0	0	0	26	1732	1,758	~35.5		
Projected By 2025										
Residential	~10	~20	~20	~30	~30	~50	~8,000	~160		
Business	~2	~2	~2	~2	~2	0	~500	~10		
Total Customers	600	~1,100	~1,100	~1,600	~1600	~2,500	~8,500	~170		

Table 2

Visitors

From time to time individuals and small groups of people (Visitors) may be granted access to participate in a variety of outreach, educational and/or training programs, including an occasional Center tour or committee meeting, by appointment only, during normal operating hours. The number of visitors is anticipated to average no more than 25 individual guests on any day of the week. One or two groups of 10 to 25 visitors each could be accommodated by appointment.

It is anticipated these visitors will utilize passenger vehicles (cars and small trucks) to access the site. A school group may utilize the Conference Education Center and travel via school bus. Personnel from fire, health and police departments may occasionally access the site at any time for inspections or enforcement-related reasons, and/or to dispose of household waste items collected in the line of duty.

Number of Employees

The current Center contracts approximately four personnel (Facility Staff) to manage and staff the Facility (including the Reuse Center) and to collect from the Local Network (e.g., DTD, Mobile Event, Drop-off Programs and Sharps Collection). Center Staff will be scheduled to work within the proposed operational time limits described in Section 2. Subject to changes in customer demand, it is anticipated that initially, there will be one "full-time" (eight hours a day) employee, working five days per week, throughout the year and three part-time employees, working hours and days as needed. At full capacity, there may be as many as ten (10) employees, some working full-time and others part-time weekly throughout the year. There will be no on-site live-in caretaker.

Service and Delivery Vehicles

It is anticipated that the Primary Hauler will come to the Center in a large tractor-trailer an estimated twelve times per year (e.g., one truck pick-up per month) during the first year the Center is fully operational. The number of visits required could increase to two to three times that amount over the next five years in order to remove the material from the site as required. Certain service and maintenance vehicles will make periodic site visits, anticipated to be less than 2 to 3 vehicles monthly.

Site Access

The Center will be designed for public traffic flow, allowing queuing of approximately 10 to 20 vehicles on-site, with the collection area able to service two or more vehicles at a time. In addition, the bulk of the Facility's traffic will initially be confined to Saturdays, which is a relatively slow day for most industrial businesses. Participants will take a paved drive with signage, drive through the open Entrance Gate that will take them directly to the Center. Upon reaching the Center, Participants will pull up onto the concrete pad to the designated Unloading and Collection area where staff will unload their household waste items. Participants must remain in their vehicles when dropping off their household waste items. After staff remove the materials, vehicles will proceed past the Reuse Center and exit out from the Center on the paved Exit Drive and through the Exit Gate. Participants visiting the Reuse Center shall be required to park in the designated parking spaces provided, then exit via the drive to the Exit Gate.

Visitors to the Conference/Education Center will access that building using the bypass lane that does not enter the Environmental Compliance Center's household waste handling area. Visits will be limited to Monday through Saturday by appointment only,

Parking

Approximately nine (9) standard and one (1) handicap accessible parking space(s) are anticipated to be provided in the Environmental Compliance Center household waste handling facility. During Center Hours, parking will be used by Center Staff and by Participants wishing to visit the Reuse Center. Service providers, vendors and Haulers will load and unload their vehicles in the covered Unloading and Collection area during normal operating hours.

Visitors to the Conference/Education Center will park in the parking area in front of the Conference Center or on the street. The parking area for the Conference Center will consist of approximately five (5) standard and one (1) handicap accessible parking space. Students arriving by school bus will disembark from the bus and get back on the bus at the bus loading/unloading area of the bypass drive, after which the bus driver will park the bus on the street adjacent to the Conference/Education Center, or depart from the area.

No Products Produced or Sold

The primary function of the Center is to collect and properly manage household waste items generated by residents of Fresno County for shipping and proper recycling/disposal at an offsite approved facility. No products will be produced or sold at the site. No processing will be undertaken, although materials collected (and/or their containers) will be separated, consolidated, packaged, and/or similarly handled to make them more manageable, reusable or recyclable. Whenever practical, items including, but not limited to, packaging, cardboard boxes, empty containers, and office paper that may be generated at the site will be consolidated and sent to a recycling facility/program.

Residential household waste items shall be collected from Residential Participants at no charge. Conditionally Exempt Small Quantity Generator (CESQG) Waste will be collected from Business Participants (appointment required) during normal operating hours. Business Participants shall be required to reimburse the Center Operator for the cost of recycling/disposal at the rates specified in the Consultant Agreement. The Primary Subcontractor shall provide free cost estimates to Business Participants.

Major Equipment, Materials and Supplies

Minor equipment at the Center shall include, but not be limited to a forklift and pallet jacks, collection carts, small power tools, shop vacuum, and a small commercial scale. Appropriate storage units will be provided for items such as hand tools, solid waste, UW, recyclables and supplies, including but not limited to personal protective gear, cleaning equipment, packaging materials, storage boxes/drums, wiping cloths, brooms and absorbent. Paper goods and hand soap serving the toilet and hand wash sink shall be scheduled for restocking weekly or sooner as needed.

Specific major on-site equipment is anticipated to include, but not be limited to (sizing and number of units are anticipated at initial opening of the Center):

- Two (2) 8'-0" x 40'-0" ISO (Seatrain) storage units to store E-Waste and Universal waste, not to exceed four (4) units at full capacity
- One (1) 500 gallon used oil storage tank with secondary containment (Not to exceed 2 at full capacity)
- One (1) 300 gallon antifreeze storage tank with secondary containment (Not to exceed 2 at full capacity)
- Several transportable items such as two (2) roll-off bins for trash and recycling, and multiple pallets or crates for packaged e-waste (these will be placed inside the ISO containers for storage until pick up by the authorized hauler)
- One (1) 6' x 4' Automobile Battery storage unit, not to exceed four(4) at full capacity
- One (1) emergency eye wash/shower station, not to exceed two (2) at full capacity
- One Oil Filter Crusher, not to exceed two (2) at full capacity

Noise, Glare, Dust and Odors

Given the size and nature of the Center, it is unlikely that the small increase in noise, glare, dust and odors due to Center operations will reach detectable levels beyond the perimeter of the Center.

Noise - The primary activities to take place at the Center (collection, consolidation and storage) are not inherently noisy. Some of the noise will be attributable to the use of hand tools (e.g., impact wrenches, rubber hammers) and the forklift. However, this noise is anticipated to be intermittent and of relatively short duration. Traffic noise associated with the arrival and departure of the estimated Participant vehicles during Business Hours should not be significant. Periodically, service providers, regulatory agencies and/or Visitors vehicles may enter the Center. Congestion, emissions, noise and odors should not be an issue given the small number

of such vehicles.

Dust - None of the proposed activities associated with the Center are anticipated to increase the generation of dust. Household waste items handling protocols to be used at the Center are designed to prevent the disbursement of friable materials. Absorbents used are designed to be as dust-free as possible. Given that most of the Center's area is paved and covered, this project should result in an overall reduction rather than any increase in the potential for dust creation.

Landscaped areas will be covered with mulch made from recycled materials to allow water penetration and dust control to unpaved areas.

Glare - Center pole mounted security and fluorescent or LED task lighting shall be hooded and directed toward the interior of the Center to shield light from neighboring properties and roads.

Odor - Center operating procedures require most packages to <u>not</u> be opened. Oil-based and latex paint, as well as other materials, will <u>not</u> be opened or consolidated on site. No organic material other than small amounts of treated wood will be collected. Therefore air and odor emissions associated with this project should be well below regulatory limits, as well as undetectable by neighbors and any sensitive receptors in the area.

Generation of Liquid and Solid Wastes

Liquid Wastes - All liquid waste generated at this Center shall be collected and contained within underground containment tanks and vaults. The toilet will be connected to the sanitary sewer system. Discharged emergency eye wash/shower liquid shall be diverted to the onsite underground tank. A licensed contractor, under contract with the County of Fresno, shall conduct pumping of all underground tanks and vaults. Water shall not be used for managing the household waste items. All program-related clean up is conducted with absorbents and wiping cloths, which are then placed in a container and sealed, then incorporated with the household waste items and transported to appropriate off-site management facilities or programs.

Precipitation - All waste handling activities shall occur either within a storage module equipped with secondary containment devices or beneath the Center roof. The storage units and the roof protect the household waste items from exposure to the elements, as it is unloaded and sorted, as well as for all stored materials and equipment. With potential contaminants protected and all spills quickly contained and remediated, rainwater will not "take-on" contaminants from the Center. Rain gutters on buildings will redirect rainwater away from structures and toward the bioswale and other rain catchment features. The site will be graded to allow for any remaining rainwater to run off toward the storm drain located on West Avenue. Landscaping will include a bioswale to collect and remediate rainwater runoff.

Solid Waste - Solid waste may be generated while collecting household waste items from the public, including empty boxes, buckets, containers and bags. In addition, empty oil and antifreeze containers will be added to the solid waste as Center staff will be bulking these items directly into above-ground storage tanks. Solid waste designated for disposal will be placed into one or two small debris boxes on site for subsequent periodic disposal by the private solid waste hauler that serves the Center. Empty boxes along with small quantities of office paper, plastic bottles and cans, deemed recyclable, will be collected in a separate debris box for recycling.

Water

Water for the Center shall be supplied to the site from the City's existing water service. Approximate water usage is estimated to be 100 gallons per week initially, increasing to up to 400 gallons per week at full capacity.

Advertising and Signage

Signage identifying the Center, along with directional and informational signage as required by law and as needed to ensure that Participants have a safe, and productive experience will be posted. The placement of directional signage is anticipated to be at the main entrance, and adjacent access roads. Additional needed signs will be placed within the site to meet various regulatory and logistic requirements (e.g., "No Smoking", "Stay in your vehicle", "Keep Right"). All signage shall be designed and placed in such a manner as to comply with all applicable regulatory and development standards. Pavement marking signs will assist in Participant traffic control

Building signage will indicate individual buildings such as the Conference & Education Center, the Environmental Compliance Center (Household Hazardous Waste Collection Area), etc.

Existing Structures

Currently, there are no structures on the site. The site consists of ungraded, unimproved land.

Proposed Structures

All new structures within the Facility are planned to be permanent modular structures except as noted below. Temporary structures will be removed at the time of Center Closure. New structures within the Center are anticipated as follows (sizing and number of units are estimated for time of opening):

- One (1) 20' x 34' permanent modular office equipped with electrical power, lighting and electrical heating/cooling air conditioner unit and 2 ADA unisex restrooms and a storage room. Photovoltaic modules will be located on the roof to generate electricity for the facility during daylight hours.
- Two (2) 8'-0" x 40'-0" Hazardous Materials storage containers equipped with explosion relief panels, dry chemical fire suppression system, interior lighting and secondary containment system. An approved Alarm Company under contract with the County of Fresno shall monitor the dry chemical fire suppression system. These two Storage Units will be transferred from the American Avenue Household Hazardous Waste Collection Facility. Additional future units will be new at time of purchase as needed. Not to exceed 4 at full capacity.
- One new (1) 13'-6" x 10'-0" Hazardous Materials storage unit for collection and storage of used automotive oil (to hold 500 gallon used oil tank listed in Equipment section on page 5) and one (1) 8' x 20' Hazardous Materials storage unit to hold a 300-gallon antifreeze tank as listed in the Equipment section on Page 5. The anti-freeze storage unit will be transferred from the American Avenue HHW Collection facility. Any additional storage units will be purchased new as needed. These storage units are considered temporary mobile modular units. Not to exceed 2 of each at full capacity.
- One (1) new temporary mobile modular 12'-0" x 20'-0" Reuse Center hazardous materials container equipped with explosion relief panels, dry chemical fire suppression system, interior lighting and secondary containment system. An

approved Alarm Company under contract with the County of Fresno shall monitor the dry chemical fire suppression system. Not to exceed 2 containers at full capacity.

• One new (1) 45'-0" x 50'-0" permanent metal roof equipped with skylights, fluorescent task lighting, and a fire suppression system serving the Unloading and Collection area. Photovoltaic modules will be located on the roof to generate electricity for the facility during daylight hours.

Modular Conference/Education Center

A permanent modular building of approximately 36' x 60' will be added to the site and placed on an appropriately sized concrete pad, and utilities routed to this structure. This building will serve as a Conference and Education Center for meetings and Group Education such as high school field trips, etc. Additional parking and driveway access will be included in the site plan. Photovoltaic modules will be located on the roof to generate electricity for the facility during daylight hours.

Visitors to the Conference/Education Center will park in the parking area in front of the Conference Center or on the street. The parking area for the Conference Center will consist of approximately five (5) standard and one (1) handicap accessible parking space. Students arriving by school bus will disembark from the bus and get back on at the bus at the loading/unloading area of the bypass drive, after which the bus driver will park the bus on the street adjacent to the Conference/Education Center, or depart from the area.

The Conference/Education Center will be designed to seat up to 48 visitors, for educational presentations and Environmental Compliance –related conference meetings and events. Most educational presentations and events will be directed to local students and school groups.

Conference/Education Center will be limited to days and times outside of normal HHW drop-off hours.

Storage Warehouse Building

After the Modular Conference/Education Center has been completed, a permanent modular metal storage warehouse building of approximately 40' x 60' will be added to the site with an appropriately sized concrete pad with grading and drainage to an underground 1,500 gallon sump tank. The Storage Warehouse will include two man doors and three roll-up doors to accommodate loading and unloading of hauler/supplier trucks, and access by employees and forklift. It will also include a fire suppression system, alarm system and surveillance cameras. Photovoltaic modules will be located on the roof to generate electricity for the facility during daylight hours.

Outdoor Lighting and Sound Amplification

Lighting - The Center is anticipated to have approximately ten - 20-foot high pole-mounted photocell-controlled 2-stage LED security lights spaced evenly around the Center perimeter. Photocell activated fluorescent or LED lighting fixtures are anticipated to be provided below the roofed area. Fluorescent task lighting is anticipated to be located above the emergency eye wash/shower. All lighting is anticipated to be hooded to direct the light down and away from

adjacent properties and roadways. All lighting shall conform to California Energy Efficiency Standards for outdoor lighting.

Sound Amplification - An outdoor public address sound amplification system shall be installed at the Center to address Participants and Visitors when needed. In most cases, Participants will be addressed individually by staff members without the use of the amplification system. Staff members will communicate with each other and outside the Center via cell phones or handheld radios.

Landscaping and Fencing

Landscaping will be designed to integrate with neighborhood landscape standards and will be water efficient. Landscaping will include a bioswale to collect and remediate rainwater runoff. The perimeter of the entire property, minus twenty-foot setbacks from the streets, will be fenced and have two (2) slide gates, one for the entrance from the street and one for the exit. The perimeter of the Environmental Compliance Center household waste handling area is anticipated to be enclosed with a galvanized, 8-foot high chain-link fence equipped with three strands of barbed wire (total approximately 10 feet high). The fence is also anticipated to have a pair of 8-foot chain link rolling gates at the Customer Entrance and a pair of 8-foot chain link rolling gates at the Center. The exit gate will serve as a delivery/transport truck entrance/exit on non-customer use days. All gates shall be wide enough to accommodate a 22-foot wide opening when fully opened.

At Center Closure, all temporary structures, underground tanks and utilities shall be dismantled and removed from the site. Abandoned paved roads, onsite paved areas and demolished concrete slabs shall be hauled away and recycled. Testing of the abandoned site for soil contamination will be conducted to confirm the abandoned site area is free of Center-generated contaminates.

Additional Information

The definitions, regulations and detection thresholds pertaining to hazardous household waste items are constantly being revised by a variety of regulatory agencies. The Center does not intend to be limited to managing only those items in Table 1. Nor does the Center have any obligation to accept every item as defined. For example, the Center will not accept radioactive or explosive material. Only small cylinders of compressed gases, such as those used for barbecues or camp stoves, and fire extinguishers, will be accepted. Items such as ammunition and fireworks are directed to law enforcement for management elsewhere. Small quantities of treated wood waste (e.g., railroad ties, utility poles) may be accepted from Participants who abide by all current regulations applicable to this waste stream. The Center will ONLY accept household waste items that are manageable by the Center staff. The required Operations/Emergency Plan will provide detailed information on how the Center will manage both acceptable and unacceptable waste streams, including but not limited to procedures for initiating tracking of any items turned away.

Household waste items brought to the Center by each Participant will be limited to household quantities. Health and Safety Codes limit County Residential Participants from transporting more than 15 gallons or 125 pounds of these materials to the Center from their place of residence. Business Participants, also known as Conditional Exempt Small Quantity Generators or CESQGs, are limited to bringing 27 gallons or 220 pounds of these materials

from their place of business on a monthly basis. Large commercial or industrial generators of these materials are prohibited from using this Center. The Center will accept small quantities of abandoned household waste items brought for management by "first responders," such as the County Public Health Department, as well as fire and police personnel.

Residents dropping off household waste items at the Center are required to remain in their vehicles. Acceptable materials are removed from vehicles by Center staff within the roof-covered Staging Area, transferred to the sorting area within the material storage units, sorted, and then appropriately packaged into Department of Transportation (DOT) approved shipping containers.

Most of the household waste items collected will be stored in the original containers unless the container is found to be unsound or leaking. This method allows for tertiary storage of the container contents within the packing drum and modular unit providing additional levels of security.

Waste oil and used antifreeze will be directly bulked appropriately into large capacity containers located inside a regulated materials container, equipped with secondary containment. These bulk wastes will be stored until the volume approaches maximum capacity, at which time transportation to the appropriate reclamation collection facility will be arranged using a licensed hauler.

Home-generated sharps will also be accepted in approved containers. Staff will subsequently place the sharps containers inside a medical waste container. When full, they will be transported by a Medical Waste Transporter to an appropriate certified management facility.

A key element to operating a cost-effective collection program is maximizing the reuse of these household waste items. Materials eligible for reuse by the public includes, but is not limited to paint, fertilizer, household cleaners, stain, varnish, automotive products, garden products and aerosol products at least half full with an operating nozzle. Reusability of a product will be determined by the Center staff and will depend upon factors such as age, amount of product remaining, potential hazard and demand. Items selected will be in the original container with readable labels and judged by the staff to be uncontaminated. All participants electing to take reuse materials will be required to sign a waiver of liability. Items brought to the Center, which are suitable for reuse, will be placed in the prefabricated modular material storage unit designated as the Reuse Center. Under the direct supervision of staff, Participants will be allowed to select items to take home from the Reuse Center during Business Hours.

The Center will store household waste items on site until enough is collected to warrant pick-up by the certified hauler. As soon as enough household waste items have been accumulated to warrant a pick-up, it will be removed from the Facility by an appropriate Hauler. Most waste streams will be removed once a month. However, no specific unit of these materials is allowed to remain on site more than one year (without special dispensation from the local enforcement agency).

It is anticipated that On-site Participants will bring the bulk of the household waste items directly to the Center. In addition, household waste items managed at off-site locations, which are brought to the Local Network Sites by the public, will be transported to the Center by staff for consolidation, storage and management.

Security of the Center is addressed in multiple ways. When closed, the Center will be monitored by an alarm/surveillance system. An eight-foot high chain link fence, topped with

barbwire will surround the Center itself. There will be perimeter lighting to facilitate surveillance after hours. The storage units on-site are constructed of reinforced steel and are secured at all times with an appropriate security-locking device when Center staff is not present.

Day-to-day operations of the Center will be subcontracted (Primary Subcontractor). Besides collecting, identifying, sorting, consolidating, packing, tracking and reporting the household waste items, the Primary Subcontractor will be responsible for maintaining a contract with a licensed management company (Hauler) to collect the household waste items from the Center and take it to approved/permitted facilities for management. The Hauler is anticipated to provide service at least once a month. Frequency of service will increase as needed. (Please note that the Primary Subcontractor must have the ability to request service from the Hauler as frequently as needed, in order to remove the manifested material from the Facility as required by law.) The initial Primary Subcontractor shall be Stericycle, Inc., who currently operates the American Avenue Permanent Regional Facility, its associated off-site programs, and the Local Network Program, as well as similar programs for various jurisdictions throughout California. Stericycle currently utilizes its own vehicles to remove the household waste items to approved/permitted recycling and appropriate management facilities.

The County of Fresno has operated the Permanent Regional HHW Facility at the American Avenue landfill for 4 years without any accidents or incidents to date. The distance from county residents, approximately 25 miles west of the Fresno County population center, has been prohibitive to resident participation. That site will no longer be available for use by this facility (the landfill needs the site for solid waste disposal). For these reasons, the County of Fresno and the 15 incorporated cities within the county are looking to site, build and operate an Environmental Compliance Center within the Fresno area, where the majority of the County population resides. This will provide a safe and convenient place for residents and small businesses to bring their Household Waste items for proper handling, storage, and shipping out for proper disposal.

Our statistics for 2017 were as follows: Annual Participants: Annual Facility weight collected: Annual Event weight collected: Total Annual weight collected:

1,732 residents 164,005 lbs. 93,753 lbs. 257,758 lbs.

26 businesses

The statistics for the future at the new site are anticipated to increase over time, doubling within the first one to three years of operation.

Anticipated participation by 2025: Annual Participants: Annual Center weight collected: Annual Event weight collected: Total Annual weight collected:

5,000 residents 500,000 lbs. 100,000 lbs. 600,000 lbs. 75 businesses



County of Fresno

DEPARTMENT OF PUBLIC WORKS AND PLANNING STEVEN E. WHITE, DIRECTOR

EVALUATION OF ENVIRONMENTAL IMPACTS

APPLICANT: County of Fresno

APPLICATION NOS.: Initial Study Application No. 7561 and Unclassified Condition Use Permit Application No. 3629

- DESCRIPTION: Allow a County of Fresno operated Regional Environmental Compliance Center (Solid Waste Transfer Station), with modular office, sanitary facilities, collection structure, and hazardous materials storage containers on 2.67 acres of County-owned property in the City of Fresno's IL (Light Industrial) Zone District.
- LOCATION: The project site is located on the southwest corner of Dan Ronquillo Drive and S. West Avenue, within the city limits of the City of Fresno (310 S. West Avenue, Fresno) (SUP. DIST. 1) (APN 458-060-72).

I. AESTHETICS

Except as provided in Public Resources Code Section 21099, would the project:

- A. Have a substantial adverse effect on a scenic vista; or
- B. Substantially damage scenic resources, including, but not limited to, trees, rock outcroppings, and historic buildings within a state scenic highway?

FINDING: NO IMPACT:

The project site is located in an industrial area which is urbanizing with industrial uses, but still has several vacant parcels. The site is not located in an area that has been designated as a scenic vista. Dan Ronquillo Drive, which provides access to the site is not a scenic drive. Roads with a potential to view the site include S. West Avenue and SR 180, which are not designated scenic drives or highways. There are no scenic resources in the area.

C. In non-urbanized areas, substantially degrade the existing visual character or quality of public views of the site and its surroundings? (Public views are those that are experienced from publicly accessible vantage point). If the project is in an urbanized area, would the project conflict with applicable zoning and other regulations governing scenic quality?

DEVELOPMENT SERVICES AND CAPITAL PROJECTS DIVISION 2220 Tulare Street, Sixth Floor / Fresno, California 93721 / Phone (559) 600-4497 / 600-4022 / 600-4540 / FAX 600-4200 The County of Fresno is an Equal Employment Opportunity Employer

EXHIBIT 7

FINDING: LESS THAN SIGNIFICANT IMPACT:

The project site is located in an industrial area which is urbanizing with industrial uses, but still has several vacant parcels. Parcels surrounding the site are zoned Light Industrial. There is a mattress factory directly to the east, a rubber company to the north, and a municipal well site to the south. The parcel directly to the west is vacant. Review of the project elevations show that the design of the facility will be compatible with adjacent structures. Therefore, there is a less than significant impact to the visual character of this industrial area and the proposed project will not conflict with zoning or other regulations governing scenic quality.

D. Create a new source of substantial light or glare which would adversely affect day or nighttime views in the area?

FINDING: LESS THAN SIGNIFICANT IMPACT WITH MITIGATION INCORPORATED:

The installation of site security lighting and streetlights may increase the amount of glare in the area, but this will have a reduced impact because the site is not near a residential area and already has streetlights installed. However, in order to reduce any lighting and glare impact resulting from this proposal, a Mitigation Measure would require that all outdoor lighting shall be hooded and directed to not shine toward adjacent properties and public streets. With implementation of this measure, impact associated with new sources of light would be less than significant.

* <u>Mitigation Measure(s)</u>

1. All outdoor lighting shall be hooded and directed so as not to shine toward adjacent properties and public streets.

II. AGRICULTURAL AND FORESTRY RESOURCES

In determining whether impacts to agricultural resources are significant environmental effects, lead agencies may refer to the California Agricultural Land Evaluation and Site Assessment Model (1997) prepared by the California Dept. of Conservation as an optional model to use in assessing impacts on agriculture and farmland. In determining whether impacts to forest resources, including timberland, are significant environmental effects, lead agencies may refer to information compiled by the California Department of Forestry and Fire Protection regarding the state's inventory of forest land, including the Forest and Range Assessment Project and the Forest Legacy Assessment project; and forest carbon measurement methodology in Forest Protocols adopted by the California Air Resources Board. Would the project:

- A. Convert Prime Farmland, Unique Farmland, or Farmland of Statewide Importance, as shown on the maps prepared pursuant to the Farmland Mapping and Monitoring Program of the California Resources Agency, to non-agricultural use; or
- B. Conflict with existing zoning for agricultural use, or a Williamson Act Contract; or

- C. Conflict with existing zoning for forest land, timberland or timberland zoned Timberland Production; or
- D. Result in the loss of forest land or conversion of forest land to non-forest use; or
- E. Involve other changes in the existing environment which, due to their location or nature, could result in conversion of Farmland to non-agricultural use or conversion of forest land to non-forest use?

FINDING: NO IMPACT:

The project site is located in an industrial park in the City of Fresno and the land is vacant. The subject parcel is not restricted under a Williamson Act Contract. The California Important Farmlands Map (2016) designates land on the subject parcel as farmland of local importance; however, the site is located in an industrial park, which is being developed with light industrial uses and the surrounding land is designated developed.

III. AIR QUALITY

Where available, the significance criteria established by the applicable air quality management district or air pollution control district may be relied upon to make the following determinations. Would the project:

- A. Conflict with or obstruct implementation of the applicable Air Quality Plan; or
- B. Result in a cumulatively considerable net increase of any criteria pollutant for which the project region is non-attainment under an applicable federal or state ambient air quality standard; or
- C. Would the project result in a cumulatively considerable net increase of any criteria pollutant for which the project region is non-attainment under a Federal or State ambient air quality standard; or
- D. Expose sensitive receptors to substantial pollutant concentrations; or
- E. Result in other emissions (such as those leading to odors) adversely affecting a substantial number of people?

FINDING: LESS THAN SIGNIFICANT IMPACT:

The County of Fresno is considered a non-attainment region for the following pollutants: one-hour ozone (state standard); eight-hour ozone (state and federal); Particulate Matter (PM) 10 (state); and PM2.5 (state and federal). The San Joaquin Valley Air Pollution Control District (District) has developed rules and regulations which ensure that projects which release criteria pollutants are operated in a manner that does not interfere with attainment or maintenance of Air Quality Standards.

This project was routed to the District, for review and comments. The District did not comment on the project, but the applicant will be required to follow District rules and regulations concerning the construction and operation of the proposed facility, which may include: District Rule 2201 (New and Modified Stationary Source Review Rule); Rule 2010 (Permits required) pursuant to District Rule 9510, Section 4.4.3; Regulation VIII – (Fugitive PM10 Prohibitions), Rule 4102 (Nuisance), Rule 4601 (Architectural Coatings), Rule 4641 (Cutback, Slow Cure, and Emulsified Asphalt, Paving and Maintenance Operations), and Rule 4002 (National Emission Standards for Hazardous Air Pollutants). A project note would require the applicant to contact the District's Small Business Assistance Office for compliance to these rules.

Therefore, with compliance to these existing regulations, this project will have a less than significant impact on incremental, cumulative contributions towards the exceedance of Federal or State ambient air quality standards.

IV. BIOLOGICAL RESOURCES

Would the project:

- A. Have a substantial adverse effect, either directly or through habitat modifications, on any species identified as a candidate, sensitive, or special-status species in local or regional plans, policies, or regulations, or by the California Department of Fish and Wildlife or U.S. Fish and Wildlife Service; or
- B. Have a substantial adverse effect on any riparian habitat or other sensitive natural community identified in local or regional plans, policies, regulations, or by the California Department of Fish and Wildlife or U.S. Fish and Wildlife Service; or
- C. Have a substantial adverse effect on state or federally-protected wetlands (including, but not limited to, marsh, vernal pool, coastal, etc.) through direct removal, filling, hydrological interruption, or other means; or
- D. Interfere substantially with the movement of any native resident or migratory fish or wildlife species or with established native resident or migratory wildlife corridors, or impede the use of native wildlife nursery sites; or
- E. Conflict with any local policies or ordinances protecting biological resources, such as a tree preservation policy or ordinance; or
- F. Conflict with the provisions of an adopted Habitat Conservation Plan, Natural Community Conservation Plan, or other approved local, regional, or state Habitat Conservation Plan?

FINDING: NO IMPACT:

The proposed project is within an industrial area in the City of Fresno and is subject to street traffic, weed abatement, and human contact, making the site inhospitable for

wildlife. As such, the site does not provide habitat for protected species, is not riparian in nature, contains no wetlands, and is not on a wildlife corridor. This project was routed to the US Department of Fish and Wildlife and the California Department of Fish and Wildlife for review and comments. Neither agency commented on the project.

Therefore, no impacts were identified in regards to: 1) any candidate, sensitive, or special-status species; 2) any riparian habitat or other sensitive natural community identified in local or regional plans, policies, regulations, or by the California Dept. of Fish and Game or U.S Fish and Wildlife Service; 3) federally protected wetlands as defined by Section 404 of the Clean Water Act; and 4) the movement of any native resident or migratory fish or wildlife species or with established native resident or migratory wildlife corridors, or impede the use of native wildlife nursery sites. The project will not conflict with any local policies or ordinances protecting biological resources.

V. CULTURAL RESOURCES

Would the project:

- A. Cause a substantial adverse change in the significance of a historical resource pursuant to Section 15064.5; or
- B. Cause a substantial adverse change in the significance of an archaeological resource pursuant to Section 15064.5; or
- C. Disturb any human remains, including those interred outside of formal cemeteries?

FINDING: LESS THAN SIGNIFICANT IMPACT WITH MITIGATION INCORPORATED:

The subject parcel is not located in an area which has been designated as moderately or highly sensitive to archaeological finds. On April 30, 2019, the applicant provided a Cultural Resource Inventory, prepared by Applied EarthWorks, Inc. of the project area, which concluded that even though cultural resources have not been located on the site, there is still a potential for such resources to be discovered during construction. Therefore, the following mitigation measure is proposed to ensure that impacts to previously unknown cultural resources can be reduced to less than significant.

* <u>Mitigation Measure(s)</u>

1. In the event that cultural resources are unearthed during ground-disturbing activities, all work shall be halted in the area of the find. An Archeologist shall be called to evaluate the findings and make any necessary mitigation recommendations. If human remains are unearthed during ground disturbing activities, no further disturbance is to occur until the Fresno County Sheriff-Coroner has made the necessary findings as to origin and disposition. All normal evidence procedures shall be followed by photos, reports, video, and etc. If such remains are determined to be Native American, the Sheriff-Coroner must notify the Native American Commission within 24 hours.

VI. ENERGY

Would the project:

A. Result in potentially significant environmental impact due to wasteful, inefficient, or unnecessary consumption of energy resources, during project construction or operation; or

FINDING: LESS THAN SIGNIFICANT IMPACT:

By nature, the project operation will predominantly consist of Fresno County residents, driving passenger vehicles and light trucks, arriving at the site to drop-off Household Hazardous Waste and weekly removal of collected waste to other waste handlers/recyclers by truck. While at the site, customer vehicles will wait in line to drop off waste material and then drive into the drop-off area and park while facility staff unload the waste material from their vehicles. It is expected that these site visits will be short in duration and not result in significant energy waste.

The project will be built to current California Green Building Code standards, which promote energy efficiency, to reduce energy waste and meet federal and state energy efficiency requirements. The construction process will be approximately 6-months in duration and place pre-manufactured structures on the site, which will mitigate energy consumption during construction, resulting in a less than significant impact to energy resources.

B. Conflict with or obstruct a state or local plan for renewable energy or energy efficiency?

FINDING: NO IMPACT:

The site is not subject to a state or local plan for renewable energy or energy efficiency. The project will be constructed to California Green Building Code standards.

VII. GEOLOGY AND SOILS

Would the project:

- A. Directly or indirectly cause potential substantial adverse effects, including the risk of loss, injury, or death involving:
 - 1. Rupture of a known earthquake fault, as delineated on the most recent Alquist-Priolo Earthquake Fault Zoning Map issued by the State Geologist for the area or based on other substantial evidence of a known fault?
 - 2. Strong seismic ground shaking?
 - 3. Seismic-related ground failure, including liquefaction?

4. Landslides?

FINDING: NO IMPACT:

According to the Fault Activity Map of California (2010), the subject parcel is not located near a known fault line. Figure 9-5 of the Fresno County General Plan Background Report (FCGPBR) indicates that the project site is located in an area with a zero to twenty percent peak horizontal ground acceleration. Figure 9-6 (FCGPBR) indicates that the project site is not in an area of landslide hazards.

B. Result in substantial soil erosion or loss of topsoil?

FINDING: LESS THAN SIGNIFICANT IMPACT:

This site is generally flat in topography, however, changes in topography and erosion could result from grading activities associated with this proposal. According to the Development Engineering Section of the Fresno County Department of Public Works and Planning, an Engineered Grading and Drainage Plan demonstrating how additional storm water runoff generated by the project will be handled without adversely impacting adjacent properties shall be provided to that Section for review and approval. With adherence to this requirement, which will be included as a project note, potential erosion impacts are reduced to a less than significant level.

- C. Be located on a geologic unit or soil that is unstable, or that would become unstable as a result of the project, and potentially result in on- or off-site landslide, lateral spreading, subsidence, liquefaction, or collapse; or
- D. Be located on expansive soil as defined in Table 18-1-B of the Uniform Building Code (1994), creating substantial direct or indirect risks to life or property?

FINDING: NO IMPACT:

The project is not located in an area at risk of landslide, subsidence or lateral spreading. Topography at the project site is generally flat. Soil at the site is classified as Greenfield coarse sandy loam, 0 to 3 percent slope. The Greenfield soil consists of deep, well drained soils that formed in moderately coarse and coarse textured alluvium derived from granitic and mixed rock sources. Figure 7-1 (FCGPBR) indicates that the project site in not in an area with expansive soils.

E. Have soils incapable of adequately supporting the use of septic tanks or alternative waste water disposal systems where sewers are not available for the disposal of waste water?

FINDING: NO IMPACT:

There are no septic systems associated with this proposal as the proposed use does not entail utilization of on-site sewage treatment/disposal systems. The project will connect to the City of Fresno municipal sewer system for on-site sanitary facilities. F. Directly or indirectly destroy a unique paleontological resource or site or unique geologic feature?

FINDING: NO IMPACT:

The subject parcel is not located in an area which has been designated as moderately or highly sensitive to archaeological or palentological finds and there are no known paleontological resources in the area. On April 30, 2019, the applicant provided a Cultural Resource Inventory, prepared by Applied EarthWorks, Inc. and no evidence of unique paleontological resources was noted in the report.

VIII. GREENHOUSE GAS EMISSIONS

Would the project:

- A. Generate greenhouse gas emissions, either directly or indirectly, that may have a significant impact on the environment; or
- B. Conflict with an applicable plan, policy or regulation adopted for the purpose of reducing the emissions of greenhouse gases?

FINDING: LESS THAN SIGNIFICANT IMPACT:

The applicant provided a greenhouse gas study prepared by LSA on April 5, 2019, which was prepared using methods and assumptions recommended by the San Joaquin Valley Air Pollution Control District (SJVAPCD). The SJVAPCD prepared the Guidance for Assessing and Mitigating Air Quality Impacts (GAMAQI) to assist lead agencies and project applicants in evaluating the potential air quality impacts of projects in the SJVAB. The GAMAQI provides SJVAPCD-recommended procedures for evaluating potential air quality impacts during the CEQA environmental review process. The GAMAQI provides guidance on evaluating short-term (construction) and long-term (operational) air emissions. The most recent version of the GAMAQI, adopted March 19, 2015, was used in this evaluation

The SJVAPCD's Guidance for Valley Land-use Agencies in Addressing GHG Emission Impacts for New Projects under CEQA3 presents a tiered approach to analyzing project significance with respect to GHG emissions. Project GHG emissions are considered less than significant if they can meet any of the following conditions, evaluated in the order presented:

- Project is exempt from CEQA requirements;
- Project complies with an approved GHG emission reduction plan or GHG mitigation program;
- Project implements Best Performance Standards (BPS); or
- Project demonstrates that specific GHG emissions would be reduced or mitigated by at least 29 percent compared to Business-as-Usual (BAU),

including GHG emission reductions achieved since the 2002-2004 baseline period.

Construction of the Center is scheduled to begin November 4, 2019 and end by March 31, 2020. All new structures proposed at the Center are planned to be temporary, easily relocated structures to be removed at the time of Center closure. Construction activities, such as site preparation, site grading, on-site heavy-duty construction vehicles, equipment hauling materials to and from the project site, and motor vehicles transporting the construction crew would produce combustion emissions from various sources. During construction of the proposed project, GHGs would be emitted through the operation of construction equipment and from worker and builder supply vendor vehicles, each of which typically uses fossil-based fuels to operate.

Long-term operation of the project would generate GHG emissions from mobile, area, stationary, waste, and water sources as well as indirect emissions from sources associated with energy consumption. Mobile source GHG emissions would include project-generated vehicle trips to and from the project site. Area source emissions would be associated with activities such as landscaping and maintenance on the project site.

Consistent with SJVAPCD guidance, GHG emissions were estimated for the project using CalEEMod. Absent any other local or regional Climate Action Plan, the proposed project was analyzed for consistency with the goals of AB 32 and the AB 32 Scoping Plan. The project's estimated annual GHG emissions are approximately 277.2 metric tons of CO2e under Business as Usual (BAU) Conditions (2005) and 149.3 metric tons of CO2e in 2020 for project operations. This represents a 46 percent decrease in emissions, which meets the SJVAPCD reduction criteria of 29 percent reduction from BAU. Therefore, the project would not result in emissions exceeding the SJVAPCD criteria for GHG emissions.

Based on this analysis, it was determined the project would not result in the emission of substantial GHG emissions during construction or operation of the project. Additionally, the project would not conflict with the goals and objectives of the SJVAPCD's Climate Change Action Plan, with the provisions of the California Scoping Plan, or any other State or regional plan, policy or regulation of an agency adopted for the purpose of reducing GHG emissions. Therefore, the proposed project's incremental contribution to cumulative GHG emissions would not be cumulatively considerable.

VIII. HAZARDS AND HAZARDOUS MATERIALS

Would the project:

- A. Create a significant hazard to the public or the environment through the routine transport, use, or disposal of hazardous materials; or
- B. Create a significant hazard to the public or the environment through reasonably foreseeable upset and accident conditions involving the release of hazardous materials into the environment?

FINDING: LESS THAN SIGNIFICANT IMPACT:

The proposed solid waste transfer station will collect, store, and transport material classified as Household Hazardous Waste (HHW) and universal waste. The Household Hazardous Waste to be collected at the site includes: cleaners and polishes, automotive products, paints & related materials, thinners & solvents, adhesives, aerosol products, pesticides and fertilizers, hobby supplies, medical sharps, pharmaceuticals, treated wood, aerosol cans, waste oil & oil filters, and small tanks. Other wastes include: household batteries, electronic items, fluorescent tubes and lamps, electronic items (computers, cell phones, televisions, etc.), communication items, appliances and such.

The facility will be required to obtain a Permanent Household Hazardous Waste Collection Facility Permit by Rule Notification (DTSC Form 1094B) (11/08) from the County of Fresno Department of Public Health, Environmental Health Division, Certified Unified Program Agency (CUPA) Program.

Prior to occupancy, facilities proposing to use and/or store hazardous materials and/or hazardous wastes shall meet the requirements set forth in the California Health and Safety Code (HSC), Division 20, Chapter 6.95, and the California Code of Regulations (CCR), Title 22, Division 4.5. Any business that handles a hazardous material or hazardous waste may be required to submit a Hazardous Materials Business Plan. The default State reporting thresholds that apply are: >55 gallons (liquids), >500 pounds (solids), >200 cubic feet (gases), or at the threshold planning quantity for extremely hazardous substances. All hazardous waste shall be handled in accordance with requirements set forth in the California Code of Regulations (CCR), Title 22, Division 4.5. This Division discusses proper labeling, storage and handling of hazardous wastes.

Other agency permitting requires a Permanent Household Hazardous Waste Collection Facility Permit by Rule from the California Department of Toxic Substances Control.

With adherence to permit requirements, the facility will have a less than significant impact on the environment.

C. Emit hazardous emissions or handle hazardous or acutely hazardous materials, substances, or waste within one-quarter mile of an existing or proposed school?

FINDING: LESS THAN SIGNIFICANT IMPACT:

The project site is located approximately 1,430 feet west of Pathway Community Day School and Pershing Continuation High School, which is slightly more than one quartermile away. The proposed facility will accept/collect, store, and transport Household Hazardous Waste under permit from the Fresno County Department of Health, which is the area CUPA. Operation of the facility in compliance with the Hazardous Waste Collection Facility Permit and Hazardous Materials Business Plan will reduce the chance of hazardous emissions to less than significant. D. Be located on a site which is included on a list of hazardous materials sites compiled pursuant to Government Code Section 65962.5 and, as a result, would it create a significant hazard to the public or the environment?

FINDING: LESS THAN SIGNIFICANT IMPACT:

The project is not located on a hazardous materials site. Pleasant Mattress, located directly east of the site is a regulated chemical storage facility. City of Fresno Well 313, located directly south of the site is a regulated chemical storage facility. Right Now Couriers, north of the site is a chemical storage facility and hazardous waste generator. Central Sanitary Supply, northeast of the site is a chemical storage facility. The adjacent regulated facilities are permitted by the Fresno County Health Department and monitored for permit compliance. The Fresno County Health Department requires this use to obtain a Permanent Household Hazardous Waste Collection Facility Permit from the CUPA program and meet the requirements set forth in the California Health and Safety Code (HSC), Division 20, Chapter 6.95, and the California Code of Regulations (CCR), Title 22, Division 4.5. Adherence to these permit requirements will result in a less than significant impact to the environment.

E. For a project located within an airport land use plan or, where such a plan has not been adopted, within two miles of a public airport or public use airport, would the project result in a safety hazard or excessive noise for people residing or working in the project area?

FINDING: LESS THAN SIGNIFICANT IMPACT:

The proposed project site is within the Airport Influence Area (AIA) and Inner Turning Safety Zone 3 of the Fresno Chandler Executive Airport, but is approximately 750 feet outside of the 60 CNEL (Community Noise Exposure Level) noise contour for that airport, according to the Fresno County Airport Land Use Compatibility Plan. Fresno-Chandler Executive Airport is owned and operated by the City of Fresno and is located approximately two miles west of downtown Fresno. The Airport covers 200 acres at an elevation of 280 feet above mean sea level. It is a public use facility, classified in the 2017 – 2021 National Plan of Integrated Airport Systems (NPIAS) as a regional reliever airport and as a regional airport in the California Aviation System Plan (CASP). The airport traffic is typically composed of light private and commercial aircraft.

Prohibited land uses in the Inner Turning Safety Zone 3 include most residential uses, schools, hospitals, churches, landfills, and structures over three stories. Industrial uses, such as the proposed solid waste transfer station are allowed.

The project was reviewed by the Fresno Airport Land Use Commission on February 4, 2019. The Commission approved a Conditional Finding of Consistency with the Fresno County Airport Land Use Compatibility Plan provided the project is constructed and operated per Section 3.2.4 of the Plan.

Section 3.2.4 of the Plan discusses hazardous uses in proximity to airports:

Hazardous uses, including facilities involving the manufacture, processing, or storage of hazardous materials, can pose serious risks to the public in case of aircraft accidents. Hazardous materials of particular concern in this compatibility plan, and which are covered by the safety compatibility criteria in Table 3B, are the following:

- A. Aboveground fuel storage: This includes aboveground storage tanks with capacities greater than 10,000 gallons of any substance containing at least five percent petroleum per State of California, California Health and Safety Code, Section 25270. Project sponsors must provide evidence of compliance with all applicable regulations prior to the issuance of development permits.
- B. Facilities where toxic substances are manufactured, processed, or stored: Proposed land use projects involving the manufacture or storage of toxic substances may be allowed if the amounts of the substances do not exceed the threshold planning quantities for hazardous and extremely hazardous substances specified by the EPA in Title 40, Code of Federal Regulations, Part 355, Subpart D, Appendices A & B.
- C. Explosives and fireworks manufacturing and storage: Proposed land use projects involving the manufacture or storage of explosive materials may be allowed in safety zones only in compliance with the applicable regulations of the California Division of Occupational Safety and Health (Section 5252, Table EX-1). Project sponsors must provide evidence of compliance with applicable state regulations prior to the issuance of any development permits.
- D. Medical and biological research facilities handling highly toxic or infectious agents: These facilities are classified in biosafety levels. Biosafety Level 1 does not involve hazardous materials and is not subject to the restrictions on hazardous uses in Table 3A. Definitions of the other three biosafety levels are quoted from Biosafety in Microbiological and Biomedical Laboratories, 5th Edition, 2009, below.
 - a. Biosafety Level 2 practices, equipment, and facility design and construction are applicable to clinical, diagnostic, teaching, and other laboratories in which work is done with the broad spectrum of indigenous moderate-risk agents that are present in the community and associated with human disease of varying severity.
 - b. Biosafety Level 3 practices, safety equipment, and facility design and construction are applicable to clinical, diagnostic, teaching, research, or production facilities in which work is done with indigenous or exotic agents with a potential for respiratory transmission, and which may cause serious and potentially lethal infection.
 - c. Biosafety Level 4 practices, safety equipment, and facility design and construction are applicable for work with dangerous and exotic agents that pose a high individual risk of life-threatening disease, which may be transmitted via the aerosol route and for which there is no available vaccine or therapy.

E. Other High-Risk Uses: Uses that involve the storage of hazardous materials (e.g., gas stations) should be avoided in locations where aircraft may be operating at low altitudes, or where data has shown the risk of accidents to be greater.

With adherence to the construction and operational limits described, the proposed facility will have a less than significant impact to safety hazards.

F. Impair implementation of or physically interfere with an adopted emergency response plan or emergency evacuation plan?

FINDING: NO IMPACT:

The project site is located in an industrial area and will not impair the implementation of or physically interfere with an adopted Emergency Response or Evacuation Plan.

G. Expose people or structures, either directly or indirectly, to a significant risk of loss, injury or death involving wildland fires?

FINDING: NO IMPACT:

The proposed project site is within the incorporated boundaries of the City of Fresno in an area designated for industrial uses and is not in a wildland or fire-hazard area.

X. HYDROLOGY AND WATER QUALITY

Would the project:

A. Violate any water quality standards or waste discharge requirements or otherwise substantially degrade surface or ground water quality?

FINDING: LESS THAN SIGNIFICANT IMPACT:

The project was reviewed by the California Central Valley Regional Water Quality Control Board and will require coverage under the NPDES General Permit for Storm Water Discharges Associated with Industrial Activities, NPDES NO CAS000001, (2014-0057-DWQ) (Storm Water General Permit). Their review of the Conditional Use Permit application indicates that the operation involves assembling, sorting, and distributing waste materials. The Facility's industrial activity is best described by Standard Industrial Classification (SIC) code 5093 (Scrap and Waste Materials), which requires coverage under the Storm Water General Permit. With adherence to NPDES permit requirements, the project will have a less than significant impact on surface and groundwater quality.

B. Substantially decrease groundwater supplies or interfere substantially with groundwater recharge such that the project may impede sustainable groundwater management of the basin?

FINDING: LESS THAN SIGNIFICANT IMPACT:

The project, as proposed, will require very little water with expected use being for sanitary purposes and minimal landscape irrigation, which is estimated to be 400 gallons per week at full build-out. The facility will be required to connect to the City of Fresno municipal water system, which has production and service capacity for this use.

- C. Substantially alter the existing drainage pattern of the site or area, including through the alteration of the course of a stream or river or through the addition of impervious surfaces, in a manner which would result in substantial erosion or siltation on or off site?
 - 1. Result in substantial erosion or siltation on- or off-site;
 - 2. Substantially increase the rate or amount of surface runoff in a manner which would result in flooding on- or offsite?
 - 3. Create or contribute runoff water which would exceed the capacity of existing or planned stormwater drainage systems or provide substantial additional sources of polluted runoff; or
 - 4. Impede or redirect flood flows?

FINDING: LESS THAN SIGNIFICANT IMPACT:

The project site is not near a stream or river and will be served by the Fresno Metropolitan Flood Control District (FMFCD) for drainage. The following FMFCD requirements will apply to this project, thus reducing its impact on erosion and runoff to less than significant.

In an effort to improve storm runoff quality, outdoor storage areas shall be constructed and maintained such that material that may generate contaminants will be prevented from contact with rainfall and runoff and thereby prevent the conveyance of contaminants in runoff into the storm drain system.

The District encourages, but does not require that roof drains from non-residential development be constructed such that they are directed onto and through a landscaped grassy swale area to filter out pollutants from roof runoff.

Runoff from areas where industrial activities, product, or merchandise come into contact with and may contaminate storm water must be treated before discharging it off-site or into a storm drain. Roofs covering such areas are recommended. Cleaning of such areas by sweeping instead of washing is to be required unless such wash water can be directed to the sanitary sewer system. Storm drains receiving untreated runoff from such areas shall not be connected to the District's system. Loading docks, depressed areas, and areas servicing or fueling vehicles are specifically subject to these requirements.

The Federal Clean Water Act and the State General Permits for Storm Water Discharges Associated with Construction and Industrial Activities (State General Permits) require developers of construction projects disturbing one or more acres, and discharges associated with industrial activity not otherwise exempt from National Pollutant Discharge Elimination System (NPDES) permitting, to implement controls to reduce pollutants, prohibit the discharge of waters other than storm water to the municipal storm drain system, and meet water quality standards. These requirements apply both to pollutants generated during construction, and to those which may be generated by operations at the development after construction.

D. In flood hazard, tsunami, or seiche zones, risk release of pollutants due to project inundation?

FINDING: NO IMPACT:

The project is located on generally flat terrain and within the City of Fresno. The site is not subject to inundation by flood, seiche, or tsunami.

E. Conflict with or obstruct implementation of a water quality control plan or sustainable groundwater management plan?

FINDING: LESS THAN SIGNIFICANT IMPACT:

The project will be served by the City of Fresno water system, which has capacity to serve the project. The volume of water used at the site will be very low (estimated at 400 gallons per week) and will consist of water use for sanitary purposes and irrigation of minimal landscape, in accordance with the County of Fresno Model Water Efficient Landscape Ordinance. The City of Fresno receives a surface water allocation for the provision of treated potable water in order to provide a sustainable source of water and reduce the reliance on groundwater. The project will not obstruct a sustainable groundwater management plan.

The Fresno Metropolitan Flood Control District reviewed the project and recommended conditions of approval to address storm runoff quality through site design. These requirements will incorporated into the conditions of approval and project design documents to ensure that the project has a less than significant impact on water quality. See the analysis and proposed conditions of approval in Section X.-C. above.

XI. LAND USE AND PLANNING

Would the project:

A. Physically divide an established community?

FINDING: NO IMPACT:

The project will be located on a 2.67 acre site in a developing industrial area, just north of SR 180, and will not physically divide an established community.

B. Cause a significant environmental impact due to a conflict with any land use plan, policy, or regulation adopted for the purpose of avoiding or mitigating an environmental effect?

FINDING: LESS THAN SIGNIFICANT IMPACT:

The site is located in the City of Fresno in an area designated by the City of Fresno General Plan for light industrial uses. The zoning is consistent with the General Plan designation and the use is allowed with a conditional use permit. The project will have a less than significant impact on land use as it has been designed in accordance with General Plan policies and City of Fresno zone district standards for Light Industrial uses.

With regard to the Fresno County General Plan, the following policies apply to this project:

Policy HS-B.1: The County shall review project proposals to identify potential fire hazards and to evaluate the effectiveness of preventive measures to reduce the risk to life and property. The project will incorporate fire suppression systems and alarms into its design.

Policy HS-B.10: The County shall ensure that existing and new buildings of public assembly incorporate adequate fire protection measures to reduce potential loss of life and property in accordance with State and local codes and ordinances. The project will incorporate fire suppression systems and alarms into its design and be constructed to current Building Codes.

Policy HS-F. 1: The County shall require that facilities that handle hazardous materials or hazardous wastes be designed, constructed, and operated in accordance with applicable hazardous materials and waste management laws and regulations. The project will comply with Hazardous Waste permitting, handling, and reporting requirements.

Policy HS-F.2: The County shall require that applications for discretionary development projects that will use hazardous materials or generate hazardous waste in large quantities include detailed information concerning hazardous waste reduction, recycling, and storage. The project is the collection, appropriate disposal, and recycling of Household Hazardous Waste, which will divert Household Hazardous Waste from the waste stream.

Policy LU-F.29: The County may approve rezoning requests and discretionary permits for new industrial development or expansion of existing industrial uses subject to conditions concerning the following criteria or other conditions adopted by the Board of Supervisors:

a. Operational measures or specialized equipment to protect public health, safety, and welfare, and to reduce adverse impacts of noise, odor,

vibration, smoke, noxious gases, heat and glare, dust and dirt, combustibles, and other pollutants on abutting properties.

- b. Provisions for adequate off-street parking to handle maximum number of company vehicles, salespersons, and customers/visitors.
- c. Mandatory maintenance of non-objectionable use areas adjacent to or surrounding the use in order to isolate the use from abutting properties.

d. Limitations on the industry's size, time of operation, or length of permit. The project will comply with all laws and regulations required by the County of Fresno and Permitting Agencies. Off-street parking will be incorporated into the design consistent with approved parking standards. The operation will be limited by site size and will operate during daylight hours.

Policy LU-F.30: The County shall generally require community sewer and water services for industrial development. Such services shall be provided in accordance with the provisions of the Fresno County Ordinance, or as determined by the State Water Quality Control Board. The project will connect to the City of Fresno municipal water and sanitary sewer system.

Policy LU-F.31: To the extent feasible, the County shall require that all industrial uses located adjacent to planned non-industrial areas or roads carrying significant nonindustrial traffic be designed with landscaping and setbacks comparable to the nonindustrial area. The project is entirely within an industrial area, served by adequate local roads, and has been designed with compatible landscaping and setbacks to adjacent industrial uses and zoning requirements.

Policy LU-F.32: Since access to industrial areas by way of local roads not designed for industrial traffic is generally inappropriate; the County may require facility design, traffic control devices, and appropriate road closures to eliminate this problem. At the project site, collector roads surround the industrial development and local roads serve the interior circulation. The project has been designed to circulate traffic efficiently through the site.

Policy LU-F.33: The County shall require that permanent parking facilities permitted within designated industrial areas be designed to be compatible with the surrounding land use patterns. The project has incorporated adequate parking into the site design in accordance with approved parking standards..

Policy PF-F.2: The County shall locate all new solid waste facilities including disposal sites, resource recovery facilities, transfer facilities, processing facilities, composting facilities, and other similar facilities in areas where potential environmental impacts can be mitigated and the facilities are compatible with surrounding land uses. Site selection for solid waste facilities shall be guided by the following criteria:

- a. Solid waste facility sites shall not be located within the conical surface, as defined by Federal Aviation Regulations, Part 77, of a public use airport, except for enclosed facilities;
- b. Solid waste facilities shall not be sited on productive agricultural land if less productive lands are available;

- c. Solid waste facilities shall be located in areas of low concentrations of people and dwellings; and
- d. Solid waste facilities shall be located along or close to major road systems. Facility traffic through residential neighborhoods should not be permitted. It is preferable that the roadways used for solid waste transfer conform to approved truck routes.
- e. Solid waste facilities shall not be located adjacent to rivers, reservoirs, canals, lakes, or other waterways.

The project site is located within the interior of a developing industrial area, and is not adjacent to residences, agricultural land, or waterways. The project was reviewed by the Fresno Airport Land Use Commission on February 4, 2019. The Commission approved a Conditional Finding of Consistency with the Fresno County Airport Land Use Compatibility Plan provided the project is constructed and operated per Section 3.2.4 of the Plan.

Policy PF-F.3: The County shall protect existing or planned solid waste facilities from encroachment by incompatible land uses that may be allowed through discretionary land use permits or changes in land use or zoning designations. The project is within an industrial area, which is compatible with its use as a Household Hazardous Waste Collection Facility. Incompatible uses would not be able to develop in the City of Fresno Light Industrial zone district.

Policy PF-F.6: The County shall impose site development and operational conditions on new solid waste facilities in order to mitigate potential environmental impacts on existing and planned land uses in the area. The project will be subject to appropriate mitigation measures, conditions of approval, project notes, and permitting requirements.

Policy PF-F.9: The County shall support the development of accessible waste transfer stations for county residents, and require the following siting criteria for transfer/processing stations:

- a. Sites shall be of adequate size to accommodate proposed transfer/processing station operations and vehicle storage and should be of adequate size to provide for expansion to accommodate future shifts in resource recovery technology;
- b. Transfer stations shall be located within designated commercial or industrial areas except where commercial and industrial lands are only limitedly available within the Sierra-North and Sierra-South Regional Plans. Landfills closed under appropriate closure regulations may be considered for transfer station sites; and
- c. Transfer station sites with direct access to or in transportation corridors are preferable.

The project will be an accessible waste transfer station for receipt of Household Hazardous Waste intended to serve the Fresno/Clovis Metropolitan Area and surrounding County of Fresno residents. The proposed site is located in an industrial area and has direct access to transportation corridors through the hierarchy of street networks.

XII. MINERAL RESOURCES

Would the project:

- A. Result in the loss of availability of a known mineral resource that would be of value to the region and the residents of the state; or
- B. Result in the loss of availability of a locally-important mineral resource recovery site delineated on a local General Plan, Specific Plan or other land use plan?

FINDING: NO IMPACT:

No mineral resource impacts were identified in the analysis. According to Figure 7-7(FCGPBR), the project is not in an oil development zone or mineral resource area.

XIII. NOISE

Would the project result in:

- A. Generation of a substantial temporary or permanent increase in ambient noise levels in the vicinity of the project in excess of standards established in the local general plan or noise ordinance, or applicable standards of other agencies; or
- B. Generation of excessive ground-borne vibration or ground-borne noise levels?

FINDING: LESS THAN SIGNIFICANT IMPACT:

The project is the construction and operation of a Regional Environmental Compliance Center (solid waste transfer station), which will accept Household Hazardous Waste products from residential and business customers. The noise generated by this facility will be typical light construction noise (during construction) and noise from motor vehicles and trucks, dropping off or picking up waste (during operation). The project will not expose people to excessive ground-borne vibration or noise. As such, the project will have a less than significant impact on ambient noise levels.

The Fresno County Department of Public Health, Environmental Health Division reviewed the project and did not identify any potential noise-related impacts. However, the project will be subject to conformance with the Fresno County Noise Ordinance related to construction noise limiting noise-generating construction activities to the hours of 7:00 a.m. to 6:00 p.m. Monday through Friday and 7:00 a.m. to 5:00 p.m. Saturday and Sunday.

C. For a project located within the vicinity of a private airstrip or an airport land use plan or, where such a plan has not been adopted, within two miles of a public airport or public use airport, would the project expose people residing or working in the project area to excessive noise levels?

FINDING: LESS THAN SIGNIFICANT IMPACT:

The proposed project site is within the Airport Influence Area (AIA) and Inner Turning Safety Zone 3 of the Fresno Chandler Executive Airport. Fresno-Chandler Executive Airport is owned and operated by the City of Fresno. It is approximately two miles west of downtown Fresno. The Airport covers 200 acres at an elevation of 280 feet above mean sea level. It is a public use facility, classified in the 2017 – 2021 National Plan of Integrated Airport Systems (NPIAS) as a regional reliever airport and as a regional airport in the California Aviation System Plan (CASP). The airport traffic is typically composed of light private and commercial aircraft.

Prohibited land uses in the Inner Turning Safety Zone 3 include most residential uses, schools, hospitals, churches, landfills, and structures over three stories. Industrial uses, such as the proposed solid waste transfer station are allowed.

The proposed project site is approximately 750 feet outside of the 60 CNEL (Community Noise Exposure Level) noise contour for the airport, and as such, would not expose persons working at or visiting the proposed facility to excessive noise levels.

The project was reviewed by the Fresno Airport Land Use Commission on February 4, 2019. The Commission approved a Conditional Finding of Consistency with the Fresno County Airport Land Use Compatibility Plan provided the project is constructed and operated per Section 3.2.4 of the Plan. See the discussion in Section VIII. E. Hazards and Hazardous Materials above.

XIV. POPULATION AND HOUSING

Would the project:

- A. Induce substantial unplanned population growth in an area, either directly (for example, by proposing new homes and businesses) or indirectly (for example, through extension of roads or other infrastructure)?; or
- B. Displace substantial numbers of existing people or housing, necessitating the construction of replacement housing elsewhere?

FINDING: NO IMPACT:

The project site is currently vacant and the project will construct and operate a solid waste transfer station for Household Hazardous Waste in an industrial area, which will not induce population growth nor displace housing and people.

XV. PUBLIC SERVICES

Would the project:

A. Result in substantial adverse physical impacts associated with the provision of new or physically-altered governmental facilities, or the need for new or physically-altered

governmental facilities, the construction of which could cause significant environmental impacts, in order to maintain acceptable service ratios, response times or other performance objectives for any of the public services?

- 1. Fire protection;
- 2. Police protection;
- 3. Schools;
- 4. Parks; or
- 5. Other public facilities?

FINDING: LESS THAN SIGNIFICANT IMPACT:

The facility will have integrated security and fire suppression systems and will be served by the City of Fresno Police and Fire Departments. This facility is not expected to generate a significant number of calls for service to public safety agencies. Additionally, as an industrial use, the facility will not will not generate the need for additional schools, public facilities, or parks.

XVI. RECREATION

Would the project:

- A. Increase the use of existing neighborhood and regional parks or other recreational facilities such that substantial physical deterioration of the facility would occur or be accelerated; or
- B. Include recreational facilities or require the construction or expansion of recreational facilities, which might have an adverse physical effect on the environment?

FINDING: NO IMPACT:

The project is industrial in nature and will not increase the use of existing parks or cause physical deterioration of recreational facilities. Nor will the project require the construction of expansion of recreational facilities.

XVI. TRANSPORTATION

Would the project:

- A. Conflict with a program, plan, ordinance or policy addressing the circulation system, including transit, roadway, bicycle and pedestrian facilities?
- B. Would the project conflict or be inconsistent with CEQA Guidelines section 15064.3, subdivision (b)?

FINDING: LESS THAN SIGNIFICANT IMPACT:

This project was reviewed by the Fresno County Department of Public Works and Planning Design Division and the City of Fresno Traffic Operations and Planning Division. Neither agency had comments on the project nor requested a Traffic Impact Study.

The current Fresno County Household Hazardous Waste facility is located approximately 17 miles west of the Fresno/Clovis Metropolitan Area. The proposed Solid Waste Transfer Facility (Household Hazardous Waste) will be located 17 miles northeast of the existing County of Fresno Household Hazardous Waste Facility, currently located at the American Avenue Landfill. The facility is being relocated to provide additional space at the Landfill and to make the facility closer to the Fresno/Clovis Metropolitan Area user base, estimated to be 652,213 persons (California Department of Finance, 2018), which is approximately 65% of the County's estimated population of 1,007,229).

The current Household Hazardous Waste facility serves approximately 35 customers per week, which is a very low user rate for the over one million citizens of Fresno County. It is believed that the distance to the facility, from the major Fresno County metropolitan area (Fresno/Clovis), discourages users from participating in the Household Hazardous Waste diversion program. By relocating the facility closer to the metropolitan area, Vehicle Miles Traveled will be reduced by 34 miles per visit (roundtrip) for the majority of the metropolitan users, haulers (3), and facility employees (10), thus creating a positive impact on transportation and Vehicle Miles Traveled.

Bicycle lanes are available on Dan Ronquillo Drive (adjacent to the site), Nielsen Avenue (approximately 0.20 miles to the north), and Hughes Avenue (0.30 miles west of the site). Additionally, Fresno Area Transportation (FAX) bus service is available within one mile of the proposed site, providing opportunities for users without traditional automotive transportation options.

The relocation of the facility is anticipated to increase program participation to 170 users per week by 2025, due to the proximity to the metropolitan area, thus diverting a greater percentage of Household Hazardous Waste from the landfill, than the existing site.

C. Substantially increase hazards due to a geometric design feature (e.g., sharp curves or dangerous intersections) or incompatible uses (e.g., farm equipment)?; or

FINDING: NO IMPACT:

The existing roads in the vicinity of the project site are generally arranged in a rectilinear pattern, do not have sharp curves, and serve local businesses and industries. Local and collector road intersections, near the project site, are controlled with stop signs. No new roads will be constructed with this project and the addition of minimal traffic from this use will have no impact on road hazards or design.

D. Result in inadequate emergency access?

FINDING: NO IMPACT:

The project will be constructed on a parcel within an industrial area already served by an adequate street network for the proposed use. The site will be designed to accommodate emergency vehicles, such as fire apparatus, hence there will be no impact to emergency access.

XVIII. TRIBAL CULTURAL RESOURCES

Would the project:

- A. Would the project cause a substantial adverse change in the significance of a tribal cultural resource, defined in Public Resources Code section 21074 as either a site, feature, place, cultural landscape that is geographically defined in terms of the size and scope of the landscape, sacred place, or object with cultural value to a California Native American tribe, and that is:
 - Listed or eligible for listing in the California Register of Historical Resources, or in a local register of historical resources as defined in Public Resources Code section 5020.1(k), or
 - A resource determined by the lead agency, in its discretion and supported by substantial evidence, to be significant pursuant to criteria set forth in subdivision (c) of Public Resources Code Section 5024.1. In applying the criteria set forth in subdivision (c) of Public Resource Code Section 5024.1, the lead agency shall consider the significance of the resource to a California Native American tribe?

FINDING: LESS THAN SIGNIFICANT IMPACT WITH MITIGATION INCORPORATED:

Under the provisions of Assembly Bill 52, the County of Fresno was required to provide notice that this Initial Study was being prepared to Native American Tribes who had previously indicated interest in reviewing CEQA projects. Notices were sent on December 10, 2018 to Robert Ledger of the Dumna Wo Wah, Robert Pennell of Table Mountain Rancheria, Ruben Barrios of Santa Rosa Rancheria, and Tara Estes-Harter of the Picayune Rancheria of Chukchansi Indians. None of these tribes requested consultation.

A records search from the Native American Heritage Commission was negative for records of cultural resources in the area of potential project effect and no records of sacred lands were found. The subject parcel is not located in an area which has been designated as moderately or highly sensitive to archaeological finds. On April 30, 2019, the applicant provided a Cultural Resource Inventory, prepared by Applied EarthWorks, Inc. of the project area, which concluded that even though tribal cultural resources have not been located on the site, there is still a potential for such resources to be discovered during construction. Therefore, application of the mitigation measure for Section V.-C.

Cultural Resources should be followed to reduce any potential impact to Tribal Cultural Resources to less than significant.

* <u>Mitigation Measure(s)</u>

1. See Mitigation Measure 1, Section V.-C

XIX. UTILITIES AND SERVICE SYSTEMS

Would the project:

A. Require or result in the relocation or construction of new or expanded water, wastewater treatment or storm water drainage, electric power, natural gas, or telecommunications facilities, the construction or relocation of which could cause significant environmental effects?

FINDING: LESS THAN SIGNIFICANT IMPACT:

The project would be served by the existing City of Fresno municipal water and sewer systems, and the Fresno Metropolitan Flood Control District stormwater drainage system. There is capacity in each of these systems to serve the project.

Electrical power, natural gas, and telecommunications facilities will not require additional capacity or need to be relocated due to this project.

B. Have sufficient water supplies available to serve the project and reasonably foreseeable future development during normal, dry and multiple dry years?

FINDING: LESS THAN SIGNIFICANT IMPACT:

The project would be served by the City of Fresno municipal water system, which has capacity for this use, and would not require new water entitlements or wells. The project will use approximately 400 gallons of potable water per week. The City of Fresno water system is metered to identify overuse of water resources.

C. Result in a determination by the wastewater treatment provider, which serves or may serve the project that it has adequate capacity to serve the project's projected demand in addition to the provider's existing commitments?

FINDING: LESS THAN SIGNIFICANT IMPACT:

The project will be served by the City of Fresno sanitary sewer system. There is existing sewage capacity at the regional wastewater treatment plant and in the trunk lines that serve the project area (City of Fresno Wastewater Collection System Master Plan, 2006).

- D. Generate solid waste in excess of State or local standards, or in excess of the capacity of local infrastructure, or otherwise impair the attainment of solid waste reduction goals; or
- E. Comply with federal, state, and local management and reduction statutes and regulations related to solid waste?

FINDING: LESS THAN SIGNIFICANT IMPACT:

The project will comply with federal, state, and local statutes and regulations related to handling and disposal of solid wastes and will be served by the County of Fresno American Avenue Landfill, which has sufficient permitted capacity to serve this use. The proposed solid waste transfer station will be operated to divert Household Hazardous Waste from the landfill, which is in compliance with waste stream reduction regulations. The Fresno County Health Department requires this use to obtain a Permanent Household Hazardous Waste Collection Facility Permit from the CUPA program and meet the requirements set forth in the California Health and Safety Code (HSC), Division 20, Chapter 6.95, and the California Code of Regulations (CCR), Title 22, Division 4.5. Adherence to these permit requirements will result in a less than significant impact to the environment.

XX. WILDFIRE

If located in or near state responsibility areas or lands classified as very high fire hazard severity zones, would the project:

- A. Substantially impair an adopted emergency response plan or emergency evacuation plan, or telecommunications facilities, the construction or relocation of which could cause significant environmental effects; or
- B. Due to slope, prevailing winds, and other factors, exacerbate wildfire risks, and thereby expose project occupants to, pollutant concentrations from a wildfire or the uncontrolled spread of a wildfire; or
- C. Require the installation or maintenance of associated infrastructure (such as roads, fuel breaks, emergency water sources, power lines or other utilities) that may exacerbate fire risk or that may result in temporary or ongoing impacts to the environment; or
- D. Expose people or structures to significant risks, including downslope or downstream flooding or landslides, as a result of runoff, post-fire slope instability, or drainage changes?

FINDING: NO IMPACT:

The project site is not in or near a state responsibility area or land classified as a very high fire hazard severity zone. The terrain is flat and located in an urban area. Fire suppression equipment will be integrated into the design of the project per the California Fire and Building Codes.

XXI. MANDATORY FINDINGS OF SIGNIFICANCE

Would the project:

A. Have the potential to substantially degrade the quality of the environment, substantially reduce the habitat of a fish or wildlife species, cause a fish or wildlife population to drop below self-sustaining levels, threaten to eliminate a plant or animal community, substantially reduce the number or restrict the range of a rare or endangered plant or animal or eliminate important examples of the major periods of California history or prehistory; or

FINDING: LESS THAN SIGNIFICANT IMPACT WITH MITIGATION INCORPORATED:

No potential impacts to fish, wildlife species, plant, or animal communities were identified. Potential impacts to cultural and tribal cultural resources were identified. However, incorporation of the Mitigation Measures indicated in Section IV will ensure that these impacts are not significant.

B. Have impacts that are individually limited, but cumulatively considerable? ("Cumulatively considerable" means that the incremental effects of a project are considerable when viewed in connection with the effects of past projects, the effects of other current projects, and the effects of probable future projects); or

FINDING: LESS THAN SIGNIFICANT IMPACT:

The Project was evaluated to assess potential cumulative impacts by Fresno County and public agencies. All appropriate project specific mitigation measures were developed to reduce the project's impacts and potential cumulative impacts to less than significant levels. Potential cumulative impacts include, but are not limited to impacts to aesthetics. Cumulative impacts on aesthetics are considered to be less than significant with all lighting required to be hooded and directed downward. The project will not impact groundwater quality or quantity as determined by the county staff. The project with comply with all applicable County policies and ordinances. Given these considerations, the project will not have cumulative considerable impacts on the environment.

C. Have environmental effects, which will cause substantial adverse effects on human beings, either directly or indirectly?

FINDING: NO IMPACT:

No substantial impacts on human beings, either directly or indirectly, were identified in the analysis.

CONCLUSION/SUMMARY

Based upon the Initial Study prepared for Unclassified Conditional Use Permit Application No. 3629, staff has concluded that the project will not have a significant effect on the environment. It has been determined that there would be no impacts to Agricultural and Forestry Resources, Biological Resources, Mineral Resources, Population and Housing, Recreation, nor Wildfire.

Potential impacts related to Air Quality, Energy, Geology and Soils, Hydrology and Water Quality, Greenhouse Gas Emissions, Land Use and Planning, Hazards and Hazardous Materials, Noise, Public Services, Utilities and Service Systems, and Transportation have been determined to be less than significant. Potential impacts relating to Aesthetics, Cultural Resources, and Tribal Cultural Resources have determined to be less than significant with compliance with the Mitigation Measures.

A Mitigated Negative Declaration is recommended and is subject to approval by the decisionmaking body. The Initial Study is available for review at 2220 Tulare Street, Suite A, street level, located on the southwest corner of Tulare and "M" Street, Fresno, California.

MM G:\4360Devs&PIn\PROJSEC\PROJDOCS\CUP\3600-3699\3629\CEQA\CUP 3629 Initial Study Writeup 2019.docx

File original and one copy with:			Space Below For County Clerk Only.						
Fresno County Clerk									
2221 Kern Street									
	Fresno, California 93721								
				6.00 E04-73 R00-0					
Agency File No:						inty Clerk File No:			
IS 756 ⁻	1	PROPOSED NEGATIVE D			E-				
Responsible Agency (N	ame):	Address (Stree				City:		Zip Code:	
Fresno County		20 Tulare St. Sixth				Fresno		93721	
Agency Contact Person				Area Code:	Tele	phone Number:	Ext	ension:	
Marianne Mollring				559	600	0-4569	N//	4	
Senior Planner									
Project Applicant/Spons	or (Name): C	County of Fresno	Proje	ect Title: CUP	7561 R	egional Environmental	Compliance C	enter (Solid Waste	
			Tran	sfer Station)					
Project Description:	Allow a County of	f Fresno operated Regio	onal En	vironmental Cor	nplianc	e Center (Solid Waste	Transfer Station	n), with modular	
	office, sanitary fa	cilities, collection structu	ure, and	d hazardous mat	terials s	torage containers on 2	.67 acres of Co	ounty-owned property	
	in the City of Free	sno's IL (Light Industrial) Zone	District.					
Justification for Negativ	e Declaration:								
Based upon the Ini	tial Study prep	ared for Unclassifie	ed Co	nditional Use	Perm	it Application No.	3629. staff h	as concluded	
that the project will									
to Agricultural and	Forestry Reso	urces, Biological R	esour	ces, Mineral	Resou	urces, Population a	and Housing	, Recreation, nor	
Wildfire.									
Potential impacts r	olated to Air O	uality Enormy Coo		and Soils Hy	drolog	wand Water Qual	lity Groopho		
Emissions, Land U									
Systems, and Tran									
Cultural Resources	s, and Tribal Cu								
Mitigation Measure	es.								
	va Daalaration	is recommended a	nd in	aubicat to an	nr ov (0	l hu tha daalalan m	ooking body	The Initial	
A Mitigated Negative Study is available f									
Street, Fresno, Cal			Juno		, 1000				
FINDING:									
The proposed proje	ect will not hav	e a significant impa	act on	the environm	nent				
		o a orginiloant impe							
Newspaper and Date of	Publication:		Review Date Deadline:						
Fresno Business Journal – May 22, 2019				Pl	Planning Commission – August 29, 2019			19	
Date:	Type or Print S	ignature:			Subr	nitted by (Signature):			
	Chris Motta				Mari	ianne Mollring			
	Principal Pla	nner			Sen	ior Planner			

State 15083, 15085

County Clerk File No.:_____

LOCAL AGENCY MITIGATED NEGATIVE DECLARATION

G:\4360Devs&PIn\PROJSEC\PROJDOCS\CUP\3600-3699\3629\IS-CEQA\CUP 3629 MND 2019.docx

EXHIBIT 8

ATTACHMENT C **Bruno Dietl** 1528 E. Sterling Hill Way

Fresno, CA 93730

August 24, 2019

RECEIVED AUG 2 7 2019

DEPARTMENT OF PUBLIC WORKS AND PLANNING DEVELOPMENT SERVICES DIVISION

Fresno County Planning Commission Department of Public Works and Planning 2220 Tulare Street Fresno, CA 93721

RE: Public Hearing on Initial Study Application No. 7561 and

Unclassified Conditional Use Permit No. 3629.

As the owner of the office building at 130 S. West Avenue in the Roeding Business Park, I am writing this letter as I'm unable to attend the public hearing on subject permit application.

I am strongly opposed to permit a hazardous waste collection facility in our business park for the following reasons:

- 1. A hazardous materials collection and storage facility is not compatible with the environment of a professional business park.
- 2. When I proposed to build an office building at our site in 2010, I was assured by the Fresno Redevelopment Agency that the City of Fresno will only permit compatible, professional companies to develop in the business park. The proposed facility is clearly not in compliance with the "Design Guidelines" adopted by the Fresno City RDA for business park projects.
- 3. The proposed facility will drastically increase traffic in the business park and interfere with existing businesses.
- 4. Such a facility will attract transient and homeless people and increase the present problems we have with disturbances and petty crime.
- 5. The presence of a hazardous material collection facility in the business park will undoubtably downgrade the value of all existing properties in the area.
- 6. The County would be better served to locate this facility near existing recycle centers nearby on W. Nielson Avenue. These existing collection centers would be compatible to your proposed facility.

Respectfully,

Qiel Bruno Dietl

CC. All existing businesses in the Roeding Business Park



ATTACHMENT D

For Office Use Only

Date received: 91219 Copied to: W.Kaffler C. nother 71 Prolling Date copy sent: 91219 Hearing set for:

NOTICE OF APPEAL OF PLANNING COMMISSION DECISION

Date: 9/11/1	9		Appeal Fe	e: \$508 – Due when filing appeal
APPELLA	NT FILL IN BELOW	THIS LINE, THIS S	IDE ONLY – PLEAS	E PRINT OR TYPE
Project Sit	te Address			
310	S West Ave	Fresno	93706	458-060-72
Number	Street	City	Zip	Assessor's Parcel Number
Appellant'	's Information		Applicant's In	iformation 🗸 check if same as Appellant)
Name: Dep	pt. of Public Works & Pla	nning	Name:	
Mailing Ad	Idress: 2220 Tulare Stre	eet, Sixth Floor	Mailing Addres	ss:
Fresno Ca 9	03721			
Telephone:	559-600-4259		Telephone	
Subject of	Appeal			
Co Dir Ter An An	riance Application No nditional Use Permit N rector Review and App ntative Tract Applicati nendment Application nendment to Text App her:	No. 3629 proval Application No on No No lication No		
Date of Pla	nning Commission Ac	tion_8/29/2019		
Reason(s) f	for Appeal (Attach add	itional sheets if nece	ssary)	
To provide t	he opportunity to demons	strate that the proposed	Permanent Regional E	nvironmental Compliance Center
will not have	an adverse impact on al	butting property and su	rrounding neighborhood	or permitted use thereof.
Please see a	attached.			
			Q	
		Appella	nt's Signature	

* Fresno County Zoning Ordinance§ 877(c) requires that any appellant, other than the applicant, County Department Director, or Board of Supervisors member, must be a property owner within a certain distance from the Variance Application property. The Department of Public Works and Planning will verify that the ordinance requirements are met. If the requirements are not met, the appeal fee will be returned and no date for appeal hearing before the Board of Supervisors will be set.

Please return completed form to Clerk of the Board, 2281 Tulare Street, Room 301, Fresno, CA 93721.

Reasons for Appeal

The Commissioners were not able to make Finding 3:

• That the proposed use will have no adverse impact on abutting property and surrounding neighborhood or permitted use thereof.

The reasons for appeal include:

- Roeding Industrial Park
 - Central Sanitary Supply located nearby provides and stores on site large quantities of chemicals similar to what will be collected and temporarily stored at the proposed Environmental Compliance Center. Types of chemicals stored at Central Sanitary Supply include sanitizers, disinfectants, and agricultural chemicals.
 - Surrounding businesses are zoned for and provide commercial/industrial services.
 - The proposed facility will contain the necessary security equipment such as fire suppression systems and a double containment tank for temporary oil storage. The proposed facility will be fenced, alarmed, have video surveillance, and be lit at night. The American Avenue Household Hazardous Waste facility has had no spills or accidental releases of liquids or fumes.
 - Traffic generated will be limited to the days when the proposed facility center is open to the public (initially Saturday), and special educational events at the conference and educational center. Anticipated number of vehicles per each day the facility is open to the public is less than 50.
 - No standards by any governing authority restrict the proposed facility to specific construction material and exterior surfaces of buildings.
- Board-approved Household Hazardous Waste contractor, Stericycle, has the necessary training, certifications and licensing to handle household hazardous waste collection and transport in a safe manner.

Mitigation Monitoring and Reporting Program Initial Study application No. 7561/Unclassified Conditional Use Permit (CUP) Application No. 3629 (Including Conditions of Approval and Project Notes)

		Mitigation Measures						
Mitigation Measure No.*	Impact	Mitigation Measure LanguageImplementation ResponsibilityMonitoring Responsibility						
1.	Aesthetics	All outdoor lighting shall be hooded and directed so as not to shine toward adjacent properties and public streets.	Applicant	Applicant/County of Fresno Public Works and Planning (PW&P)	During construction and operation			
2.	Cultural Resources	In the event that cultural resources are unearthed during ground-disturbing activities, all work shall be halted in the area of the find. An Archeologist shall be called to evaluate the findings and make any necessary mitigation recommendations. If human remains are unearthed during ground disturbing activities, no further disturbance is to occur until the Fresno County Sheriff-Coroner has made the necessary findings as to origin and disposition. All normal evidence procedures shall be followed by photos, reports, video, etc. If such remains are determined to be Native American, the Sheriff-Coroner must notify the Native American Commission within 24 hours.	Applicant	Applicant/PW&P	During ground- disturbing activities and construction			
	L	Conditions of Approval	L	l				
1. Prior to permits, a Site Plan Review application shall be submitted to and approved by the Department of Public Works and Planning in accordance with Section 874 of the Fresno County Zoning Ordinance. Conditions of the Site Plan Review may include design of parking and circulation areas, access, on-site grading and drainage, fire protection, landscaping, signage, and lighting.								
2.	Development of the property shall be in accordance with the Site Plan, Floor Plans, Elevations, and Operational Statement approved by the Commission.							

*MITIGATION MEASURE – Measure specifically applied to the project to mitigate potential adverse environmental effects identified in the environmental document. Conditions of Approval reference recommended Conditions for the project.

Notes							
The follow	The following Notes reference mandatory requirements of Fresno County or other Agencies and are provided as information to the project Applicant.						
1.	The project is a County-owned/operated facility within the City of Fresno. Per Section 865 of the County Zoning Ordinance, the facility is processed per County standards. The property is zoned IL (Light Industrial) in the City of Fresno, which is comparable to the M-1 (Light Manufacturing) Zone District in the County. The County's M-1 development standards will apply to this project.						

	Notes
2.	The project site is located within the Fresno Metropolitan Flood Control District (FMFCD) Drainage Boundary RR. Runoff generated by the development cannot be drained across property lines. An engineered Grading and Drainage plan may be required to show how additional storm water runoff generated by the proposed development will be handled without adversely impacting adjacent properties.
3.	 The Fresno County Department of Health, Environmental Health Division notes: The operator of the Regional Environmental Compliance Center shall submit, in person or by certified mail with return receipt requested, a Permanent Household Hazardous Waste Collection Facility Permit by Rule Notification (DTSC Form 1094B) (11/08) to the County of Fresno Department of Public Health, Environmental Health Division, CUPA Program. The notification shall be submitted a minimum of 45 days in advance of the planned commencement of operation. For additional information, the Applicant should contact Vincent Mendes, Supervising Environmental Health Specialist at (559) 600-3271. Prior to occupancy, facilities proposing to use and/or store hazardous materials and/or hazardous wastes shall meet the requirements set forth in the California Health and Safety Code (HSC), Division 20, Chapter 6.95, and the California Code of Regulations (CCR), Title 22, Division 4.5. Any business that handles a hazardous material or hazardous waste may be required to submit a Hazardous Materials Business Plan Electronically pursuant to the HSC, Division 20, Chapter 6.95 (http://cers.calepa.ca.gov/ or https://www.fresnocupa.com/). For more information, please contact the local Certified Unified Program Agency (CUPA) at (559) 600-3271. The default State reporting thresholds that apply are: >55 gallons (liquids), >500 pounds (solids), >200 cubic feet (gases), or at the threshold planning quantity for extremely hazardous substances. All hazardous waste shall be handled in accordance with requirements set forth in the California Code of Regulations (CCR), Title 22, Division 4.5. This Division discusses proper labeling, storage and handling of hazardous wastes.
4.	The California Central Valley Regional Water Quality Control Board notes that the project will require coverage under the NPDES General Permit for Storm Water Discharges Associated with Industrial Activities, NPDES NO CAS000001 (2014-0057-DWQ) (Storm Water General Permit). Review of the Conditional Use Permit application indicates they are assembling, sorting, and distributing waste materials. The Facility's industrial activity is best described by Standard Industrial Classification (SIC) code 5093 (Scrap and Waste Materials), which requires coverage under the Storm Water General Permit.
5.	 The Fresno Metropolitan Flood Control District requires the following: In an effort to improve storm runoff quality, outdoor storage areas shall be constructed and maintained such that material that may generate contaminants will be prevented from contact with rainfall and runoff and thereby prevent the conveyance of contaminants in runoff into the storm drain system. The District encourages, but does not require, that roof drains from non-residential development be constructed such that they are directed onto and through a landscaped grassy swale area to filter out pollutants from roof runoff. Runoff from areas where industrial activities, product, or merchandise come into contact with and may contaminate storm water must be treated before discharging it off site or into a storm drain. Roofs covering such areas are recommended. Cleaning of such areas by sweeping instead of washing is to be required unless such wash water can be directed to the sanitary sewer system. Storm drains receiving untreated runoff from such areas shall not be connected to the District's system. Loading docks, depressed areas, and areas servicing or fueling vehicles are specifically subject to these requirements. The Federal Clean Water Act and the State General Permits for Storm Water Discharges Associated with Construction and Industrial Activities (State General Permits) require developers of construction projects disturbing one or more acres, and discharges associated with industrial activity not otherwise exempt from National Pollutant Discharge Elimination System

	Notes
	 (NPDES) permitting, to implement controls to reduce pollutants, prohibit the discharge of waters other than storm water to the municipal storm drain system, and meet water quality standards. These requirements apply both to pollutants generated during construction, and to those which may be generated by operations at the development after construction. Pursuant to the District's Development Review Fee Policy, the subject project shall pay review fees for issuance of this Notice of Requirements (NOR) and any plan submittals requiring the District's reviews. The NOR fee shall be paid to the District by the Developer before the Notice of Requirement will be submitted to the County. The Grading Plan fee shall be paid upon first submittal. The proposed development shall pay drainage fees pursuant to the Drainage Fee Ordinance prior to issuance of a building permit at the rates in effect at the time of such issuance. The fee was estimated to be \$19,614.00 at the time of FMFCD review.
6.	The project shall comply with the Fresno County Airport Land Use Consistency Plan Section 3.2.4, or page 3-9, regarding hazardous uses.
7.	Plans, permits, and inspections will be required for all on-site construction improvements.
8.	 The Fresno County Department of Public Works and Planning, Development Engineering Section notes the following: Any work done within the City of Fresno right-of-way to construct a new driveway will require an encroachment permit from the City. The project site is located within the Fresno Metropolitan Flood Control District (FMFCD) Drainage Boundary RR. FMFCD should be consulted for their requirements, and any additional runoff generated by the development cannot be drained across property lines. An Engineered Grading and Drainage Plan may be required to show how additional storm water runoff generated by the proposed development will be handled without adversely impacting adjacent properties. This project is located in Flood Zone X "shaded, 0.2% chance of an annual flood event," per FEMA FIRM Panel 2105H. Finished floor grades should be a minimum of 12 inches above the crown of the road or top of curb, whichever is highest.
9.	 Fresno Irrigation District (FID) does not own, operate, or maintain any facilities located on the subject property. FID's Houghton No. 78 runs westerly along the north side of Nielsen Avenue, crosses Teilman Avenue approximately 1,700 feet northeast of the subject property, and crosses Nielsen Avenue approximately 1,300 feet northwest of the subject property. FID's Lower Dry Creek No. 77 runs southwesterly, crosses Nielsen Avenue approximately 2,300 feet northeast of the subject property, crosses Teilman Avenue approximately 1,500 feet southeast of the subject property, and crosses Whitesbridge Avenue approximately 1,300 feet south of the subject property.
10.	 Fresno Fire Department has the following requirements: All private streets and driveways that are provided for common access and are required for Fire Department access shall be constructed to a minimum unobstructed width of 20 feet. Access shall be maintained with a minimum clear drive width of at least 20 feet. Additional clear widths may be required and shall be approved by the Fire Marshal (or designee). (FFD Development Policy 403.002) Turns in private drives for fire apparatus access shall have minimum 44-foot centerline turn radius. Gates for fire access are required to have a minimum clear opening width of 20 feet.

	Notes
	 Emergency vehicle access shall be designated by painting the curb red (top and side) and stenciling "FIRE LANE NO PARKING" in 3-inch white letters on the most vertical curb, at least every 50 feet. If no curb is present, a minimum 6-inchwide red stripe shall be painted along the edge of the roadway with "FIRE LANE" in 3-inch white letters at least every 50 feet. (FFD Development Policy 403.005) Provide approved police/fire bypass lock ("Best" padlock model 21 B700 series or electric cylinder switch model 1W7B2) on drive access gate(s). All electrified gates shall be equipped with the Best electric cylinder lock 1W7B2. A Knox padlock may not be used in place of the Best padlock model 21 B700. These locks can be purchased only through Sierra Lock & Glass, 1560 N. Palm Avenue, Fresno, CA 93728. Provide sign(s) (17" x 22" minimum) at all public entrance drives to the property which state "Warning - Vehicles stopped, parked or left standing in fire lanes will be immediately removed at owner's expense - 22658(a) California Vehicle Code - Fresno Police Department 621-2300." The proposed on-site hydrant shall be equipped with an 8-inch main and a fire flow of 1500 GPM. Fire hydrants and access roads shall be installed, tested and approved, and shall be maintained serviceable prior to and during all phases of development. The 4½-inch outlet shall face the access lane.
11.	Any proposed uses within the Pacific Gas and Electric (PG&E) fee strip and/or easement may include a California Public Utility Commission (CPUC) Section 851 filing.
12.	 The Fresno County Department of Public Works and Planning, Site Plan Review Unit has the following comments: The operational statement indicates the facility will employ up to ten (10) employees; a minimum of five (5) parking stalls shall be required. Any proposed driveway should be a minimum of 24 feet and a maximum of 35 feet in width as approved by the Road Maintenance and Operations Division. If only the driveway is to be paved, the first 100 feet off of the edge of the ultimate right-of-way shall be concrete or asphalt. Any proposed gate that provides initial access to this site shall be set back from the edge of the road right-of-way a minimum of 20 feet or the length of the longest vehicle to enter the site, whichever is greater. A dust palliative should be required on all parking and circulation areas. Outdoor lighting should be hooded and directed away from adjoining streets and properties. All proposed signs require submittal to the Department of Public Works and Planning permits counter to verify compliance with the Zoning Ordinance. Site Plan Review (SPR) should be required to ensure the proposed development's Conditions of Approval for CUP No. 3629 are satisfied, in addition to Zoning standards, traffic circulation, parking, ADA requirements, public safety, and lighting.
13.	All survey monumentation – Property Corners, Section Corners, County benchmarks, Federal benchmarks and triangulation stations, etc. within the subject area shall be preserved in accordance with Section 8771 of the Professional Land Surveyors Act and Section 6730.2 of the Professional Engineers Act.
	Use of the sound amplification system shall comply with County of Fresno and City of Fresno noise ordinances.

MM: ksn

G:\4360Devs&PIn\ADMIN\BOARD\Board Items\2010-2019\2019\10-22-19\CUP 3629 Appeal\Attachment E CUP 3629 MMRP.docx

ATTACHMENT F

File original and one cop	w with		Space	Below For Cou	unty Clork	Only		
• ·			Space			Only.		
Fresno County								
2221 Kern Street Fresno, California 93721								
Fresho, Californ	1112 93121							
			CLK-204	6.00 E04-73 R0	0-00			
Agency File No:			L AGE		Cou	inty Clerk File No:		
IS 7561		PROPOS			E-			
Responsible Agency (Na	ame):	Address (St				City:		Zip Code:
Fresno County		220 Tulare St. Six		,		Fresno		93721
Agency Contact Person				Area Code:	Tele	ephone Number:	Exte	ension:
Marianne Mollring Senior Planner				559	600	0-4569	N//	4
Project Applicant/Sponso	or (Name):	County of Fresno	Proj	ect Title: Cl	JP 7561 R	Regional Environmental Compl	iance Ce	enter (Solid Waste
			Trai	nsfer Station)				
Project Description:	Allow a County	of Fresno operated R	egional E	nvironmental C	Complianc	e Center (Solid Waste Transfe	r Statior	n), with modular
	office, sanitary f	facilities, collection str	ucture, ar	nd hazardous r	materials s	storage containers on 2.67 acro	es of Co	ounty-owned property
	in the City of Fr	esno's IL (Light Indust	rial) Zone	District.				
Justification for Negative	e Declaration:							
Based upon the Init	tial Study pre	pared for Unclass	sified Co	onditional U	se Perm	nit Application No. 3629,	staff h	as concluded
						een determined that the		
to Agricultural and I Wildfire.	Forestry Res	ources, Biologica	Resou	rces, Minera	al Resou	urces, Population and Ho	busing	, Recreation, nor
wiidille.								
Potential impacts re	elated to Air (Quality, Energy, G	eology	and Soils, I	Hydrolog	gy and Water Quality, Gr	eenho	use Gas
						e, Public Services, Utilit		
						nt. Potential impacts rel ss than significant with c		
Mitigation Measures			Shave	determined	to be le	ss than significant with c	ompile	
generation								
						I by the decision-making		
Study is available for Street, Fresno, Cali		2220 Tulare Stree	t, Suite	A, street lev	vel, loca	ted on the southwest co	rner of	I ulare and "M"
	iorria.							
FINDING:								
	ect will not be	ve a significant in	npact or	the enviro	nment			
The proposed project will not have a significant impact on the environment.								
Newspaper and Date of	Publication:				Review Date Deadline:			
Fresno Business Journal – May 22, 2019					Board of Supervisors – October 22, 2019		019	
Date:	Type or Print	Signature:			Submitted by (Signature):			
	Chris Motta	a			Mar	ianne Mollring		
	Principal P	lanner			Sen	ior Planner		
	-							

State 15083, 15085

County Clerk File No.:_____

LOCAL AGENCY MITIGATED NEGATIVE DECLARATION

G:\4360Devs&PIn\ADMIN\BOARD\Board Items\2010-2019\2019\10-22-19\CUP 3629 Appeal\Attachment F CUP 3629 MND.docx