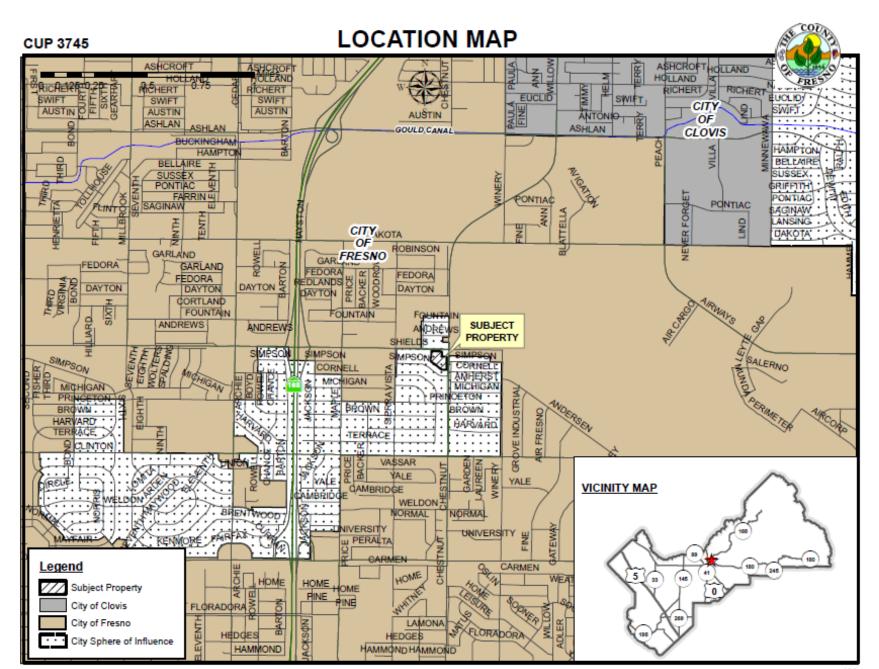
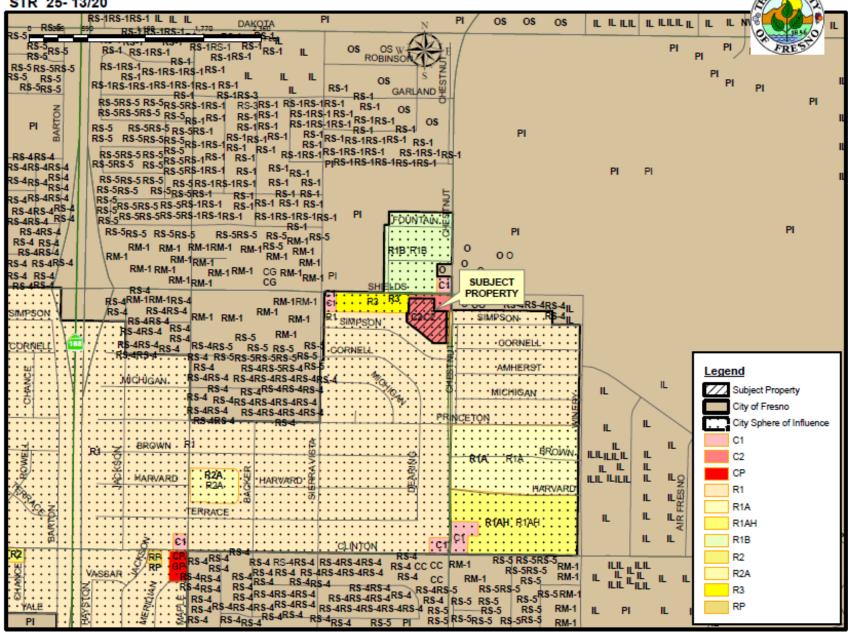


DEPARTMENT of PUBLIC WORKS and PLANNING DEVELOPMENT SERVICES DIVISION

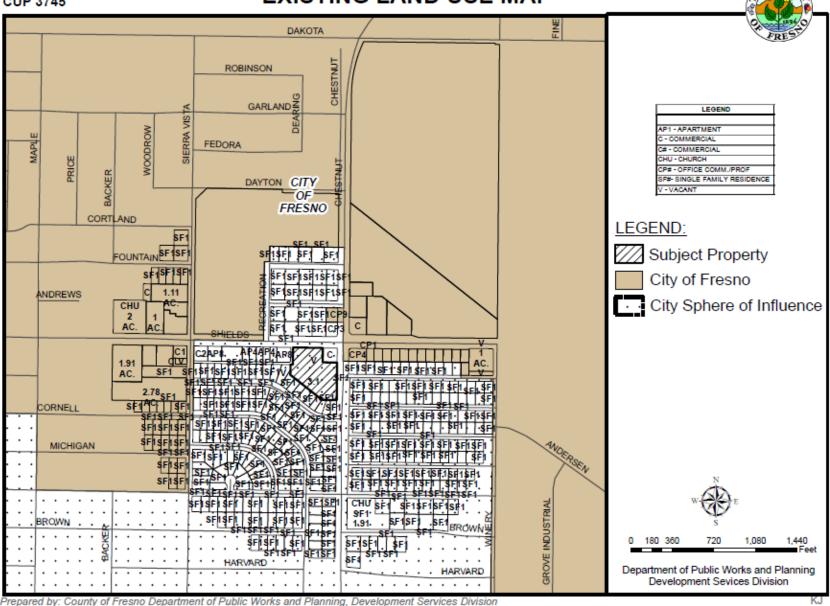


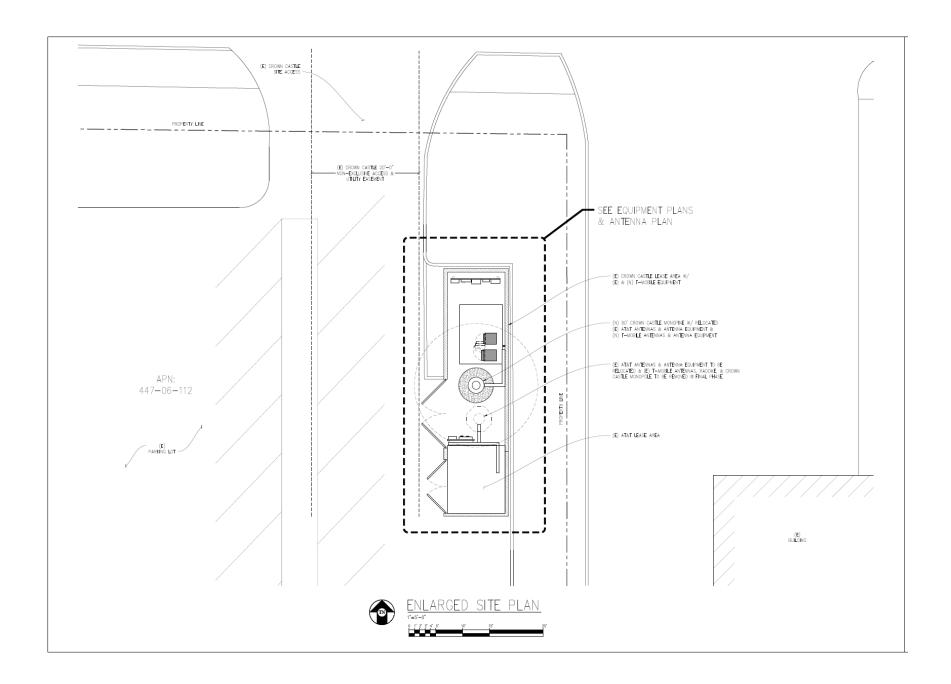


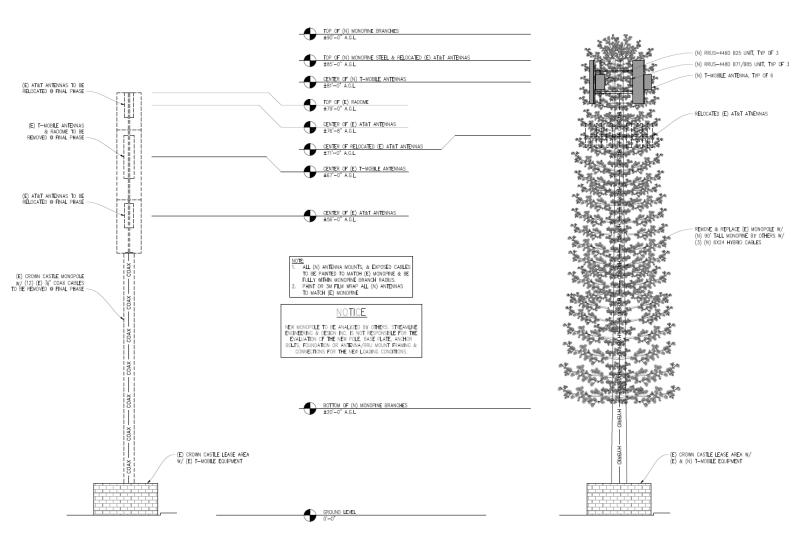
EXISTING ZONING MAP



EXISTING LAND USE MAP

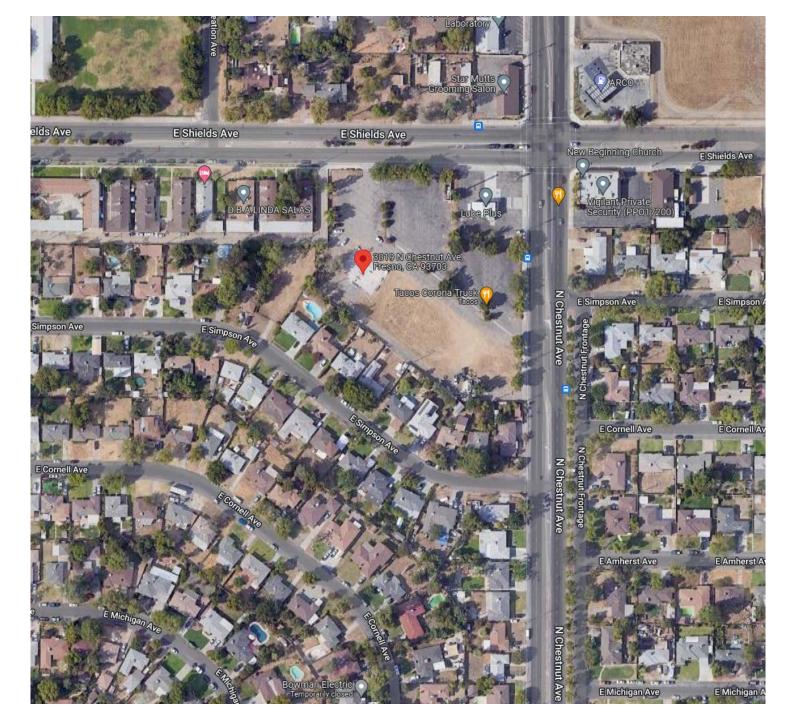






 $\frac{E}{\hat{y}_{s}}$ SOUTH ELEVATION

(N) SOUTH ELEVATION













Findings	Description	Findings Met
1	Size and shape of parcel is adequate.	YES
2	Streets and highways are adequate for use.	YES
3	No adverse effect on neighborhood.	YES
4	General Plan consistency.	YES
5	Conditions necessary for public health, safety, and general welfare.	YES

PLANNING COMMISSION MOTIONS:

Recommended Motion (Approval Action)

- Move to determine the required Findings can be made and move to approve Unclassified Conditional Use No. 3745, subject to the Conditions of Approval and Project Notes listed in Exhibit 1; and
- Direct the Secretary to prepare a Resolution documenting the Commission's action.

<u>Alternative Motion</u> (Denial Action)

- Move to determine that the required Findings cannot be made and move to deny Unclassified Conditional Use No. 3745; and
- Direct the Secretary to prepare a Resolution documenting the Commission's action.

Recommended Conditions of Approval and Project Notes:

See Exhibit 1