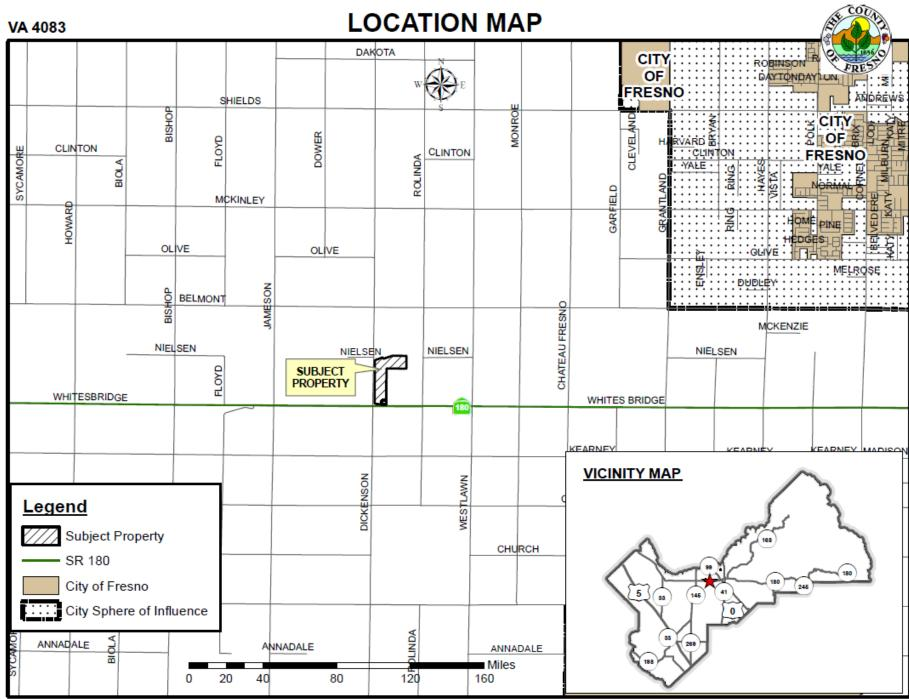


BACKGROUND INFORMATION:

Currently Zoned AE-20 (Exclusive Agricultural, 20-acre

minimum)

- Parcels less than 20-acres not allowed
- General Plan's intent to prevent parcellation with 20-acre minimum
- Parcel "A" (Homesite): Approximately 2 acres
- Parcel "B" (Remainder): Approximately 48.24 acres



Prepared by: County of Fresno Department of Public Works and Planning, Development Services Division

EXHIBIT 3

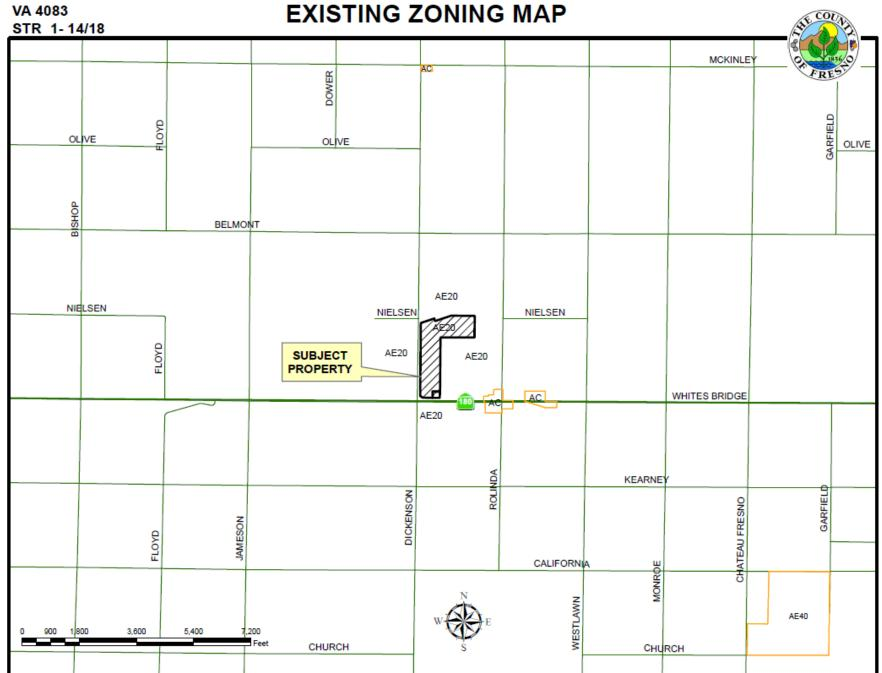


EXHIBIT 3

VA 4083

EXHIBIT 4

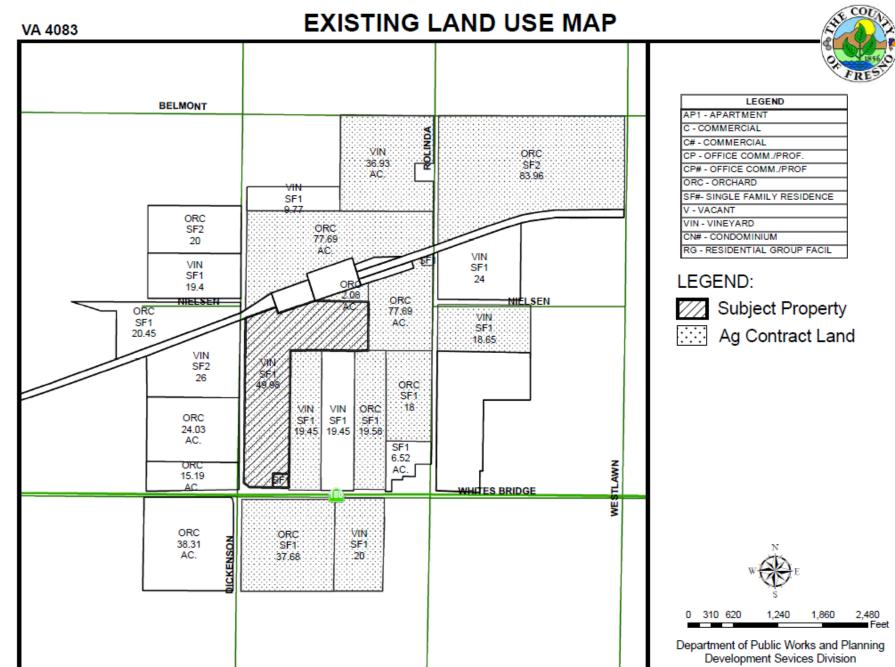


EXHIBIT 4

Map Prepared by: KJ, G:\4360Devs&Pln\GIS\Maps\Landuse\

Government code Section 65906 THIS WOULD BE A SPECIAL PRIVILEDGE

Inconsistent with Government code section 65906

"...shall constitute a grant of special privileges inconsistent with the limitations upon other properties in the vicinity and zone in which such property is situated."

Findings	Description	Findings Met
1	Exceptional or extraordinary circumstances or conditions	NO
2	Necessary for the preservation and enjoyment of a substantial property right of the applicant	NO
3	No adverse effect on surrounding neighborhood	YES
4	Not contrary to the objectives of the General Plan	NO

PLANNING COMMISSION MOTIONS:

Recommended Motion (Denial Action)

- Move to determine that the required Findings cannot be made and move to deny Variance Application No. 4083; and
- Direct the Secretary to prepare a Resolution documenting the Commission's action.

Alternative Motion (Approval Action)

- Move to determine the required Findings can be made and move to approve Variance Application No. 4083, subject to the Conditions of Approval and Project Notes listed in Exhibit 1; and
- Direct the Secretary to prepare a Resolution documenting the Commission's action.

Recommended Conditions of Approval and Project Notes:

• See Exhibit 1